# **Collect and Evaluate Baseline Information**

#### **1. Completed Studies**

GIS Database of Historic Data/Studies Assessment of Hydrologic Software Supplement Existing Biological Data Analysis of Existing Biological Data Geomorphic Assessment Mussel Survey

### 2. Ongoing Studies

River/Floodplain Interactions Historic FEMA/HEC-RAS X-S Supplement Existing Biological Data

http://www.twdb.state.tx.us/instreamflows

## GIS Database of Historical Data

SARA-TX October 2005

Biology

Hydrology

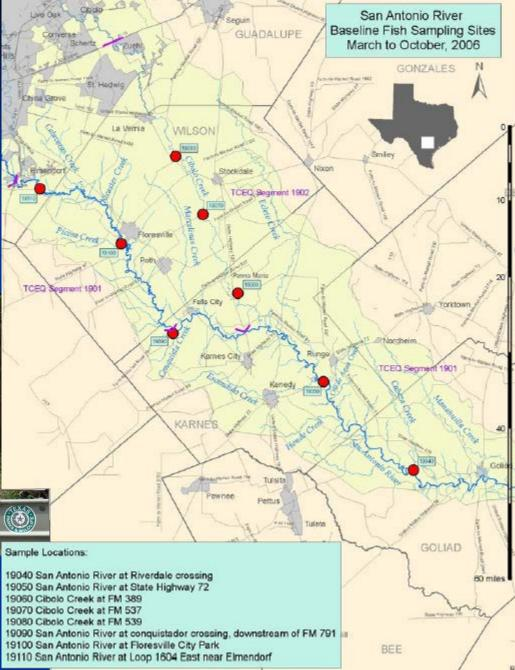
**Water Quality** 

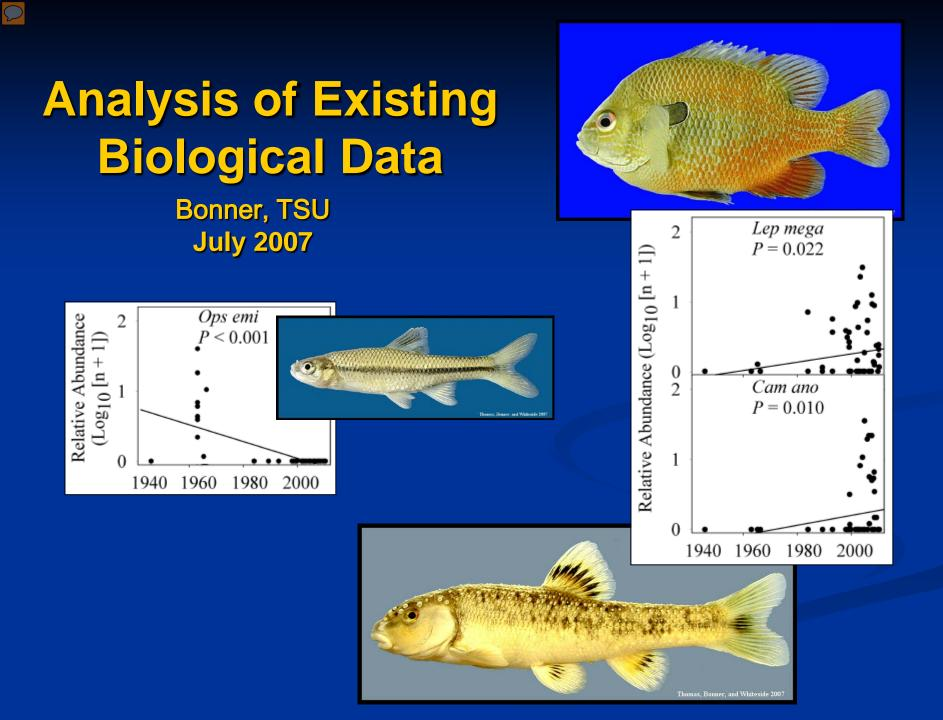
**Physical Habitat** 

# SARA & TPWD

December 2006







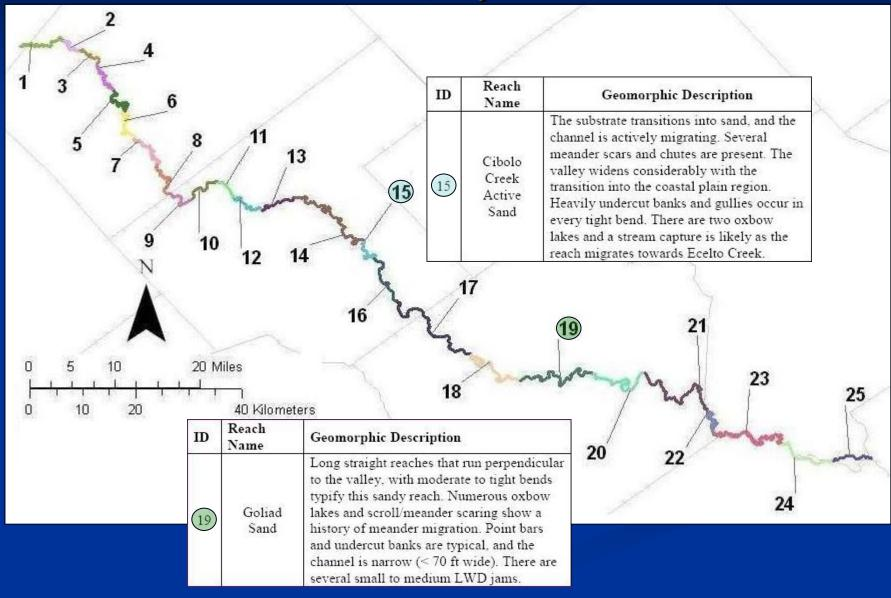


#### **Mussel Survey** Karatayev & Burlakova, SFASU 2007

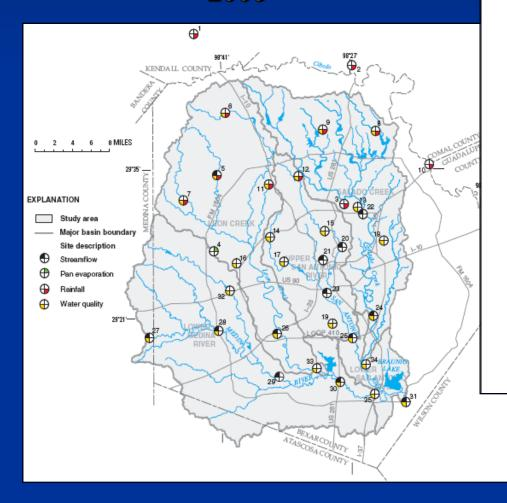


## **Geomorphic Classification**

#### Curran, May 2008



## Hydrology & Water Quality Modeling USGS 2003





In cooperation with the San Antonio Water System

#### Simulation of Streamflow and Estimation of Streamflow Constituent Loads in the San Antonio River Watershed, Bexar County, Texas, 1997–2001

Water-Resources Investigations Report 03-4030



U.S. Department of the Interior U.S. Geological Survey