
# GAM RUN 15-007: WINTERGARDEN GROUNDWATER CONSERVATION DISTRICT MANAGEMENT PLAN

by Richard C. Bagans and Shirley Wade, Ph.D., P.G.
Texas Water Development Board
Groundwater Resources Division
Groundwater Availability Modeling Section
(512) 936-0883
July 29, 2015



Cynthia K. Ridgeway is the Manager of the Groundwater Availability Modeling Section and is responsible for oversight of work performed by Richard C. Bagans under her direct supervision. The seal appearing on this document was authorized by Cynthia K. Ridgeway, P.G. 471 on July 29, 2015.



# GAM Run 15-007: WINTERGARDEN GROUNDWATER CONSERVATION DISTRICT MANAGEMENT PLAN

by Richard C. Bagans and Shirley Wade, Ph.D., P.G.
Texas Water Development Board
Groundwater Resources Division
Groundwater Availability Modeling Section
(512) 936-0883
July 29, 2015

## **EXECUTIVE SUMMARY:**

Texas State Water Code, Section 36.1071, Subsection (h) (Texas Water Code, 2011), states that, in developing its groundwater management plan, a groundwater conservation district shall use groundwater availability modeling information provided by the executive administrator of the Texas Water Development Board (TWDB) in conjunction with any available site-specific information provided by the district for review and comment to the executive administrator. Information derived from groundwater availability models that shall be included in the groundwater management plan includes:

- the annual amount of recharge from precipitation to the groundwater resources within the district, if any;
- for each aquifer within the district, the annual volume of water that discharges from the aquifer to springs and any surface water bodies, including lakes, streams, and rivers; and
- the annual volume of flow into and out of the district within each aquifer and between aquifers in the district.

This report—Part 2 of a two-part package of information from the TWDB to the Wintergarden Groundwater Conservation District—fulfills the requirements noted above. Part 1 of the two-part package is the Estimated Historical Water Use/State Water Plan data report. The District will receive this data report from the TWDB Groundwater Technical Assistance Section. Questions about the data report can be directed to Mr. Stephen Allen, <a href="mailto:stephen.allen@twdb.texas.gov">stephen.allen@twdb.texas.gov</a>, (512) 463-7317.

The groundwater management plan for the Wintergarden Groundwater Conservation District should be adopted by the district on or before November 9, 2016 and submitted to the executive administrator of the TWDB on or before December 9,

GAM Run 15-007: Wintergarden Groundwater Conservation District Management Plan July 29, 2015 Page 4 of 16

2016. The current management plan for the Wintergarden Groundwater Conservation District expires on February 7, 2017.

This report discusses the methods, assumptions, and results from model runs using the groundwater availability models for the southern portion of the Carrizo-Wilcox, Queen City and Sparta aquifers (Kelley and others, 2004), and the Yegua-Jackson Aquifer (Deeds and others, 2010). This model run replaces the results of GAM Run 10-024 (Hassan, 2010). GAM Run 15-007 meets current standards set after the release of GAM Run 10-024.

Tables 1 through 4 summarize the groundwater availability model data required by statute, and Figures 1 through 4 show the area of the models from which the values in the tables were extracted. If after review of the figures, the Wintergarden Groundwater Conservation District determines that the district boundaries used in the assessment do not reflect current conditions, please notify the TWDB at your earliest convenience.

# **METHODS:**

In accordance with the provisions of the Texas State Water Code, Section 36.1071, Subsection (h), the groundwater availability models for the southern portion of the Carrizo-Wilcox, Queen City and Sparta aquifers (Kelley and others, 2004), and the Yegua-Jackson Aquifer (Deeds and others, 2010) were run for this analysis. Wintergarden Groundwater Conservation District water budgets were extracted for the historical model period used for calibration of the models using ZONEBUDGET Version 3.01 (Harbaugh, 2009). The average annual water budget values for recharge, surface water outflow, inflow to the district, outflow from the district, net interaquifer flow (upper), and net inter-aquifer flow (lower) for the portion of the aquifers located within the district are summarized in this report.

#### PARAMETERS AND ASSUMPTIONS:

# Carrizo-Wilcox, Queen-City, and Sparta aquifers

- Version 2.01 of the groundwater availability model for the southern part of the Carrizo-Wilcox, Queen City, and Sparta aquifers was used for this analysis. See Deeds and others (2003) and Kelley and others (2004) for assumptions and limitations of the groundwater availability model for the southern part of the Carrizo-Wilcox, Queen City, and Sparta aquifers.
- This groundwater availability model includes eight layers which generally represent the Sparta Aquifer (Layer 1), the Weches Confining Unit (Layer2), the Queen City Aquifer (Layer 3), the Reklaw Confining Unit (Layer 4), the Carrizo Aquifer (Layer 5), the Upper Wilcox Aquifer and top of the Middle Wilcox Aquifer where the Upper Wilcox is missing (Layer 6), the Middle Wilcox Aquifer (Layer 7), and the Lower Wilcox Aquifer (Layer 8). Individual water budgets for the District were determined for the Sparta Aquifer (Layer 1), the Queen City Aquifer (Layer 3), and the Carrizo-Wilcox Aquifer (Layer 5 to Layer 8 collectively).
- Groundwater in the Carrizo-Wilcox, Queen City, and Sparta aquifers ranges from fresh to brackish in composition (Kelley and others, 2004). Groundwater with total dissolved solids of less than 1,000 milligrams per liter are considered fresh and total dissolved solids of 1,000 to 10,000 milligrams per liter are considered brackish.
- The model was run with MODFLOW-96 (Harbaugh and McDonald, 1996).

### Yegua-Jackson Aquifer

- Version 1.01 of the groundwater availability model for the Yegua-Jackson Aquifer was used for this analysis. See Deeds and others (2010) for assumptions and limitations of the groundwater availability model.
- This groundwater availability model includes five layers which represent the outcrop section for the Yegua-Jackson Aquifer and younger overlying units (Layer 1), the upper portion of the Jackson Group (Layer 2), the lower portion of the Jackson Group (Layer 3), the upper portion of the Yegua Group (Layer 4), and the lower portion of the Yegua Group (Layer 5).
- An overall water budget for the district was determined for the Yegua-Jackson Aquifer (Layer 1 to Layer 5 collectively for the portions that represent the Yegua-Jackson Aquifer).
- The model was run with MODFLOW-2000 (Harbaugh and others, 2000).

GAM Run 15-007: Wintergarden Groundwater Conservation District Management Plan July 29, 2015

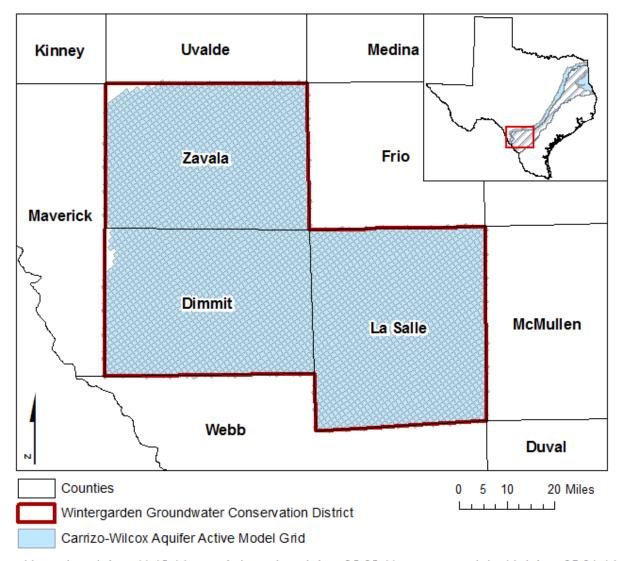
Page 6 of 16

### **RESULTS:**

A groundwater budget summarizes the amount of water entering and leaving the aquifer according to the groundwater availability model. Selected groundwater budget components listed below were extracted from the model results for the aquifers located within the district and averaged over the duration of the calibration and verification portion of the model run in the district, as shown in Tables 1 through 4.

- Precipitation recharge—The areally distributed recharge sourced from precipitation falling on the outcrop areas of the aquifers (where the aquifer is exposed at land surface) within the district.
- Surface water outflow—The total water discharging from the aquifer (outflow) to surface water features such as streams, reservoirs, and springs.
- Flow into and out of district—The lateral flow within the aquifer between the district and adjacent counties.
- Flow between aquifers—The net vertical flow between the aquifer and adjacent aquifers or confining units. This flow is controlled by the relative water levels in each aquifer or confining unit and aquifer properties of each aquifer or confining unit that define the amount of leakage that occurs.

The information needed for the District's management plan is summarized in Tables 1 through 4. It is important to note that sub-regional water budgets are not exact. This is due to the size of the model cells and the approach used to extract data from the model. To avoid double accounting, a model cell that straddles a political boundary, such as a district or county boundary, is assigned to one side of the boundary based on the location of the centroid of the model cell. For example, if a cell contains two counties, the cell is assigned to the county where the centroid of the cell is located.



gcd boundary date = 11.12.14, county boundary date = 02.02.11, qcsp\_s model grid date = 05.01.14

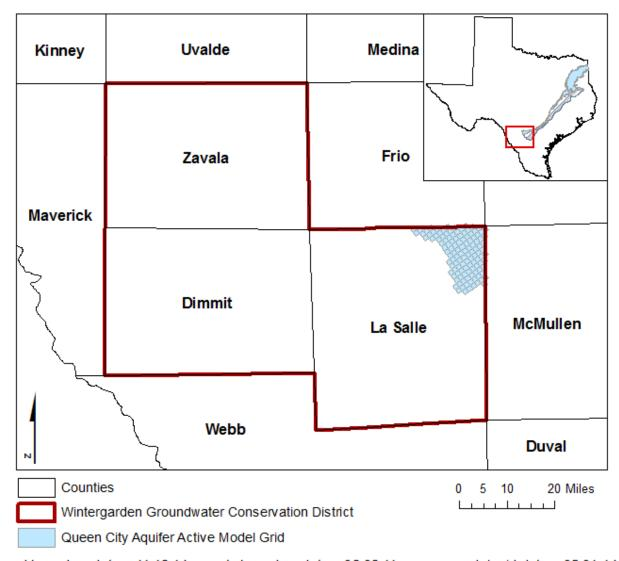
FIGURE 1: AREA OF THE GROUNDWATER AVAILABILITY MODEL FOR THE SOUTHERN PORTION OF THE CARRIZO-WILCOX, QUEEN CITY, AND SPARTA AQUIFERS FROM WHICH THE INFORMATION IN TABLE 1 WAS EXTRACTED (THE CARRIZO-WILCOX AQUIFER EXTENT WITHIN THE DISTRICT BOUNDARY).

GAM Run 15-007: Wintergarden Groundwater Conservation District Management Plan July 29, 2015 Page 8 of 16

TABLE 1: SUMMARIZED INFORMATION FOR THE CARRIZO-WILCOX AQUIFER THAT IS NEEDED FOR THE WINTERGARDEN GROUNDWATER CONSERVATION DISTRICT'S GROUNDWATER MANAGEMENT PLAN. ALL VALUES ARE REPORTED IN ACRE-FEET PER YEAR AND ROUNDED TO THE NEAREST 1 ACRE-FOOT.

Management Plan requirement	Aquifer or confining unit	Results
Estimated annual amount of recharge from precipitation to the district	Carrizo-Wilcox Aquifer	14,851
Estimated annual volume of water that discharges from the aquifer to springs and any surface water body including lakes, streams, and rivers	Carrizo-Wilcox Aquifer	329
Estimated annual volume of flow into the district within each aquifer in the district	Carrizo-Wilcox Aquifer	25,412
Estimated annual volume of flow out of the district within each aquifer in the district	Carrizo-Wilcox Aquifer	22,689
Estimated net annual volume of flow between each aquifer in the district*	From the Reklaw Confining Unit into the Carrizo-Wilcox Aquifer	28,251

<sup>\*</sup>The groundwater availability model for southern portion of the Carrizo-Wilcox, Queen City, and Sparta aquifers assumes no-flow conditions at the base of the Carrizo-Wilcox Aquifer unit.



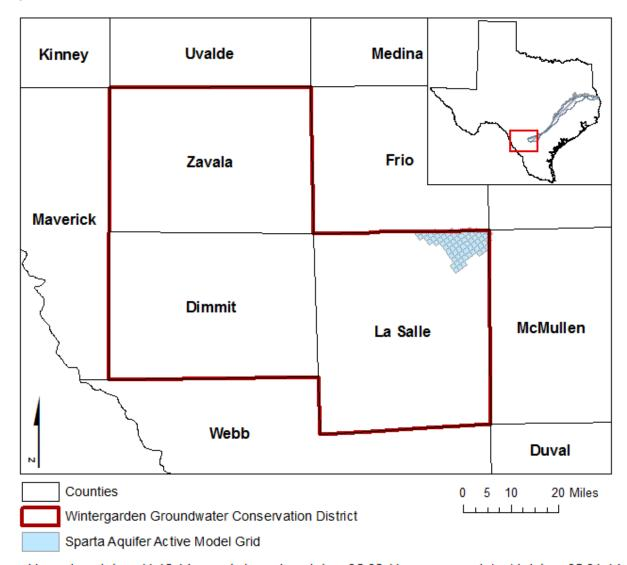
gcd boundary date = 11.12.14, county boundary date = 02.02.11, qcsp\_s model grid date = 05.01.14

FIGURE 2: AREA OF THE GROUNDWATER AVAILABILITY MODEL FOR THE SOUTHERN PORTION OF THE CARRIZO-WILCOX, QUEEN CITY, AND SPARTA AQUIFERS FROM WHICH THE INFORMATION IN TABLE 2 WAS EXTRACTED (THE QUEEN CITY AQUIFER EXTENT WITHIN THE DISTRICT BOUNDARY).

GAM Run 15-007: Wintergarden Groundwater Conservation District Management Plan July 29, 2015 Page 10 of 16

TABLE 2: SUMMARIZED INFORMATION FOR THE QUEEN CITY AQUIFER THAT IS NEEDED FOR THE WINTERGARDEN GROUNDWATER CONSERVATION DISTRICT'S GROUNDWATER MANAGEMENT PLAN. ALL VALUES ARE REPORTED IN ACRE-FEET PER YEAR AND ROUNDED TO THE NEAREST 1 ACRE-FOOT.

Management Plan requirement	Aquifer or confining unit	Results
Estimated annual amount of recharge from precipitation to the district	Queen City Aquifer	0
Estimated annual volume of water that discharges from the aquifer to springs and any surface water body including lakes, streams, and rivers	Queen City Aquifer	0
Estimated annual volume of flow into the district within each aquifer in the district	Queen City Aquifer	720
Estimated annual volume of flow out of the district within each aquifer in the district	Queen City Aquifer	200
Estimated net annual volume of flow between each aquifer in the district	From Queen City Aquifer into the Weches Confining Unit	388
	From Queen City Aquifer into the Reklaw Confining Unit	453
	From the brackish portion of the Queen City Aquifer into the Queen City Aquifer	159



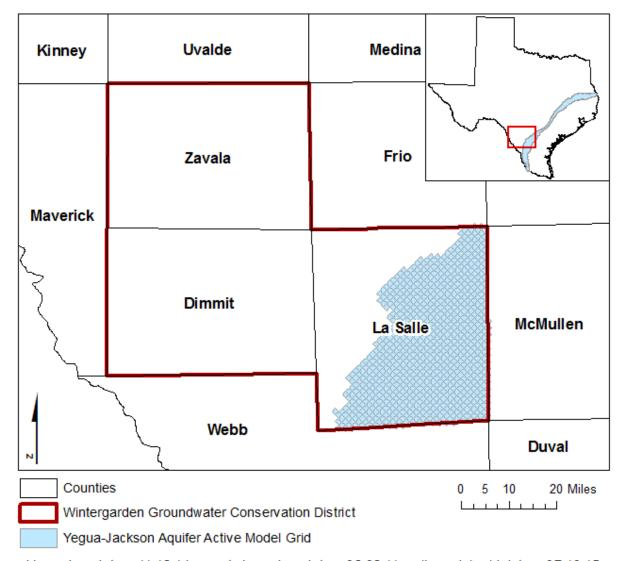
gcd boundary date = 11.12.14, county boundary date = 02.02.11, qcsp\_s model grid date = 05.01.14

FIGURE 3: AREA OF THE GROUNDWATER AVAILABILITY MODEL FOR THE SOUTHERN PORTION OF THE CARRIZO-WILCOX, QUEEN CITY, AND SPARTA AQUIFERS FROM WHICH THE INFORMATION IN TABLE 3 WAS EXTRACTED (THE SPARTA AQUIFER EXTENT WITHIN THE DISTRICT BOUNDARY).

GAM Run 15-007: Wintergarden Groundwater Conservation District Management Plan July 29, 2015 Page 12 of 16

TABLE 3: SUMMARIZED INFORMATION FOR THE SPARTA AQUIFER THAT IS NEEDED FOR THE WINTERGARDEN GROUNDWATER CONSERVATION DISTRICT'S GROUNDWATER MANAGEMENT PLAN. ALL VALUES ARE REPORTED IN ACRE-FEET PER YEAR AND ROUNDED TO THE NEAREST 1 ACRE-FOOT.

Management Plan requirement	Aquifer or confining unit	Results
Estimated annual amount of recharge from precipitation to the district	Sparta Aquifer	0
Estimated annual volume of water that discharges from the aquifer to springs and any surface water body including lakes, streams, and rivers	Sparta Aquifer	0
Estimated annual volume of flow into the district within each aquifer in the district	Sparta Aquifer	599
Estimated annual volume of flow out of the district within each aquifer in the district	Sparta Aquifer	56
Estimated net annual volume of flow between each aquifer in the district	Into the Sparta Aquifer from the overlying younger units	91
	Into the Sparta Aquifer from the underlying Weches Confining Unit	19
	From the Sparta Aquifer into the brackish portion of the same geologic unit	379



gcd boundary date = 11.12.14, county boundary date = 02.02.11, ygjk model grid date = 07.10.15

FIGURE 4: AREA OF THE GROUNDWATER AVAILABILITY MODEL FOR THE YEGUA-JACKSON AQUIFER FROM WHICH THE INFORMATION IN TABLE 4 WAS EXTRACTED (THE YEGUA-JACKSON AQUIFER EXTENT WITHIN THE DISTRICT BOUNDARY).

GAM Run 15-007: Wintergarden Groundwater Conservation District Management Plan July 29, 2015 Page 14 of 16

TABLE 4: SUMMARIZED INFORMATION FOR THE YEGUA-JACKSON AQUIFER THAT IS NEEDED FOR THE WINTERGARDEN GROUNDWATER CONSERVATION DISTRICT'S GROUNDWATER MANAGEMENT PLAN. ALL VALUES ARE REPORTED IN ACRE-FEET PER YEAR AND ROUNDED TO THE NEAREST 1 ACRE-FOOT.

Management Plan requirement	Aquifer or confining unit	Results
Estimated annual amount of recharge from precipitation to the district	Yegua-Jackson Aquifer	7,652
Estimated annual volume of water that discharges from the aquifer to springs and any surface water body including lakes, streams, and rivers	Yegua-Jackson Aquifer	8,190
Estimated annual volume of flow into the district within each aquifer in the district	Yegua-Jackson Aquifer	2,717
Estimated annual volume of flow out of the district within each aquifer in the district	Yegua-Jackson Aquifer	2,704
Estimated net annual volume of flow between each aquifer in the district	Not applicable*	Not applicable*

<sup>\*</sup>The groundwater availability model for the Yegua-Jackson Aquifer assumes no-flow conditions at the base of the aquifer unit.

GAM Run 15-007: Wintergarden Groundwater Conservation District Management Plan July 29, 2015

Page 15 of 16

### LIMITATIONS:

The groundwater model(s) used in completing this analysis is the best available scientific tool that can be used to meet the stated objective(s). To the extent that this analysis will be used for planning purposes and/or regulatory purposes related to pumping in the past and into the future, it is important to recognize the assumptions and limitations associated with the use of the results. In reviewing the use of models in environmental regulatory decision making, the National Research Council (2007) noted:

"Models will always be constrained by computational limitations, assumptions, and knowledge gaps. They can best be viewed as tools to help inform decisions rather than as machines to generate truth or make decisions. Scientific advances will never make it possible to build a perfect model that accounts for every aspect of reality or to prove that a given model is correct in all respects for a particular regulatory application. These characteristics make evaluation of a regulatory model more complex than solely a comparison of measurement data with model results."

A key aspect of using the groundwater model to evaluate historic groundwater flow conditions includes the assumptions about the location in the aquifer where historic pumping was placed. Understanding the amount and location of historic pumping is as important as evaluating the volume of groundwater flow into and out of the district, between aquifers within the district (as applicable), interactions with surface water (as applicable), recharge to the aquifer system (as applicable), and other metrics that describe the impacts of that pumping. In addition, assumptions regarding precipitation, recharge, and interaction with streams are specific to particular historic time periods.

Because the application of the groundwater models was designed to address regional scale questions, the results are most effective on a regional scale. The TWDB makes no warranties or representations related to the actual conditions of any aquifer at a particular location or at a particular time.

It is important for groundwater conservation districts to monitor groundwater pumping and overall conditions of the aquifer. Because of the limitations of the groundwater model and the assumptions in this analysis, it is important that the groundwater conservation districts work with the TWDB to refine this analysis in the future given the reality of how the aquifer responds to the actual amount and location of pumping now and in the future. Historic precipitation patterns also need to be placed in context as future climatic conditions, such as dry and wet year precipitation patterns, may differ and affect groundwater flow conditions.

# **REFERENCES:**

- Deeds, N., Kelley, V., Fryar, D., Jones, T., Whallon, A.J., and Dean, K.E., 2003, Groundwater Availability Model for the Southern Carrizo-Wilcox Aquifer: Contract report to the Texas Water Development Board, 452 p., <a href="http://www.twdb.texas.gov/groundwater/models/gam/czwx\_s/CZWX\_S\_Full\_Report.pdf">http://www.twdb.texas.gov/groundwater/models/gam/czwx\_s/CZWX\_S\_Full\_Report.pdf</a>.
- Deeds, N.E., Yan, T., Singh, A., Jones, T.L., Kelley, V.A., Knox, P.R., Young, S.C., 2010, Groundwater availability model for the Yegua-Jackson Aquifer: Final report prepared for the Texas Water Development Board by INTERA, Inc., 582 p., <a href="http://www.twdb.texas.gov/groundwater/models/gam/ygjk/ygjk.asp">http://www.twdb.texas.gov/groundwater/models/gam/ygjk/ygjk.asp</a>.
- Hassan, M. M., 2010, GAM Run 10-024: Texas Water Development Board, GAM Run 10-024 Report, 9 p., <a href="http://www.twdb.texas.gov/groundwater/docs/GAMruns/GR10-24.pdf">http://www.twdb.texas.gov/groundwater/docs/GAMruns/GR10-24.pdf</a>.
- Harbaugh, A. W., 2009, Zonebudget Version 3.01, A computer program for computing subregional water budgets formational research MODFLOW ground-water flow models, U.S. Geological Survey Groundwater Software.
- Harbaugh, A. W., and McDonald, M. G., 1996, User's documentation for MODFLOW-96, an update to the U.S. Geological Survey modular finite-difference groundwaterwater flow model: U.S. Geological Survey Open-File Report 96-485, 56 p.
- Harbaugh, A.W., Banta, E.R., Hill, M.C., and McDonald, M.G., 2000, MODFLOW-2000, The U.S. Geological Survey modular ground-water model-User guide to modularization concepts and the ground-water flow process: U.S. Geological Survey, Open-File Report 00-92.
- Kelley, V.A., Deeds, N.E., Fryar, D.G., and Nicot, J.P., 2004, Groundwater availability models for the Queen City and Sparta aquifers: Contract report to the Texas Water Development Board, 867 p., <a href="http://www.twdb.texas.gov/groundwater/models/gam/qcsp/qcsp.asp">http://www.twdb.texas.gov/groundwater/models/gam/qcsp/qcsp.asp</a>.
- National Research Council, 2007, Models in Environmental Regulatory Decision Making Committee on Models in the Regulatory Decision Process, National Academies Press, Washington D.C., 287 p., <a href="http://www.nap.edu/catalog.php?record\_id=11972">http://www.nap.edu/catalog.php?record\_id=11972</a>.
- Texas Water Code, 2011, <a href="http://www.statutes.legis.state.tx.us/docs/WA/pdf/WA.36.pdf">http://www.statutes.legis.state.tx.us/docs/WA/pdf/WA.36.pdf</a>