Title North Colony Blvd. at Powers Street

REGIONAL FLOOD PLANNING GROUP

ID# 031000260

Sponsor (name of entity, not person) 03003352

RFPG recommend? Yes Reason for Recommendation

Action aligns with goals and meets TWDB guidance

#### **Study Details**

Study type Project Planning

Study description Streams SC-1A Drainage Study and storm drain upgrades to deal with flooding

New Hydrologic or Hydraulic model? Yes Emergency Need? No Existing/Anticipated models in near term? Yes

County Denton Watershed HUC# (if known) 120301030906,120301031003

Drainage area (Square miles, est.) 3 Goal(s) 03000005, 03000006, 03000007, 03000008, 03000009, 03000010

## 100-Year Flood Risk Summary

Population at risk 26 # of structures 7 Critical facilities 1

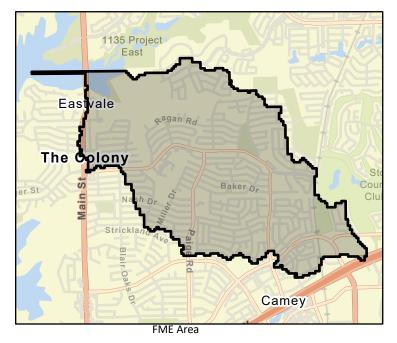
Flood risk type: Riverine? Yes Coastal? No Local? No Playa? No Other? No

Farm/Ranch land impacted (acres) 10 Roadway(s) impacted (length) 0

Number of low water crossings 0 Historical road closures -

## **Estimated Cost and Funding Availability**

Total Cost \$100,000 Amount of Available Funding 10,000 Federal funding availability Yes





Title Office Creek Drainage Study



ID# 031000261

Sponsor (name of entity, not person) 03003352

RFPG recommend? Yes Reason for Recommendation

Action aligns with goals and meets TWDB guidance

#### **Study Details**

Study type Project Planning

Study description Update Drainage Study and Improvements at Five Star Park

New Hydrologic or Hydraulic model? Yes Emergency Need? No Existing/Anticipated models in near term? Yes

County Denton Watershed HUC# (if known) 120301030906,120301031003,120301031001

Drainage area (Square miles, est.) 2 Goal(s) 03000005, 03000006, 03000007, 03000008, 03000009, 03000010

## 100-Year Flood Risk Summary

Population at risk 4 # of structures 1 Critical facilities 0

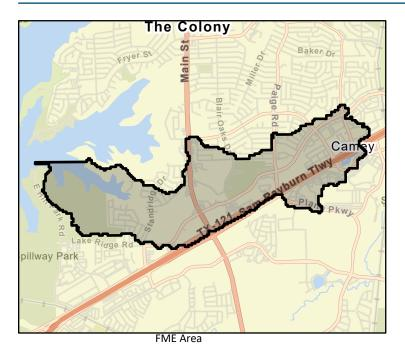
Flood risk type: Riverine? Yes Coastal? No Local? No Playa? No Other? No

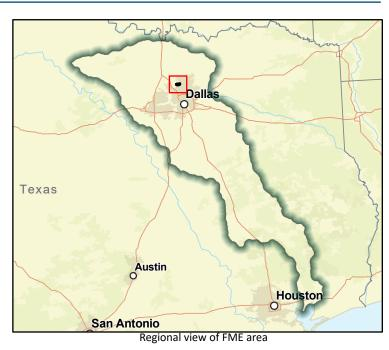
Farm/Ranch land impacted (acres) 23 Roadway(s) impacted (length) 0

Number of low water crossings 0 Historical road closures -

## **Estimated Cost and Funding Availability**

Total Cost \$100,000 Amount of Available Funding 10,000 Federal funding availability Yes





Title Bill Allen Park Erosion Study



ID# 031000262

Sponsor (name of entity, not person) 03003352

RFPG recommend? Yes Reason for Recommendation

Action aligns with goals and meets TWDB guidance

#### **Study Details**

Study type Project Planning

Study description Evaluate erosion control measures at Blair Oaks Drive to Good Shepherd Lutheran Church.

New Hydrologic or Hydraulic model? Yes Emergency Need? No Existing/Anticipated models in near term? Yes

County Denton Watershed HUC# (if known) 120301030906,120301031003,120301031001

Drainage area (Square miles, est.) 5 Goal(s) 03000031, 03000032

## 100-Year Flood Risk Summary

Population at risk 12 # of structures 3 Critical facilities 1

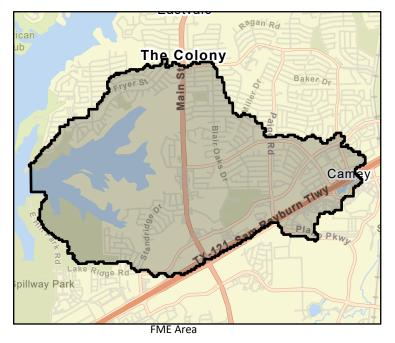
Flood risk type: Riverine? Yes Coastal? No Local? No Playa? No Other? No

Farm/Ranch land impacted (acres) 167 Roadway(s) impacted (length) 1

Number of low water crossings 0 Historical road closures

## **Estimated Cost and Funding Availability**

Total Cost \$100,000 Amount of Available Funding 10,000 Federal funding availability Yes





Title Johnson County Low Water Crossings - East Side

REGIONAL FLOOD PLANNING GROUP

ID# 031000263

Sponsor (name of entity, not person) 00000104

RFPG recommend? Yes Reason for Recommendation

Action aligns with goals and meets TWDB guidance

#### **Study Details**

Study type Project Planning

Study description Hydraulic evaluation to determine how to reduce flooding risk at multiple low water crossings.

New Hydrologic or Hydraulic model? Yes Emergency Need? No Existing/Anticipated models in near term? Yes

County Johnson Watershed HUC# (if known) 120301020704,120301020505,120301020701

Drainage area (Square miles, est.) 731 Goal(s) 03000003, 03000004, 03000009, 03000010

## 100-Year Flood Risk Summary

Population at risk 4,897 # of structures 1,851 Critical facilities 12

Flood risk type: Riverine? Yes Coastal? No Local? No Playa? No Other? No

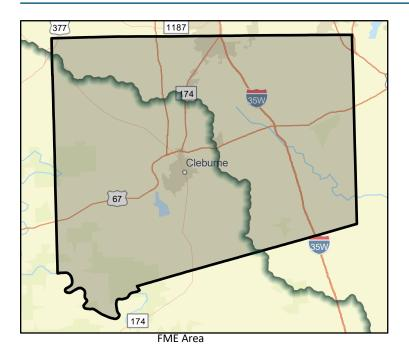
Farm/Ranch land impacted (acres) 18,203 Roadway(s) impacted (length) 62

Number of low water crossings 372 Historical road closures -

## **Estimated Cost and Funding Availability**

Total Cost \$250,000 Amount of Available Funding 0 Federal funding availability No

Funding source <Null>





Title Johnson County Low Water Crossings - West Side



ID# 031000264

Sponsor (name of entity, not person) 00000104

RFPG recommend? Yes Reason for Recommendation

Action aligns with goals and meets TWDB guidance

#### **Study Details**

Study type Project Planning

Study description Hydraulic evaluation to determine how to reduce flooding risk at multiple low water crossings.

New Hydrologic or Hydraulic model? Yes Emergency Need? No Existing/Anticipated models in near term? Yes

County Johnson Watershed HUC# (if known) 120301020704,120301020505,120301020701

Drainage area (Square miles, est.) 731 Goal(s) 03000003, 03000004, 03000009, 03000010

## 100-Year Flood Risk Summary

Population at risk 4,897 # of structures 1,851 Critical facilities 12

Flood risk type: Riverine? Yes Coastal? No Local? No Playa? No Other? No

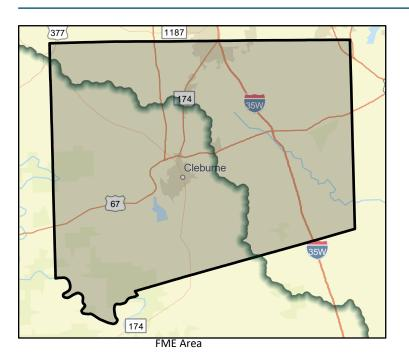
Farm/Ranch land impacted (acres) 18,203 Roadway(s) impacted (length) 62

Number of low water crossings 372 Historical road closures -

## **Estimated Cost and Funding Availability**

Total Cost \$250,000 Amount of Available Funding 0 Federal funding availability No

Funding source <Null>





Title Tributary SB-1: Circle Lane Culvert Improvements



ID# 031000265

Sponsor (name of entity, not person) 03003582

RFPG recommend? Yes Reason for Recommendation

Action aligns with goals and meets TWDB guidance

#### **Study Details**

Study type Project Planning

Study description Evaluate and define necessary culvert improvements: Circle Lane, Shirley Way, Briar Drive, Schumac Lane, and Donna Lane

New Hydrologic or Hydraulic model? Yes Emergency Need? No Existing/Anticipated models in near term? Yes

County Tarrant Watershed HUC# (if known) 120301020704,120301020505,120301020701

Drainage area (Square miles, est.) 5 Goal(s) 03000003, 03000004, 03000009, 03000010, 030000031

#### 100-Year Flood Risk Summary

Population at risk 1,152 # of structures 148 Critical facilities 0

Flood risk type: Riverine? Yes Coastal? No Local? No Playa? No Other? No

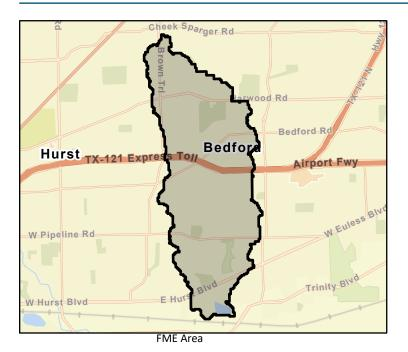
Farm/Ranch land impacted (acres) 3 Roadway(s) impacted (length) 3

Number of low water crossings 1 Historical road closures -

## **Estimated Cost and Funding Availability**

Total Cost \$150,000 Amount of Available Funding 15,000 Federal funding availability Yes

Funding source Local





•

Title Sulphur Branch: Circle Lane Culvert Improvements



ID# 031000270

Sponsor (name of entity, not person) 03003582

RFPG recommend? Yes Reason for Recommendation

Action aligns with goals and meets TWDB guidance

#### **Study Details**

Study type **Project Planning** 

Study description Evaluate and define necessary culvert improvements.

New Hydrologic or Hydraulic model? Yes Emergency Need? No Existing/Anticipated models in near term? Yes

Watershed HUC# (if known) 120301020704,120301020505,120301020701 County Tarrant

Drainage area (Square miles, est.) 5 Goal(s) 03000003, 03000004, 03000009, 03000010, 03000031, 03000032

## 100-Year Flood Risk Summary

Critical facilities 0 Population at risk 1,152 # of structures 148


Coastal? No Local? No Flood risk type: Riverine? Yes Playa? No Other? No

Farm/Ranch land impacted (acres) 3 Roadway(s) impacted (length) 3

Number of low water crossings Historical road closures

## **Estimated Cost and Funding Availability**

**Total Cost** \$150,000 Amount of Available Funding 15,000 Federal funding availability Yes





Title Fairfield South Bateman Drainage Study



ID# 031000272

Sponsor (name of entity, not person) 03002552

RFPG recommend? Yes Reason for Recommendation

Action aligns with goals and meets TWDB guidance

## **Study Details**

Study type Project Planning

Study description Fairfield South Bateman Drainage Study

New Hydrologic or Hydraulic model? Yes Emergency Need? No Existing/Anticipated models in near term? Yes

County Freestone Watershed HUC# (if known) 120302010109,120302010107,120302010601

Drainage area (Square miles, est.) 9 Goal(s) 03000005, 03000006

## 100-Year Flood Risk Summary

Population at risk 64 # of structures 41 Critical facilities 1

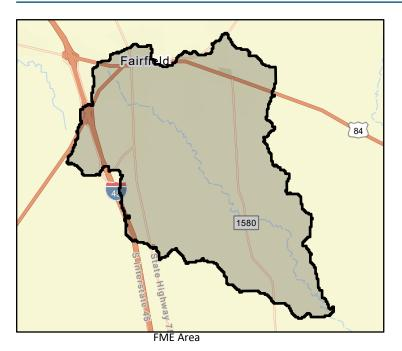
Flood risk type: Riverine? Yes Coastal? No Local? No Playa? No Other? No

Farm/Ranch land impacted (acres) 411 Roadway(s) impacted (length) 2

Number of low water crossings 0 Historical road closures -

## **Estimated Cost and Funding Availability**

Total Cost \$200,000 Amount of Available Funding 20,000 Federal funding availability Yes





Title City of Plano DMP



ID# 031000273

Sponsor (name of entity, not person) 03003360

RFPG recommend? Yes Reason for Recommendation

Action aligns with goals and meets TWDB guidance

#### **Study Details**

Study type Watershed Planning

Study description Evaluate alternatives for citywide drainage improvements for areas with history of flooding.

New Hydrologic or Hydraulic model? Yes Emergency Need? No Existing/Anticipated models in near term? Yes

County Collin Watershed HUC# (if known) 120301060404,120301060406,120301030906,120301060407,120301031

Drainage area (Square miles, est.) 72 Goal(s) 03000031, 03000032

## 100-Year Flood Risk Summary

Population at risk 5,528 # of structures 381 Critical facilities 9

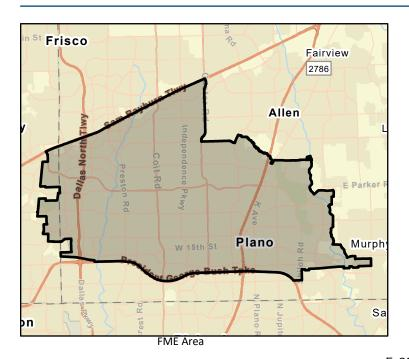
Flood risk type: Riverine? Yes Coastal? No Local? No Playa? No Other? No

Farm/Ranch land impacted (acres) 695 Roadway(s) impacted (length) 18

Number of low water crossings 24 Historical road closures -

## **Estimated Cost and Funding Availability**

Total Cost \$250,000 Amount of Available Funding 25,000 Federal funding availability Yes





Title Collin County flooding hazard/vulnerability assessment



ID# 031000274

Sponsor (name of entity, not person) 00000207

RFPG recommend? Yes Reason for Recommendation

Action aligns with goals and meets TWDB guidance

#### **Study Details**

Study type Preparedness

Study description Conduct a hazard/vulnerability assessment for personal properties and structures located in the floodplain.

New Hydrologic or Hydraulic model? No Emergency Need? No Existing/Anticipated models in near term? Yes

County Collin Watershed HUC# (if known) 120301020606,120301020607

Drainage area (Square miles, est.) 883 Goal(s) 03000013, 03000014

## 100-Year Flood Risk Summary

Population at risk 17,576 # of structures 2,842 Critical facilities 26

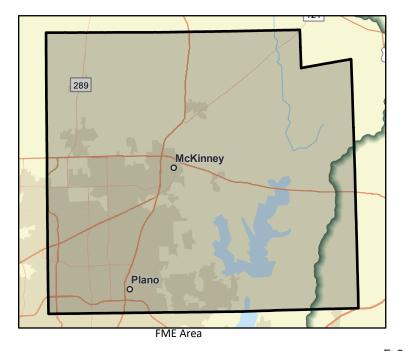
Flood risk type: Riverine? Yes Coastal? No Local? No Playa? No Other? No

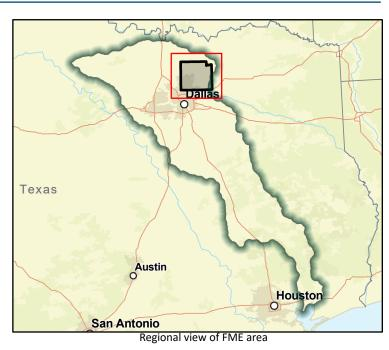
Farm/Ranch land impacted (acres) 34,154 Roadway(s) impacted (length) 146

Number of low water crossings 55 Historical road closures

## **Estimated Cost and Funding Availability**

Total Cost \$500,000 Amount of Available Funding 50,000 Federal funding availability Yes





Title Houston County Lake Dam Emergency Action Plan



ID# 031000275

Sponsor (name of entity, not person) 00000128

RFPG recommend? Yes Reason for Recommendation

Action aligns with goals and meets TWDB guidance

#### **Study Details**

Study type Preparedness

Study description Develop Emergency Action Plan for Houston County Lake Dam

New Hydrologic or Hydraulic model? No Emergency Need? No Existing/Anticipated models in near term? Yes

County Houston Watershed HUC# (if known) 120301020606,120301020607

Drainage area (Square miles, est.) 1,232 Goal(s) 03000001, 03000002

## 100-Year Flood Risk Summary

Population at risk 711 # of structures 737 Critical facilities 5

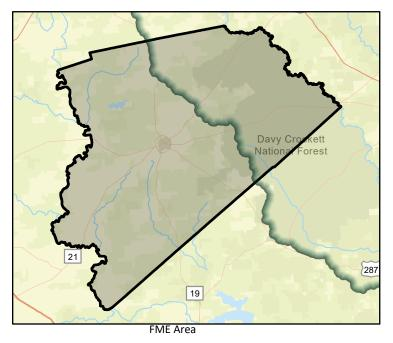
Flood risk type: Riverine? Yes Coastal? No Local? No Playa? No Other? No

Farm/Ranch land impacted (acres) 79,761 Roadway(s) impacted (length) 110

Number of low water crossings 18 Historical road closures

## **Estimated Cost and Funding Availability**

Total Cost \$1,000,000 Amount of Available Funding 100,000 Federal funding availability Yes





Title Grayson County Dams Compliance Assessment



ID# 031000276

Sponsor (name of entity, not person) 00000190

RFPG recommend? Yes Reason for Recommendation

Action aligns with goals and meets TWDB guidance

#### **Study Details**

Study type Preparedness

Study description Determine owners of all high and significant hazard dams and obtain copies of all EAPs. Obtain available dam failure impact data

necessary for determining most appropriate mitigation approach that would achieve compliance with the State's TCEQ regulations

New Hydrologic or Hydraulic model? No Emergency Need? No Existing/Anticipated models in near term? Yes

County Grayson Watershed HUC# (if known) 120301020606,120301020607

Drainage area (Square miles, est.) 976 Goal(s) 03000001, 03000029, 03000030, 03000039, 03000040

#### 100-Year Flood Risk Summary

Population at risk 541 # of structures 436 Critical facilities 5

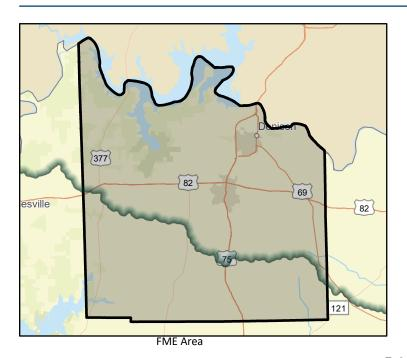
Flood risk type: Riverine? Yes Coastal? No Local? No Playa? No Other? No

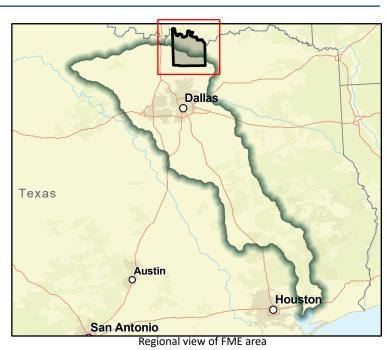
Farm/Ranch land impacted (acres) 21,312 Roadway(s) impacted (length) 43

Number of low water crossings 1 Historical road closures -

## **Estimated Cost and Funding Availability**

Total Cost \$1,000,000 Amount of Available Funding 100,000 Federal funding availability Yes





Title Denton County USDA (NRCS) Dam Studies and Rehabilitation



ID# 031000277

Sponsor (name of entity, not person) 03000208

RFPG recommend? Yes Reason for Recommendation

Action aligns with goals and meets TWDB guidance

#### **Study Details**

Study type Other

Study description USDA (NRCS) Dam Studies and Rehabilitation

New Hydrologic or Hydraulic model? No Existing/Anticipated models in near term? Yes Emergency Need? No

Watershed HUC# (if known) 120301020606,120301020607 County Denton

Drainage area (Square miles, est.) 948 Goal(s) 03000009, 03000010, 03000029, 03000030

## 100-Year Flood Risk Summary

Critical facilities 89 Population at risk 18,656 # of structures 4,675

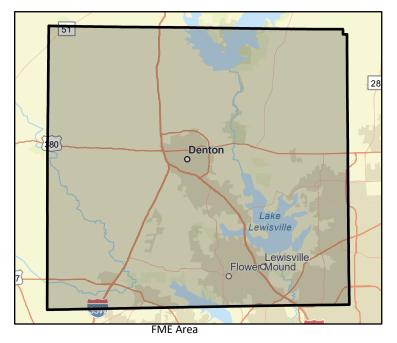
Coastal? No Flood risk type: Riverine? Yes Local? No Playa? No Other? No

Farm/Ranch land impacted (acres) 53,344 Roadway(s) impacted (length) 245

Number of low water crossings Historical road closures

## **Estimated Cost and Funding Availability**

**Total Cost** \$2,000,000 Amount of Available Funding 200,000 Federal funding availability Yes





Title Spring Creek Retaining Walls



ID# 031000278

Sponsor (name of entity, not person) 03003265

RFPG recommend? Yes Reason for Recommendation

Action aligns with goals and meets TWDB guidance

#### **Study Details**

Study type Project Planning

Study description Implement results from the 2021 Spring Creek Erosion and Retaining Wall Assessment project. This project identified 19 locations with

recommended repairs/maintenance to erosion structures.

New Hydrologic or Hydraulic model? Yes Emergency Need? No Existing/Anticipated models in near term? Yes

County Dallas Watershed HUC# (if known) 120301060404,120301060406,120301060407,120301060408,120301050

Drainage area (Square miles, est.) 36 Goal(s) 03000009, 03000010, 03000031, 03000032

#### 100-Year Flood Risk Summary

Population at risk 2,604 # of structures 274 Critical facilities 8

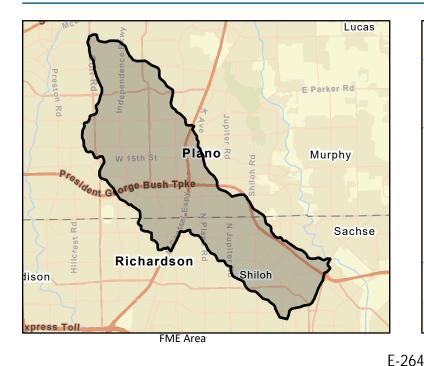
Flood risk type: Riverine? Yes Coastal? No Local? No Playa? No Other? No

Farm/Ranch land impacted (acres) 83 Roadway(s) impacted (length) 13

Number of low water crossings 19 Historical road closures -

## **Estimated Cost and Funding Availability**

Total Cost \$250,000 Amount of Available Funding 25,000 Federal funding availability Yes





Title Colonel Palm Valley Drainage Improvements



ID# 031000279

Sponsor (name of entity, not person) 03003265

RFPG recommend? Yes Reason for Recommendation Action aligns with goals and meets TWDB guidance

#### **Study Details**

Study type **Project Planning** 

Study description Implement results from the Colonel Drive Drainage Study. This study identified mitigation options in Coloneal Drive and Palm Valley Drive.

New Hydrologic or Hydraulic model? Yes Existing/Anticipated models in near term? Yes Emergency Need? No

Watershed HUC# (if known) 120301060409,120301060408,120301060501 County Dallas

Drainage area (Square miles, est.) 6 Goal(s) 03000013, 03000014, 03000031, 03000032

## **100-Year Flood Risk Summary**

Critical facilities 0 Population at risk 26 # of structures 10

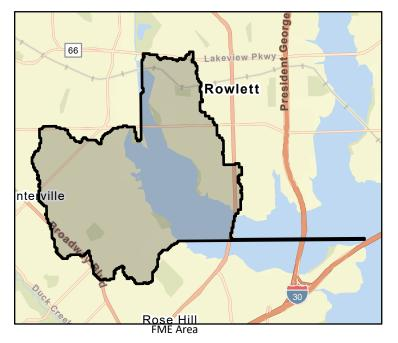
Coastal? No Local? No Flood risk type: Riverine? Yes Playa? No Other? No

Farm/Ranch land impacted (acres) 85 Roadway(s) impacted (length) 1

Number of low water crossings Historical road closures

## **Estimated Cost and Funding Availability**

**Total Cost** \$150,000 Amount of Available Funding 15,000 Federal funding availability Yes





Title Ashville Drive Drainage Improvements

REGIONAL FLOOD PLANNING GROUP

ID# 031000280

Sponsor (name of entity, not person) 03003265

RFPG recommend? Yes Reason for Recommendation

Action aligns with goals and meets TWDB guidance

#### **Study Details**

Study type Project Planning

Study description Implement results from the Ashville Drainage Study. This study identified recommended mitigation options that can provide 100-year

protection and minimal improvements for greater frequency storm events.

New Hydrologic or Hydraulic model? Yes Emergency Need? No Existing/Anticipated models in near term? Yes

County Dallas Watershed HUC# (if known) 120301060408,120301060501

Drainage area (Square miles, est.) 6 Goal(s) 03000013, 03000014, 03000031, 03000032

#### 100-Year Flood Risk Summary

Population at risk 863 # of structures 232 Critical facilities 2

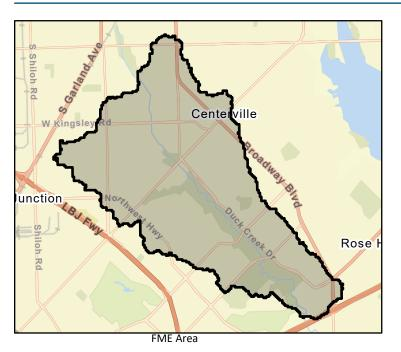
Flood risk type: Riverine? Yes Coastal? No Local? No Playa? No Other? No

Farm/Ranch land impacted (acres) 45 Roadway(s) impacted (length) 4

Number of low water crossings 5 Historical road closures -

## **Estimated Cost and Funding Availability**

Total Cost \$150,000 Amount of Available Funding 15,000 Federal funding availability Yes





Title Freeman Heights Drainage Improvements



ID# 031000281

Sponsor (name of entity, not person) 03003265

RFPG recommend? Yes Reason for Recommendation

Action aligns with goals and meets TWDB guidance

#### **Study Details**

Study type Project Planning

Study description Implement results from the Garland-Freeman Height Drainage Study. This study identified improvement projects for the storm sewer.

New Hydrologic or Hydraulic model? Yes Emergency Need? No Existing/Anticipated models in near term? Yes

County Dallas Watershed HUC# (if known) 120301060408,120301060501

Drainage area (Square miles, est.) 5 Goal(s) 03000013, 03000014, 03000031, 03000032

## **100-Year Flood Risk Summary**

Population at risk 298 # of structures 40 Critical facilities 0

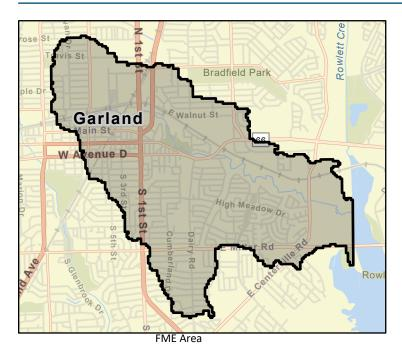
Flood risk type: Riverine? Yes Coastal? No Local? No Playa? No Other? No

Farm/Ranch land impacted (acres) 7 Roadway(s) impacted (length) 2

Number of low water crossings 5 Historical road closures -

## **Estimated Cost and Funding Availability**

Total Cost \$150,000 Amount of Available Funding 15,000 Federal funding availability Yes





Title Tobin Trail Drainage Analysis



ID# 031000282

Sponsor (name of entity, not person) 03003265

RFPG recommend? Yes Reason for Recommendation

Action aligns with goals and meets TWDB guidance

#### **Study Details**

Study type Project Planning

Study description Implement results from the Tobin Trail Drainage Study. This study identified mitigation options to determine what solutions can be

provided to eliminate or reduce flooding that occurs in Tobin Trail.

New Hydrologic or Hydraulic model? Yes Emergency Need? No Existing/Anticipated models in near term? Yes

County Dallas Watershed HUC# (if known) 120301060408,120301060501

Drainage area (Square miles, est.) 6 Goal(s) 03000013, 03000014, 03000031, 03000032

#### **100-Year Flood Risk Summary**

Population at risk 863 # of structures 232 Critical facilities 2

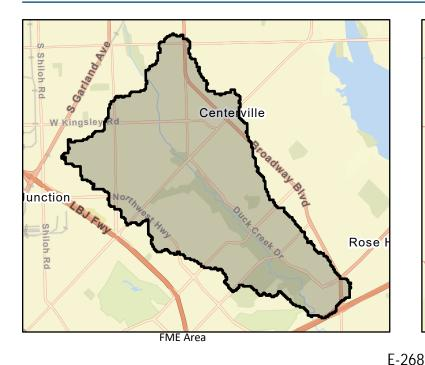
Flood risk type: Riverine? Yes Coastal? No Local? No Playa? No Other? No

Farm/Ranch land impacted (acres) 45 Roadway(s) impacted (length) 4

Number of low water crossings 5 Historical road closures -

## **Estimated Cost and Funding Availability**

Total Cost \$150,000 Amount of Available Funding 15,000 Federal funding availability Yes





Title Whites Bayou/Spring Branch Flood Study



ID# 031000283

Sponsor (name of entity, not person) 00000013

RFPG recommend? Yes Reason for Recommendation Action aligns with goals and meets TWDB guidance

#### **Study Details**

Study type Watershed Planning

Study description Flood study north of I-10 through Hankamer

New Hydrologic or Hydraulic model? Yes Existing/Anticipated models in near term? Yes Emergency Need? No

Watershed HUC# (if known) 120302030202,120302030204,120402020100 County Chambers

Drainage area (Square miles, est.) 15 Goal(s) 03000007, 03000008, 03000009, 03000010

## **100-Year Flood Risk Summary**

Critical facilities 1 Population at risk 259 # of structures 205

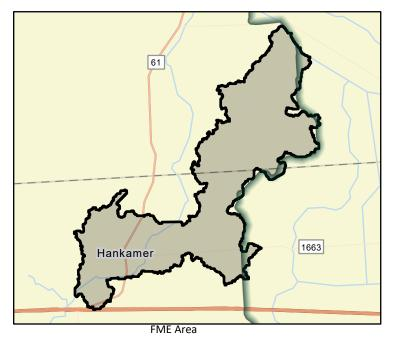
Coastal? No Local? No Flood risk type: Riverine? Yes Playa? No Other? No

Farm/Ranch land impacted (acres) 3,806 Roadway(s) impacted (length) 5

Number of low water crossings Historical road closures

## **Estimated Cost and Funding Availability**

**Total Cost** \$458,000 Amount of Available Funding 45,800 Federal funding availability Yes





Title Predicted Maximum Probable Inundation Map

REGIONAL FLOOD PLANNING GROUP

ID# 031000284

Sponsor (name of entity, not person) 00000280

RFPG recommend? Yes Reason fo

Reason for Recommendation

Action aligns with goals and meets TWDB guidance

#### **Study Details**

Study type Watershed Planning

Study description Use NWS gage height forecasts from the River Forecast Center to generate a potential floodplain along the main stem of the Trinity River.

New Hydrologic or Hydraulic model? Yes Emergency Need? No Existing/Anticipated models in near term? Yes

County All Watershed HUC# (if known) All

Drainage area (Square miles, est.) 17,849 Goal(s) 03000005,03000005, 03000039, 03000040

#### 100-Year Flood Risk Summary

Population at risk 882,992 # of structures 186,744 Critical facilities 981

Flood risk type: Riverine? Yes Coastal? No Local? No Playa? No Other? No

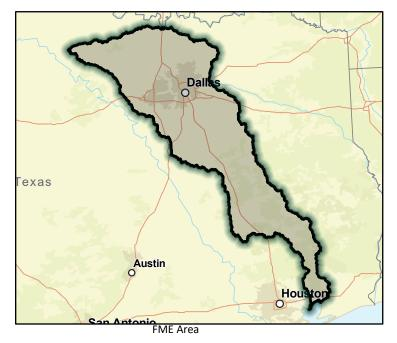
Farm/Ranch land impacted (acres) 3,630 Roadway(s) impacted (length) 7,606

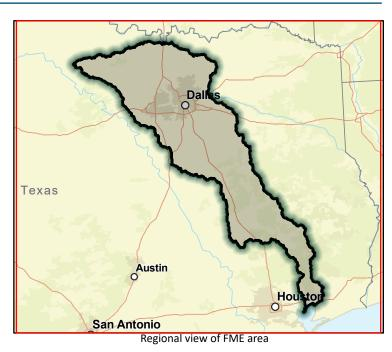
Number of low water crossings 1,737 Historical road closures

## **Estimated Cost and Funding Availability**

Total Cost \$2,000,000 Amount of Available Funding 400,000 Federal funding availability Yes

Funding source General Revenue





Title Headwaters of South Fork Trinity River Tributaries Through Hudson Oaks



ID# 031000285

Sponsor (name of entity, not person) 03003491

RFPG recommend? Yes Reason for Recommendation

Action aligns with goals and meets TWDB guidance

#### **Study Details**

Study type Watershed Planning

Study description Study to determine flooding issues and potential future projects.

New Hydrologic or Hydraulic model? Yes Emergency Need? No Existing/Anticipated models in near term? Yes

County Parker Watershed HUC# (if known) 120301020205,120301020203,120301020206,120301020207,120301020

Drainage area (Square miles, est.) 6 Goal(s) 03000007, 03000008, 03000009, 03000010

## **100-Year Flood Risk Summary**

Population at risk 51 # of structures 33 Critical facilities 1

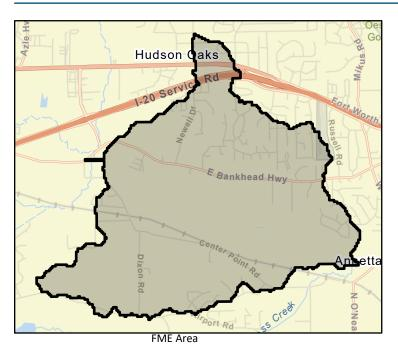
Flood risk type: Riverine? Yes Coastal? No Local? No Playa? No Other? No

Farm/Ranch land impacted (acres) 715 Roadway(s) impacted (length) 1

Number of low water crossings 0 Historical road closures -

## **Estimated Cost and Funding Availability**

Total Cost \$164,000 Amount of Available Funding 16,400 Federal funding availability Yes





Title Headwaters of Clear Fork Trinity River Tributaries Through Hudson Oaks



ID# 031000286

Sponsor (name of entity, not person) 03003491

RFPG recommend? Yes Reason for Recommendation

Action aligns with goals and meets TWDB guidance

#### **Study Details**

Study type Watershed Planning

Study description Study to determine flooding issues and potential future projects.

New Hydrologic or Hydraulic model? Yes Emergency Need? No Existing/Anticipated models in near term? Yes

County Parker Watershed HUC# (if known) 120301020203,120301020207,120301020204

Drainage area (Square miles, est.) 5 Goal(s) 03000007, 03000008, 03000009, 03000010

## 100-Year Flood Risk Summary

Population at risk 689 # of structures 32 Critical facilities 2

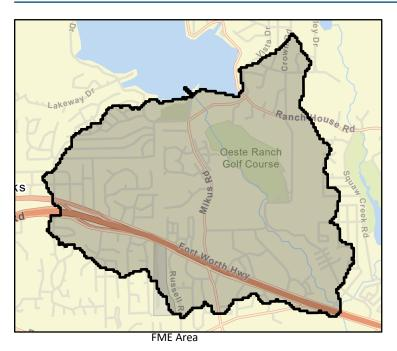
Flood risk type: Riverine? Yes Coastal? No Local? No Playa? No Other? No

Farm/Ranch land impacted (acres) 179 Roadway(s) impacted (length) 3

Number of low water crossings 1 Historical road closures -

## **Estimated Cost and Funding Availability**

Total Cost \$106,000 Amount of Available Funding 0 Federal funding availability Yes





Title Headwaters of Willow Creek Regulatory Floodplain Determination Study



ID# 031000287

Sponsor (name of entity, not person) 03003013

RFPG recommend? Yes Reason for Recommendation

Action aligns with goals and meets TWDB guidance

#### **Study Details**

Study type Watershed Planning

Study description Mapping study for Headwaters of Willow Creek through Mansfield ETJ.

New Hydrologic or Hydraulic model? Yes Emergency Need? No Existing/Anticipated models in near term? Yes

County Tarrant Watershed HUC# (if known) 120301020403,120301020604,120301020402,120301020405

Drainage area (Square miles, est.) 6 Goal(s) 03000001, 03000005, 03000006, 03000025, 03000026

## **100-Year Flood Risk Summary**

Population at risk 105 # of structures 43 Critical facilities 0

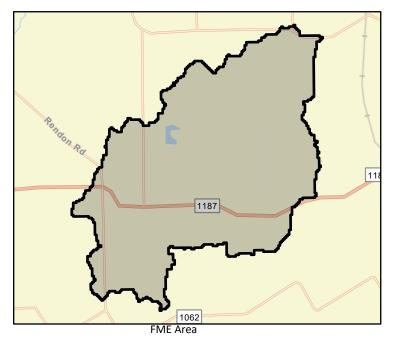
Flood risk type: Riverine? Yes Coastal? No Local? No Playa? No Other? No

Farm/Ranch land impacted (acres) 188 Roadway(s) impacted (length) 1

Number of low water crossings 1 Historical road closures

## **Estimated Cost and Funding Availability**

Total Cost \$137,000 Amount of Available Funding 13,700 Federal funding availability Yes





Title Mountain Creek and Tribs Regulatory Floodplain Determination Study



ID# 031000288

Sponsor (name of entity, not person) 03003013

RFPG recommend? Yes Reason for Recommendation

Action aligns with goals and meets TWDB guidance

#### **Study Details**

Study type Watershed Planning

Study description Mapping study for Mountain Creek and Tribs through Mansfield ETJ.

New Hydrologic or Hydraulic model? Yes Emergency Need? No Existing/Anticipated models in near term? Yes

County Johnson, Ellis Watershed HUC# (if known) 120301020603,120301020601,120301020604,120301020605,120301020

Drainage area (Square miles, est.) 18 Goal(s) 03000001, 03000002, 03000005, 03000006, 03000025, 03000026

## 100-Year Flood Risk Summary

Population at risk 118 # of structures 61 Critical facilities 0

Flood risk type: Riverine? Yes Coastal? No Local? No Playa? No Other? No

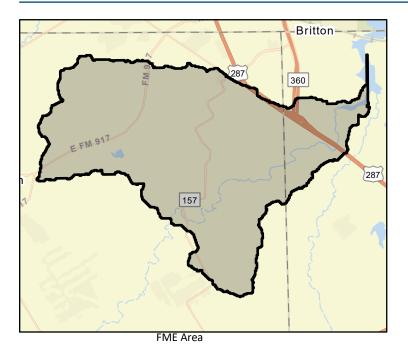
Farm/Ranch land impacted (acres) 1,347 Roadway(s) impacted (length) 4

Number of low water crossings 14 Historical road closures -

## **Estimated Cost and Funding Availability**

Total Cost \$396,000 Amount of Available Funding 39,600 Federal funding availability Yes

Funding source Local





Title Hogpen Creek and Detention Facilities H&H Modeling Update



ID# 031000289

Sponsor (name of entity, not person) 03003013

RFPG recommend? Yes Reason for Recommendation

Action aligns with goals and meets TWDB guidance

#### **Study Details**

Study type Watershed Planning

Study description Detailed headwaters study completed with detention. Needs a connectivity H&H modeling with identified detention.

New Hydrologic or Hydraulic model? Yes Emergency Need? No Existing/Anticipated models in near term? Yes

Watershed HUC# (if known) 120301020604,120301020605,120301020405 County Tarrant

Goal(s) 03000005, 03000006, 03000009, 03000010, 03000021, 03000022, Drainage area (Square miles, est.) 6

## **100-Year Flood Risk Summary**

Critical facilities 1 Population at risk 143 # of structures 43

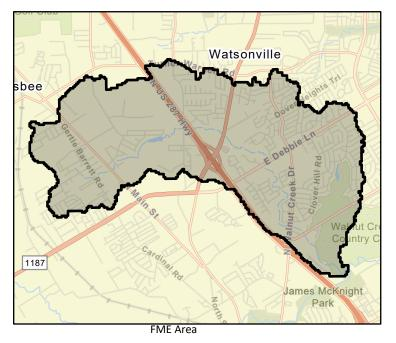
Coastal? No Local? No Flood risk type: Riverine? Yes Playa? No Other? No

Farm/Ranch land impacted (acres) 34 Roadway(s) impacted (length) 1

Number of low water crossings Historical road closures

## **Estimated Cost and Funding Availability**

**Total Cost** \$115,000 Amount of Available Funding 11,500 Federal funding availability Yes





Title Rock Creek Watershed Study

REGIONAL FLOOD PLANNING GROUP

ID# 031000290

Sponsor (name of entity, not person) 00003009

RFPG recommend? Yes Reason for Recommendation

Action aligns with goals and meets TWDB guidance

#### **Study Details**

Study type Watershed Planning

Study description Study to improve knowledge of flood risks and facilitate the analysis of proposed developments within or adjacent to the floodplain.

New Hydrologic or Hydraulic model? Yes Emergency Need? No Existing/Anticipated models in near term? Yes

County Johnson Watershed HUC# (if known) 120301020401,120602020202,120602020201,120301020304

Drainage area (Square miles, est.) 11 Goal(s) 03000005, 03000006, 03000023, 03000024,

## 100-Year Flood Risk Summary

Population at risk 226 # of structures 88 Critical facilities 0

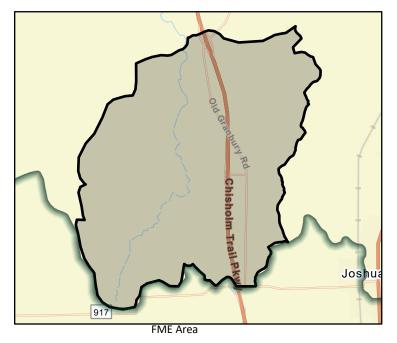
Flood risk type: Riverine? Yes Coastal? No Local? No Playa? No Other? No

Farm/Ranch land impacted (acres) 637 Roadway(s) impacted (length) 3

Number of low water crossings 14 Historical road closures -

## **Estimated Cost and Funding Availability**

Total Cost \$100,000 Amount of Available Funding 10,000 Federal funding availability Yes





Title Walnut Creek Watershed Study



ID# 031000291

Sponsor (name of entity, not person) 00003009

RFPG recommend? Yes Reason for Recommendation

Action aligns with goals and meets TWDB guidance

#### **Study Details**

Study type Watershed Planning

Study description Study to improve knowledge of flood risks and facilitate the analysis of proposed developments within or adjacent to the floodplain.

New Hydrologic or Hydraulic model? Yes Existing/Anticipated models in near term? Yes Emergency Need? No

Watershed HUC# (if known) 120301020401,120301020604 County Johnson

Drainage area (Square miles, est.) 3 Goal(s) 03000005, 03000006, 03000023, 03000024,

## **100-Year Flood Risk Summary**

Critical facilities 0 Population at risk 56 # of structures 34

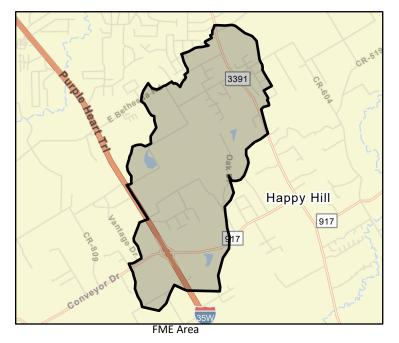
Coastal? No Local? No Flood risk type: Riverine? Yes Playa? No Other? No

Farm/Ranch land impacted (acres) 95 Roadway(s) impacted (length) 1

Number of low water crossings Historical road closures

## **Estimated Cost and Funding Availability**

**Total Cost** \$150,000 Amount of Available Funding 15,000 Federal funding availability Yes





Title North Creek Watershed Study



ID# 031000292

Sponsor (name of entity, not person) 00003009

RFPG recommend? Yes Reason for Recommendation

Action aligns with goals and meets TWDB guidance

#### **Study Details**

Study type Watershed Planning

Study description Study to improve knowledge of flood risks and facilitate the analysis of proposed developments within or adjacent to the floodplain.

New Hydrologic or Hydraulic model? Yes Emergency Need? No Existing/Anticipated models in near term? Yes

County Johnson, Tarrant Watershed HUC# (if known) 120301020401,120301020402

Drainage area (Square miles, est.) 3 Goal(s) 03000005, 03000006, 03000024, 03000024, 03000039, 03000040

## **100-Year Flood Risk Summary**

Population at risk 91 # of structures 3 Critical facilities 0

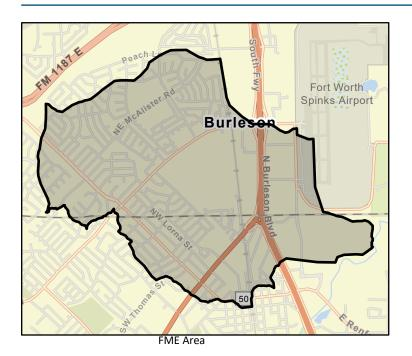
Flood risk type: Riverine? Yes Coastal? No Local? No Playa? No Other? No

Farm/Ranch land impacted (acres) 20 Roadway(s) impacted (length) 1

Number of low water crossings 2 Historical road closures -

## **Estimated Cost and Funding Availability**

Total Cost \$50,000 Amount of Available Funding 5,000 Federal funding availability Yes





Title Quil Miller Creek Watershed Study



ID# 031000293

Sponsor (name of entity, not person) 00003009

RFPG recommend? Yes Reason for Recommendation

Action aligns with goals and meets TWDB guidance

#### **Study Details**

Study type Watershed Planning

Study description Study to improve knowledge of flood risks and facilitate the analysis of proposed developments within or adjacent to the floodplain.

New Hydrologic or Hydraulic model? Yes Emergency Need? No Existing/Anticipated models in near term? Yes

County Johnson Watershed HUC# (if known) 120301020401,120602020202,120301090101,120301020604,120301020

Drainage area (Square miles, est.) 23 Goal(s) 03000005, 03000006, 03000023, 03000024,

## 100-Year Flood Risk Summary

Population at risk 596 # of structures 234 Critical facilities 2

Flood risk type: Riverine? Yes Coastal? No Local? No Playa? No Other? No

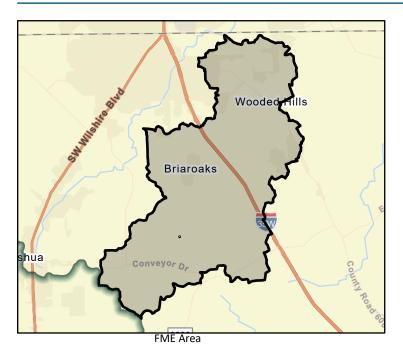
Farm/Ranch land impacted (acres) 1,015 Roadway(s) impacted (length) 6

Number of low water crossings 19 Historical road closures -

## **Estimated Cost and Funding Availability**

Total Cost \$265,000 Amount of Available Funding 26,500 Federal funding availability Yes

Funding source Local





Title Hurst Creek Watershed Study



ID# 031000294

Sponsor (name of entity, not person) 00003009

RFPG recommend? Yes Reason for Recommendation Action aligns with goals and meets TWDB guidance

#### **Study Details**

Study type Watershed Planning

Study description Study to improve knowledge of flood risks and facilitate the analysis of proposed developments within or adjacent to the floodplain.

New Hydrologic or Hydraulic model? Yes Existing/Anticipated models in near term? Yes Emergency Need? No

120301020401 County Johnson Watershed HUC# (if known)

Drainage area (Square miles, est.) 1 Goal(s) 03000005, 03000006, 03000023, 03000024,

## **100-Year Flood Risk Summary**

Critical facilities 0 Population at risk 57 # of structures 14

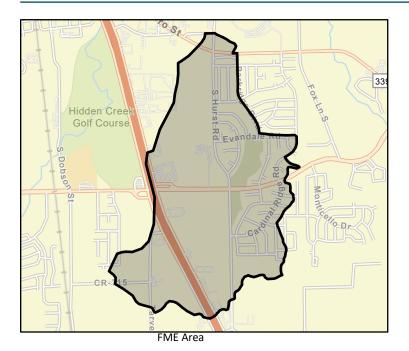
Coastal? No Local? No Flood risk type: Riverine? Yes Playa? No Other? No

Farm/Ranch land impacted (acres) 6 Roadway(s) impacted (length) 0

Number of low water crossings Historical road closures

## **Estimated Cost and Funding Availability**

**Total Cost** \$50,000 Amount of Available Funding 5,000 Federal funding availability Yes





Title City of Wilmer DMP

REGIONAL FLOOD PLANNING GROUP

ID# 031000295

Sponsor (name of entity, not person) 03002566

RFPG recommend? Yes Reason for Recommendation

Action aligns with goals and meets TWDB guidance

#### **Study Details**

Study type Watershed Planning

Study description Evaluate City and identify future projects.

New Hydrologic or Hydraulic model? Yes Emergency Need? No Existing/Anticipated models in near term? Yes

County Dallas Watershed HUC# (if known) 120301050202,120301050203

Drainage area (Square miles, est.) 8 Goal(s) 03000007, 03000008, 03000009, 03000010

## **100-Year Flood Risk Summary**

Population at risk 573 # of structures 71 Critical facilities 0

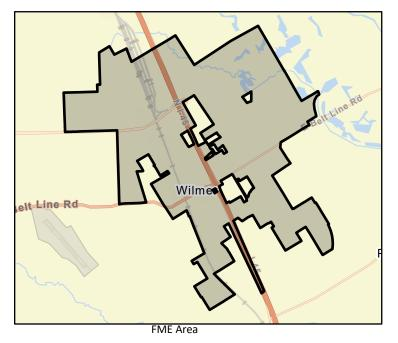
Flood risk type: Riverine? Yes Coastal? No Local? No Playa? No Other? No

Farm/Ranch land impacted (acres) 195 Roadway(s) impacted (length) 4

Number of low water crossings 9 Historical road closures

## **Estimated Cost and Funding Availability**

Total Cost \$250,000 Amount of Available Funding 25,000 Federal funding availability Yes





Title Alta Mesa Branch at Persimmon Road



ID# 031000296

Sponsor (name of entity, not person) 03002819

RFPG recommend? Yes Reason for Recommendation

Action aligns with goals and meets TWDB guidance

## **Study Details**

Study type Project Planning

Study description Evaluate bridge improvements for Persimmon Road over Alta Mesa Branch

New Hydrologic or Hydraulic model? Yes Emergency Need? No Existing/Anticipated models in near term? Yes

County Dallas Watershed HUC# (if known) 120301050107,120301050108

Drainage area (Square miles, est.) 7 Goal(s) 03000007, 03000008, 03000009, 03000010, 03000031, 03000032

## **100-Year Flood Risk Summary**

Population at risk 561 # of structures 179 Critical facilities 3

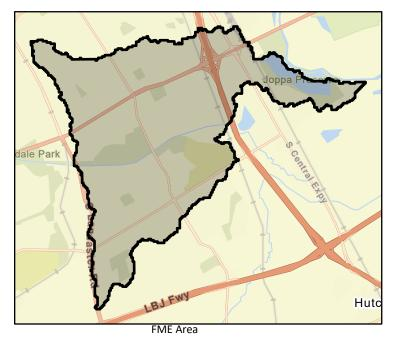
Flood risk type: Riverine? Yes Coastal? No Local? No Playa? No Other? No

Farm/Ranch land impacted (acres) 161 Roadway(s) impacted (length) 10

Number of low water crossings 2 Historical road closures

## **Estimated Cost and Funding Availability**

Total Cost \$250,000 Amount of Available Funding 62,500 Federal funding availability Yes





Title Alta Mesa Branch at Simpson Stuart Road

REGIONAL FLOOD PLANNING GROUP

ID# 031000297

Sponsor (name of entity, not person) 03002819

RFPG recommend? Yes Reason for Recommendation

Action aligns with goals and meets TWDB guidance

#### **Study Details**

Study type Project Planning

Study description Evaluate culvert improvements for Simpson Stuart Road over Alta Mesa Branch

New Hydrologic or Hydraulic model? Yes Emergency Need? No Existing/Anticipated models in near term? Yes

County Dallas Watershed HUC# (if known) 120301050107,120301050108

Drainage area (Square miles, est.) 7 Goal(s) 03000007, 03000008, 03000009, 03000010, 03000031, 03000032

## **100-Year Flood Risk Summary**

Population at risk 561 # of structures 179 Critical facilities 3

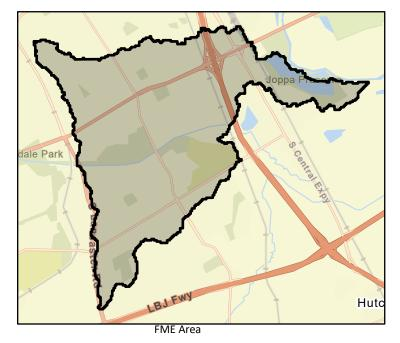
Flood risk type: Riverine? Yes Coastal? No Local? No Playa? No Other? No

Farm/Ranch land impacted (acres) 161 Roadway(s) impacted (length) 10

Number of low water crossings 2 Historical road closures

## **Estimated Cost and Funding Availability**

Total Cost \$250,000 Amount of Available Funding 62,500 Federal funding availability Yes





Title Alta Mesa Branch at Tracy Road



ID# 031000298

Sponsor (name of entity, not person) 03002819

RFPG recommend? Yes Reason for Recommendation

Action aligns with goals and meets TWDB guidance

#### **Study Details**

Study type Project Planning

Study description Evaluate bridge improvements: Tracy Road over Alta Mesa Branch

New Hydrologic or Hydraulic model? Yes Emergency Need? No Existing/Anticipated models in near term? Yes

County Dallas Watershed HUC# (if known) 120301050107,120301050108

Drainage area (Square miles, est.) 7 Goal(s) 03000007, 03000008, 03000009, 03000010, 03000031, 03000032

## **100-Year Flood Risk Summary**

Population at risk 561 # of structures 179 Critical facilities 3

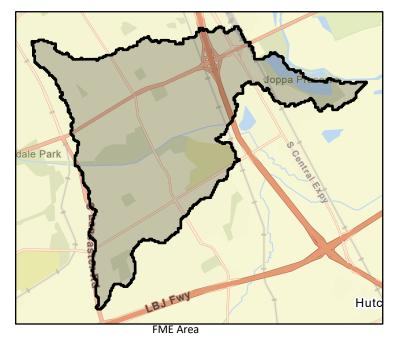
Flood risk type: Riverine? Yes Coastal? No Local? No Playa? No Other? No

Farm/Ranch land impacted (acres) 161 Roadway(s) impacted (length) 10

Number of low water crossings 2 Historical road closures -

## **Estimated Cost and Funding Availability**

Total Cost \$250,000 Amount of Available Funding 62,500 Federal funding availability Yes





Title Ricketts Branch at Camp Wisdom Road



ID# 031000299

Sponsor (name of entity, not person) 03002819

RFPG recommend? Yes Reason for Recommendation

ion Action aligns with goals and meets TWDB guidance

#### **Study Details**

Study type Project Planning

Study description Evaluate bridge improvements for Camp Wisdom Road over Ricketts Branch (2 structures)

New Hydrologic or Hydraulic model? Yes Emergency Need? No Existing/Anticipated models in near term? Yes

County Dallas Watershed HUC# (if known) 120301050107,120301050201

Drainage area (Square miles, est.) 4 Goal(s) 03000007, 03000008, 03000009, 03000010, 03000031, 03000032

## 100-Year Flood Risk Summary

Population at risk 19 # of structures 5 Critical facilities 0

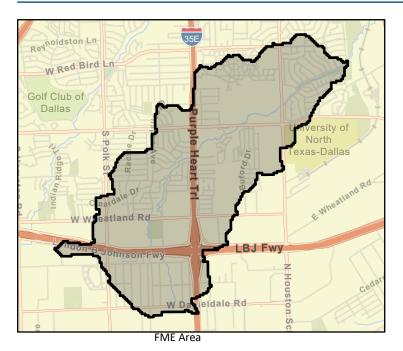
Flood risk type: Riverine? Yes Coastal? No Local? No Playa? No Other? No

Farm/Ranch land impacted (acres) 2 Roadway(s) impacted (length) 1

Number of low water crossings 0 Historical road closures -

## **Estimated Cost and Funding Availability**

Total Cost \$250,000 Amount of Available Funding 62,500 Federal funding availability Yes





Title Ricketts Branch at IH 35E Service



ID# 031000300

Sponsor (name of entity, not person) 03002819

RFPG recommend? Yes Reason for Recommendation

Action aligns with goals and meets TWDB guidance

## **Study Details**

Study type Project Planning

Study description Evaluate bridge improvements for IH 35E over Ricketts Branch

New Hydrologic or Hydraulic model? Yes Emergency Need? No Existing/Anticipated models in near term? Yes

County Dallas Watershed HUC# (if known) 120301050107,120301050201

Drainage area (Square miles, est.) 4 Goal(s) 03000007, 03000008, 03000009, 03000010, 030000031, 030000032

## 100-Year Flood Risk Summary

Population at risk 19 # of structures 5 Critical facilities 0

Flood risk type: Riverine? Yes Coastal? No Local? No Playa? No Other? No

Farm/Ranch land impacted (acres) 2 Roadway(s) impacted (length) 1

Number of low water crossings 0 Historical road closures -

## **Estimated Cost and Funding Availability**

Total Cost \$250,000 Amount of Available Funding 62,500 Federal funding availability Yes





Title Runyon Springs Branch at Crouch Road



ID# 031000301

Sponsor (name of entity, not person) 03002819

RFPG recommend? Yes Reason for Recommendation

Action aligns with goals and meets TWDB guidance

#### **Study Details**

Study type Project Planning

Study description Evaluate bridge improvements for Crouch Road over Runyon Springs Branch

New Hydrologic or Hydraulic model? Yes Emergency Need? No Existing/Anticipated models in near term? Yes

County Dallas Watershed HUC# (if known) 120301050107,120301050201,120301050202,120301050108

Drainage area (Square miles, est.) 4 Goal(s) 03000007, 03000008, 03000009, 03000010, 03000031, 03000032

### 100-Year Flood Risk Summary

Population at risk 129 # of structures 9 Critical facilities 0

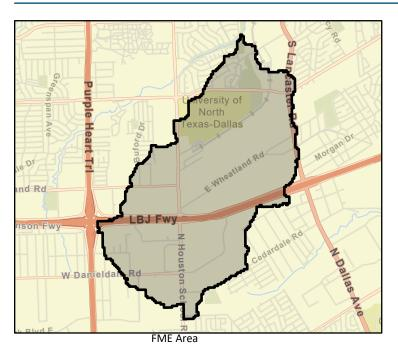
Flood risk type: Riverine? Yes Coastal? No Local? No Playa? No Other? No

Farm/Ranch land impacted (acres) 23 Roadway(s) impacted (length) 2

Number of low water crossings 1 Historical road closures -

### **Estimated Cost and Funding Availability**

Total Cost \$250,000 Amount of Available Funding 62,500 Federal funding availability Yes





Title Whites Branch at Langdon Road

REGIONAL FLOOD PLANNING GROUP

ID# 031000302

Sponsor (name of entity, not person) 03002819

RFPG recommend? Yes Reason for Recommendation

Action aligns with goals and meets TWDB guidance

#### **Study Details**

Study type Project Planning

Study description Evaluate bridge improvements for Langdon Road over Whites Branch

New Hydrologic or Hydraulic model? Yes Emergency Need? No Existing/Anticipated models in near term? Yes

County Dallas Watershed HUC# (if known) 120301050202,120301050108,120301050203

Drainage area (Square miles, est.) 3 Goal(s) 03000007, 03000008, 03000009, 03000010, 030000031, 030000032

### 100-Year Flood Risk Summary

Population at risk 0 # of structures 0 Critical facilities 0

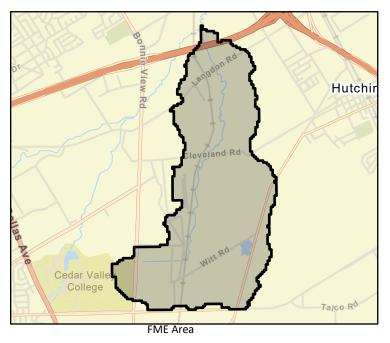
Flood risk type: Riverine? Yes Coastal? No Local? No Playa? No Other? No

Farm/Ranch land impacted (acres) 19 Roadway(s) impacted (length) 0

Number of low water crossings 0 Historical road closures -

### **Estimated Cost and Funding Availability**

Total Cost \$250,000 Amount of Available Funding 62,500 Federal funding availability Yes





Title Wilson Branch at Bonnie View Road



ID# 031000303

Sponsor (name of entity, not person) 03002819

RFPG recommend? Yes Reason for Recommendation

Action aligns with goals and meets TWDB guidance

#### **Study Details**

Study type Project Planning

Study description Evaluate bridge improvements for Bonnie View Road over Wilson Branch

New Hydrologic or Hydraulic model? Yes Emergency Need? No Existing/Anticipated models in near term? Yes

County Dallas Watershed HUC# (if known) 120301050108

Drainage area (Square miles, est.) 4 Goal(s) 03000007, 03000008, 03000009, 03000010, 03000031, 03000032

### 100-Year Flood Risk Summary

Population at risk 25 # of structures 27 Critical facilities 0

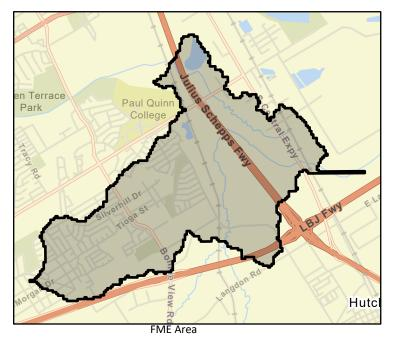
Flood risk type: Riverine? Yes Coastal? No Local? No Playa? No Other? No

Farm/Ranch land impacted (acres) 64 Roadway(s) impacted (length) 5

Number of low water crossings 1 Historical road closures -

### **Estimated Cost and Funding Availability**

Total Cost \$250,000 Amount of Available Funding 62,500 Federal funding availability Yes





Title Wilson Branch at J J Lemmon Road



ID# 031000304

Sponsor (name of entity, not person) 03002819

RFPG recommend? Yes Reason for Recommendation

Action aligns with goals and meets TWDB guidance

### **Study Details**

Study type Project Planning

Study description Evaluate bridge improvements for J J Lemmon Road over Wilson Branch

New Hydrologic or Hydraulic model? Yes Emergency Need? No Existing/Anticipated models in near term? Yes

County Dallas Watershed HUC# (if known) 120301050108

Drainage area (Square miles, est.) 4 Goal(s) 03000007, 03000008, 03000009, 03000010, 030000031, 030000032

### 100-Year Flood Risk Summary

Population at risk 25 # of structures 27 Critical facilities 0


Flood risk type: Riverine? Yes Coastal? No Local? No Playa? No Other? No

Farm/Ranch land impacted (acres) 64 Roadway(s) impacted (length) 5

Number of low water crossings 1 Historical road closures -

### **Estimated Cost and Funding Availability**

Total Cost \$250,000 Amount of Available Funding 62,500 Federal funding availability Yes





Title Wilson Branch at Tioga Street



ID# 031000305

Sponsor (name of entity, not person) 03002819

RFPG recommend? Yes Reason for Recommendation

Action aligns with goals and meets TWDB guidance

#### **Study Details**

Study type Project Planning

New Hydrologic or Hydraulic model? Yes Emergency Need? No Existing/Anticipated models in near term? Yes

County Dallas Watershed HUC# (if known) 120301050108

Drainage area (Square miles, est.) 4 Goal(s) 03000007, 03000008, 03000009, 03000010, 030000031, 030000032

### 100-Year Flood Risk Summary

Population at risk 25 # of structures 27 Critical facilities 0

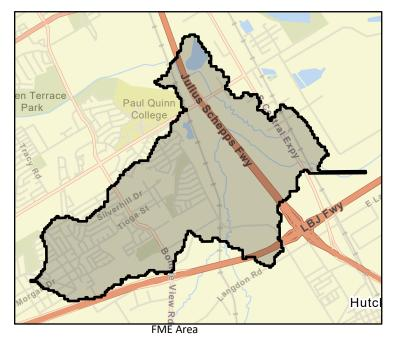
Flood risk type: Riverine? Yes Coastal? No Local? No Playa? No Other? No

Farm/Ranch land impacted (acres) 64 Roadway(s) impacted (length) 5

Number of low water crossings 1 Historical road closures -

### **Estimated Cost and Funding Availability**

Total Cost \$250,000 Amount of Available Funding 62,500 Federal funding availability Yes





Title Woody Branch at Loop 12



ID# 031000306

Sponsor (name of entity, not person) 03002819

RFPG recommend? Yes Reason for Recommendation

Action aligns with goals and meets TWDB guidance

#### **Study Details**

Study type Project Planning

Study description Evaluate bridge improvements for Loop 12 over Woody Branch

New Hydrologic or Hydraulic model? Yes Emergency Need? No Existing/Anticipated models in near term? Yes

County Dallas Watershed HUC# (if known) 120301050107,120301050201,120301020607

Drainage area (Square miles, est.) 11 Goal(s) 03000007, 03000008, 03000009, 03000010, 03000031, 03000032

#### **100-Year Flood Risk Summary**

Population at risk 405 # of structures 106 Critical facilities 1

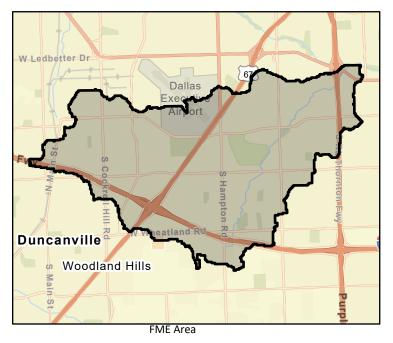
Flood risk type: Riverine? Yes Coastal? No Local? No Playa? No Other? No

Farm/Ranch land impacted (acres) 3 Roadway(s) impacted (length) 6

Number of low water crossings 1 Historical road closures -

### **Estimated Cost and Funding Availability**

Total Cost \$250,000 Amount of Available Funding 62,500 Federal funding availability Yes





Title Hutchins Creek at Denton Street



ID# 031000307

Sponsor (name of entity, not person) 03002562

RFPG recommend? Yes Reason for Recommendation

Action aligns with goals and meets TWDB guidance

#### **Study Details**

Study type Project Planning

Study description Evaluate culvert improvements for Denton Street over Hutchins Creek

New Hydrologic or Hydraulic model? Yes Emergency Need? No Existing/Anticipated models in near term? Yes

County Dallas Watershed HUC# (if known) 120301050108,120301050203

Drainage area (Square miles, est.) 2 Goal(s) 03000007, 03000008, 03000009, 03000010, 03000031, 03000032

### 100-Year Flood Risk Summary

Population at risk 38 # of structures 7 Critical facilities 0

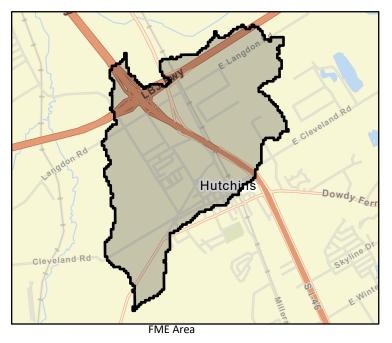
Flood risk type: Riverine? Yes Coastal? No Local? No Playa? No Other? No

Farm/Ranch land impacted (acres) 30 Roadway(s) impacted (length) 1

Number of low water crossings 2 Historical road closures -

### **Estimated Cost and Funding Availability**

Total Cost \$250,000 Amount of Available Funding 25,000 Federal funding availability Yes





Title Hutchins Creek at J J Lemmon Street



ID# 031000308

Sponsor (name of entity, not person) 03002562

RFPG recommend? Yes Reason for Recommendation

Action aligns with goals and meets TWDB guidance

### **Study Details**

Study type Project Planning

Study description Evaluate bridge improvements for J J Lemmon Street over Hutchins Creek

New Hydrologic or Hydraulic model? Yes Emergency Need? No Existing/Anticipated models in near term? Yes

County Dallas Watershed HUC# (if known) 120301050108,120301050203

Drainage area (Square miles, est.) 2 Goal(s) 03000007, 03000008, 03000009, 03000010, 030000031, 030000032

### 100-Year Flood Risk Summary

Population at risk 38 # of structures 7 Critical facilities 0

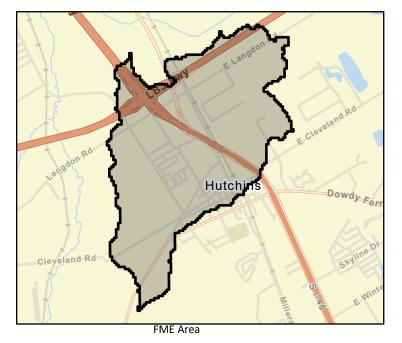
Flood risk type: Riverine? Yes Coastal? No Local? No Playa? No Other? No

Farm/Ranch land impacted (acres) 30 Roadway(s) impacted (length) 1

Number of low water crossings 2 Historical road closures -

### **Estimated Cost and Funding Availability**

Total Cost \$250,000 Amount of Available Funding 25,000 Federal funding availability Yes





Title Hutchins Creek at Main Street



ID# 031000309

Sponsor (name of entity, not person) 03002562

RFPG recommend? Yes Reason for Recommendation

Action aligns with goals and meets TWDB guidance

#### **Study Details**

Study type Project Planning

New Hydrologic or Hydraulic model? Yes Emergency Need? No Existing/Anticipated models in near term? Yes

County Dallas Watershed HUC# (if known) 120301050108,120301050203

Drainage area (Square miles, est.) 2 Goal(s) 03000007, 03000008, 03000009, 03000010, 030000031, 030000032

### 100-Year Flood Risk Summary

Population at risk 38 # of structures 7 Critical facilities 0

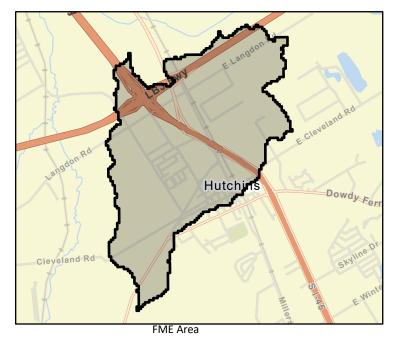
Flood risk type: Riverine? Yes Coastal? No Local? No Playa? No Other? No

Farm/Ranch land impacted (acres) 30 Roadway(s) impacted (length) 1

Number of low water crossings 2 Historical road closures -

### **Estimated Cost and Funding Availability**

Total Cost \$250,000 Amount of Available Funding 25,000 Federal funding availability Yes





Title Rawlins Creek at Dowdy Ferry Road



ID# 031000310

Sponsor (name of entity, not person) 03002562

.

RFPG recommend? Yes Reason for Recommendation

Action aligns with goals and meets TWDB guidance

#### **Study Details**

Study type Project Planning

Study description Evaluate bridge improvements for Dowdy Ferry Road over Rawlins Creek

New Hydrologic or Hydraulic model? Yes Emergency Need? No Existing/Anticipated models in near term? Yes

County Dallas Watershed HUC# (if known) 120301050108,120301050203

Drainage area (Square miles, est.) 4 Goal(s) 03000007, 03000008, 03000009, 03000010, 030000031, 030000032

### 100-Year Flood Risk Summary

Population at risk 61 # of structures 29 Critical facilities 1

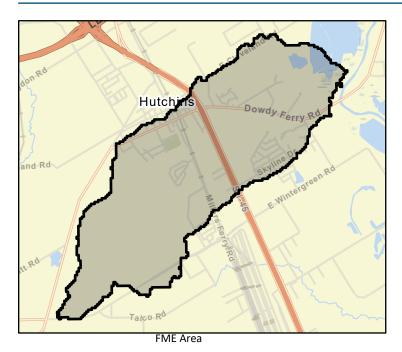
Flood risk type: Riverine? Yes Coastal? No Local? No Playa? No Other? No

Farm/Ranch land impacted (acres) 82 Roadway(s) impacted (length) 1

Number of low water crossings 5 Historical road closures -

### **Estimated Cost and Funding Availability**

Total Cost \$250,000 Amount of Available Funding 25,000 Federal funding availability Yes





Title Rawlins Creek at IH 45

**STRINITY** 

ID# 031000311

Sponsor (name of entity, not person) 03002562

RFPG recommend? Yes Reason for Recommendation

Action aligns with goals and meets TWDB guidance

#### **Study Details**

Study type **Project Planning** 

Study description Evaluate bridge improvements for IH 45 over Rawlins Creek

New Hydrologic or Hydraulic model? Yes Existing/Anticipated models in near term? Yes Emergency Need? No

Watershed HUC# (if known) 120301050108,120301050203 County Dallas

Drainage area (Square miles, est.) 4 Goal(s) 03000007, 03000008, 03000009, 03000010, 03000031, 03000032

### 100-Year Flood Risk Summary

Critical facilities 1 Population at risk 61 # of structures 29

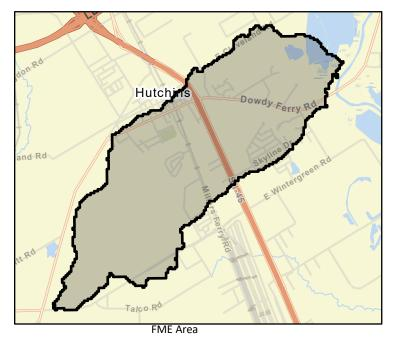
Coastal? No Local? No Other? No Flood risk type: Riverine? Yes Playa? No

Farm/Ranch land impacted (acres) 82 Roadway(s) impacted (length) 1

Number of low water crossings Historical road closures

### **Estimated Cost and Funding Availability**

**Total Cost** \$250,000 Amount of Available Funding 25,000 Federal funding availability Yes





Title Rawlins Creek at Main Street



ID# 031000312

Sponsor (name of entity, not person) 03002562

RFPG recommend? Yes Reason for Recommendation

Action aligns with goals and meets TWDB guidance

#### **Study Details**

Study type Project Planning

Study description Evaluate bridge improvements for Main Street over Rawlins Creek

New Hydrologic or Hydraulic model? Yes Emergency Need? No Existing/Anticipated models in near term? Yes

County Dallas Watershed HUC# (if known) 120301050108,120301050203

Drainage area (Square miles, est.) 4 Goal(s) 03000007, 03000008, 03000009, 03000010, 030000031, 030000032

### 100-Year Flood Risk Summary

Population at risk 61 # of structures 29 Critical facilities 1

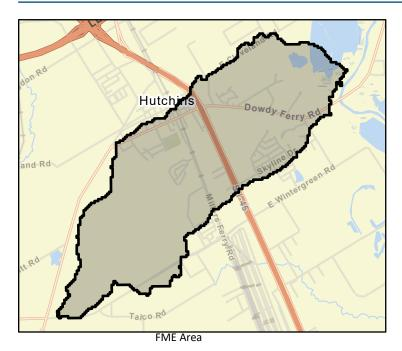
Flood risk type: Riverine? Yes Coastal? No Local? No Playa? No Other? No

Farm/Ranch land impacted (acres) 82 Roadway(s) impacted (length) 1

Number of low water crossings 5 Historical road closures -

### **Estimated Cost and Funding Availability**

Total Cost \$250,000 Amount of Available Funding 25,000 Federal funding availability Yes





Title Stream 4A4 at Goode Road



ID# 031000313

Sponsor (name of entity, not person) 03002562

RFPG recommend? Yes Reason for Recommendation

Action aligns with goals and meets TWDB guidance

#### **Study Details**

Study type Project Planning

Study description Evaluate bridge improvements for Goode Road over Stream 4A4

New Hydrologic or Hydraulic model? Yes Emergency Need? No Existing/Anticipated models in near term? Yes

County Dallas Watershed HUC# (if known) 120301050203

Drainage area (Square miles, est.) 3 Goal(s) 03000007, 03000008, 03000009, 03000010, 030000031, 030000032

### 100-Year Flood Risk Summary

Population at risk 405 # of structures 2 Critical facilities 0

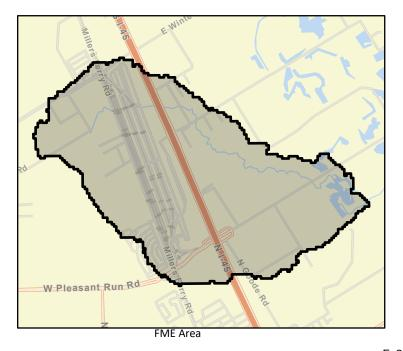
Flood risk type: Riverine? Yes Coastal? No Local? No Playa? No Other? No

Farm/Ranch land impacted (acres) 57 Roadway(s) impacted (length) 1

Number of low water crossings 7 Historical road closures -

### **Estimated Cost and Funding Availability**

Total Cost \$250,000 Amount of Available Funding 25,000 Federal funding availability Yes





Title Stream 4A4 at IH 45



ID# 031000314

Sponsor (name of entity, not person) 03002562

RFPG recommend? Yes Reason for Recommendation

Action aligns with goals and meets TWDB guidance

### **Study Details**

Study type Project Planning

Study description Evaluate bridge improvements for IH 45 over Stream 4A4

New Hydrologic or Hydraulic model? Yes Emergency Need? No Existing/Anticipated models in near term? Yes

County Dallas Watershed HUC# (if known) 120301050203

Drainage area (Square miles, est.) 3 Goal(s) 03000007, 03000008, 03000009, 03000010, 030000031, 030000032

### 100-Year Flood Risk Summary

Population at risk 405 # of structures 2 Critical facilities 0

Flood risk type: Riverine? Yes Coastal? No Local? No Playa? No Other? No

Farm/Ranch land impacted (acres) 57 Roadway(s) impacted (length) 1

Number of low water crossings 7 Historical road closures -

### **Estimated Cost and Funding Availability**

Total Cost \$250,000 Amount of Available Funding 25,000 Federal funding availability Yes

