Volumetric and Sedimentation Survey of POSSUM KINGDOM LAKE

June – December 2016 Survey



February 2018

Texas Water Development Board

Kathleen Jackson, Board Member | Peter Lake, Board Member

Jeff Walker, Executive Administrator

Prepared for:

Brazos River Authority

With Support Provided by:

U.S. Army Corps of Engineers, Fort Worth District

Authorization for use or reproduction of any original material contained in this publication, i.e. not obtained from other sources, is freely granted. The Texas Water Development Board would appreciate acknowledgement.

This report was prepared by staff of the Surface Water Division:

Nathan Leber, Manager Holly Holmquist Khan Iqbal

Published and distributed by the



P.O. Box 13231, 1700 N. Congress Ave. Austin, TX 78711-3231, www.twdb.texas.gov Phone (512) 463-7847, Fax (512) 475-2053

Executive summary

In June 2016, the Texas Water Development Board (TWDB) entered into an agreement with the U.S. Army Corps of Engineers, Fort Worth District, to perform a volumetric and sedimentation survey of Possum Kingdom Lake (Palo Pinto County, Texas). The Brazos River Authority provided 50 percent of the funding for this survey, while the U.S. Army Corps of Engineers, Fort Worth District, provided the remaining 50 percent of the funding through their Planning Assistance to States Program. Surveying was performed using a multi-frequency (208 kHz, 50 kHz, and 24 kHz), sub-bottom profiling depth sounder. In addition, sediment core samples were collected in select locations and correlated with the multi-frequency depth sounder signal returns to estimate sediment accumulation thicknesses and sedimentation rates.

Morris Sheppard Dam and Possum Kingdom Lake are located on the Brazos River, approximately 18 miles southeast of Graham, in Palo Pinto County, Texas. The normal operating level of Possum Kingdom Lake is 999.0 feet above mean sea level (NGVD29). The TWDB collected bathymetric data for Possum Kingdom Lake between June 21, 2016, and December 21, 2016, while daily average water surface elevations measured between 998.70 and 999.21 feet above mean sea level (NGVD29).

The 2016 TWDB volumetric survey indicates that Possum Kingdom Lake has a total reservoir capacity of 538,139 acre-feet and encompasses 17,914 acres at the normal operating level (999.0 feet above mean sea level, NGVD29). The 2016 TWDB volumetric survey indicates that Possum Kingdom Lake has a total reservoir capacity of 556,340 acre-feet and encompasses 18,568 acres at top of gates elevation 1,000.0 feet. Previous capacity estimates, at elevation 1,000.0 feet, include the original design estimate of 729,985 acre-feet and two TWDB surveys in 1994 and 2005. The 1994 and 2005 TWDB surveys were re-evaluated using current processing procedures resulting in updated capacity estimates of 566,291 acre-feet and 558,489 acre-feet, respectively, at elevation 1,000.0 feet.

The 2016 TWDB sedimentation survey of Possum Kingdom Lake identified 48,149 acre feet of sediment in the reservoir below elevation 1,000.0 feet. However, the change in capacity between the original design estimate and the current capacity estimate suggests 120,000-130,000 acre-feet of sediment deposits were unidentified in the 2016 TWDB survey. Comparison of original range line data indicates much of this unidentified sediment is likely in the area upstream of Costello Island.

Evaluation of historical records indicates the rate of sedimentation occurring in Possum Kingdom Lake has been decreasing over time with a significant shift in the rate of sedimentation occurring in Possum Kingdom Lake around the time of a 1974 URS/Forrest and Cotton survey. Comparison of surveys between the original design estimate and 1974 indicate an average loss of capacity of 5,987 acre-feet per year, while comparison of surveys between 1974 and 2016 indicate an average loss of capacity of 272 acre-feet per year. The 2016 TWDB sedimentation survey indicates the distribution of sedimentation is consistent with that described by Jones and Rogers in 1949 and accumulation is mostly confined to the submerged river channels. The TWDB recommends a detailed analysis of sediment deposits in the areas upstream of Costello Island using augured-coring techniques, as well as a volumetric survey in 10 years or after a major flood event.

Table of Contents

	om Lake general information	
Volumetric an	d sedimentation survey of Possum Kingdom Lake	3
TWDB bathy	metric and sedimentation data collection	4
Data processir	ng	6
Model bound	lary	(
	points	
	Irregular Network model	
Spatial interp	polation of reservoir bathymetry	8
Area, volume	e, and contour calculation	11
Analysis of s	ediment data from Possum Kingdom Lake	14
Survey results		23
Volumetric s	urvey	23
Sedimentation	n survey	24
Analysis of his	torical records	28
Photos and C	Contours	28
Range line co	omparison	32
Impediments	to sedimentation identification	32
Recommendat	ions	33
TWDB contac	t information	33
References		34
	List of Tables	
Table 1:	Pertinent data for Morris Sheppard Dam and Possum Kingdom Lake	
Table 2:	Sediment core sample analysis data for Possum Kingdom Lake	
Table 3:	Current and previous survey capacity and surface area estimates	
Table 4:	Average annual capacity loss comparisons for Possum Kingdom Lake	
Table 5:	Capacity loss trends for Possum Kingdom Lake	
	List of Figures	
Figure 1:	Location map of Possum Kingdom Lake	
Figure 2:	2016 TWDB Possum Kingdom Lake survey data	
Figure 3:	Anisotropic spatial interpolation of Possum Kingdom Lake	
Figure 4:	Elevation relief map	
Figure 5:	Depth ranges map	
Figure 6:	5-foot contour map	
Figure 7:	Sediment core sample PK-6 from Possum Kingdom Lake	
Figure 8:	Comparison of sediment core PK-6 with acoustic signal returns	
Figure 9:	Cross-section of data collected during 2016 survey	
Figure 10:	Sediment thicknesses throughout Possum Kingdom Lake	
Figure 11:	Plot of total capacity estimates at elevation 1,000.0 feet	
Figure 12:	Plot of average annual capacity loss rates	
Figure 13:	Plot of capacity loss rates before and after 1974	
Figure 14:	Comparison of surveyed pre-impoundment surface with historical contour	
Figure 15:	Comparison of surveyed pre-impoundment surface with 1953 aerial photo	
Figure 16:	Comparison of surveyed pre-impoundment surface with 1958 aerial photo)

Appendices

Appendix A: Possum Kingdom Lake 1994 re-calculated elevation-capacity table Possum Kingdom Lake 1994 re-calculated elevation-area table **Appendix B: Appendix C:** Possum Kingdom Lake 1994 re-calculated capacity curve Appendix D: Possum Kingdom Lake 1994 re-calculated area curve **Appendix E:** Possum Kingdom Lake 2005 re-calculated elevation-capacity table Appendix F: Possum Kingdom Lake 2005 re-calculated elevation-area table **Appendix G:** Possum Kingdom Lake 2005 re-calculated capacity curve Appendix H: Possum Kingdom Lake 2005 re-calculated area curve Appendix I: Possum Kingdom Lake 2016 elevation-capacity table Appendix J: Possum Kingdom Lake 2016 elevation-area table Appendix K: Possum Kingdom Lake 2016 capacity curve Appendix L: Possum Kingdom Lake 2016 area curve

Note: References to brand names throughout this report do not imply endorsement by the Texas Water Development Board

Introduction

The Hydrographic Survey Program of the Texas Water Development Board (TWDB) was authorized by the 72nd Texas State Legislature in 1991. Texas Water Code Section 15.804 authorizes the TWDB to perform surveys to determine reservoir storage capacity, sedimentation levels, rates of sedimentation, and projected water supply availability.

In June 2016, the TWDB entered into an agreement with the U.S. Army Corps of Engineers, Fort Worth District, to perform a volumetric and sedimentation survey of Possum Kingdom Lake. The Brazos River Authority provided 50 percent of the funding for this survey, while the U.S. Army Corps of Engineers, Fort Worth District, provided the remaining 50 percent of the funding through their Planning Assistance to States Program (Texas Water Development Board, 2016a). This report provides an overview of the survey methods, analysis techniques, and associated results. Also included are the following contract deliverables: (1) a shaded relief plot of the reservoir bottom (Figure 4), (2) a bottom contour map (Figure 6), (3) an estimate of sediment accumulation and location (Figure 10), and (4) an elevation-area-capacity table of the reservoir acceptable to the Texas Commission on Environmental Quality (Appendices I and J).

Possum Kingdom Lake general information

Morris Sheppard Dam and Possum Kingdom Lake are located on the Brazos River, approximately 18 miles southeast of Graham, in Palo Pinto County, Texas (Figure 1). Construction of the dam began on May 29, 1938. The dam was completed and deliberate impoundment began on March 21, 1941 (Texas Water Development Board, 1973). Possum Kingdom Lake is owned and operated by the Brazos River Authority. Possum Kingdom Lake is primarily a water supply reservoir and is a part of the Brazos River Authority's water supply system that includes eleven reservoirs throughout the Brazos River Basin (Brazos River Authority, 2017a). Although originally constructed with hydroelectric capabilities, the generating facility is no longer in use (Brazos River Authority, 2017b). Additional pertinent data about Possum Kingdom Dam and Possum Kingdom Lake can be found in Table 1.

Water rights for Possum Kingdom Lake have been appropriated to the Brazos River Authority through Certificate of Adjudication No. 12-5155 and Amendment to Certificate

of Adjudication No. 12-5155A. The complete certificates are on file in the Information Resources Division of the Texas Commission on Environmental Quality.

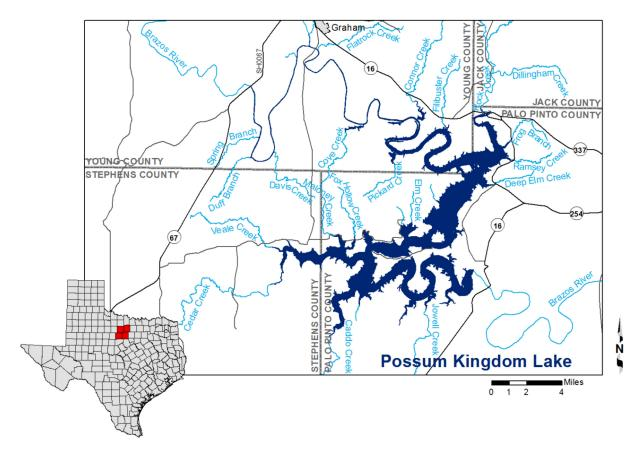


Figure 1. Location map of Possum Kingdom Lake.

Table 1. Pertinent data for Morris Sheppard Dam and Possum Kingdom Lake.

Owner

Brazos River Authority

Design Engineer

Ambursen Engineering Corporation

Location of dam

On the Brazos River in Palo Pinto County, 18 miles southeast of Graham, Texas

Drainage area

22,550 square miles, of which 9,240 is probably noncontributing

Dam

Ambursen-type, buttress with flat-slab deck and earthen dike Type

Length 2,740 feet Height 189 feet Top width 14.8 feet

Spillway

Gate-controlled ogee weir Type

Control 9 roof-weir gates, each 73.66 by 13 feet

987.0 feet above mean sea level Crest elevation

Outlet Works

1 conduit, 54-inch diameter Type

Control

Invert 874.8 feet above mean sea level

Reservoir data (Based on 2016 TWDB survey)

Feature	Elevation (feet NGVD29 ^a)	Capacity (acre-feet)	Area (acres)	
Top of dam	1,024.0	N/A	N/A	
Top of gates	1,000.0	556,340	18,568	
Normal operating level	999.0	538,139	17,914	
Spillway crest	987.0	362,155	11,818	
Invert of penstock	911.5	4,459	723	
Invert of 54-inch outlet/ dead pool	874.8	0	0	
Usable conservation storage ^b	_	538,139		

Volumetric and sedimentation survey of Possum Kingdom Lake

Datum

The vertical datum used during this survey is the National Geodetic Vertical Datum 1929 (NGVD29). This datum also is utilized by the United States Geological Survey (USGS) for the reservoir elevation gages USGS 08088500 Possum Kingdom Lk nr Graford, TX (U.S. Geological Survey, 2017a), USGS 08088440 Possum Kingdom Lk at Sandy Beach nr Graford, TX (U.S. Geological Survey, 2017b), and USGS 08088435Possum Kingdom Lk abv McGinnis Pt nr Graford, TX (U.S. Geological Survey, 2017c). Elevations herein are reported in feet relative to the NGVD29 datum. Volume and area calculations in this report are referenced to water levels provided by the USGS gages. The horizontal datum used for

Source: (Texas Water Development Board, 1973)

^a NGVD29 = National Geodetic Vertical Datum 1929

^b Usable conservation storage equals total capacity at conservation pool elevation minus dead pool capacity. Dead pool refers to water that cannot be drained by gravity through a dam's outlet works.

this report is North American Datum 1983 (NAD83), and the horizontal coordinate system is State Plane Texas North Central Zone (feet).

TWDB bathymetric and sedimentation data collection

The TWDB collected bathymetric data for Possum Kingdom Lake between June 21, 2016 and December 21, 2016, while daily average water surface elevations measured between 998.70 and 999.21 feet above mean sea level. For data collection, the TWDB used a Specialty Devices, Inc. (SDI), single-beam, multi-frequency (208 kHz, 50 kHz, and 24 kHz) sub-bottom profiling depth sounder integrated with differential global positioning system (DGPS) equipment. Data was collected along pre-planned survey lines oriented perpendicular to the assumed location of the original river channels and spaced approximately 500 feet apart. Many of the same survey lines also were used by the TWDB during the 1994 and 2005 surveys. The depth sounder was calibrated daily using a velocity profiler to measure the speed of sound in the water column and a weighted tape or stadia rod for depth reading verification. Figure 2 shows the data collection locations for the 2016 TWDB survey.

All sounding data was collected and reviewed before sediment core sampling sites were selected. Sediment core samples were collected at regularly spaced intervals within the reservoir or at locations where interpretation of the acoustic display would be difficult without site-specific sediment core data. After analyzing the sounding data, the TWDB selected eight locations to collect sediment core samples (Figure 2). The sediment core samples were collected on May 24, 2017, with a custom-coring boat and an SDI VibeCore system.

Sediment cores are collected in 3-inch diameter aluminum tubes. Analysis of the acoustic data collected during the bathymetric survey assists in determining the depth of penetration the tube must be driven during sediment sampling. The goal is to collect a sediment core sample extending from the current reservoir-bottom surface, through the accumulated sediment, and into the pre-impoundment surface. After retrieving the sample, a stadia rod is inserted into the top of the aluminum tubes to assist in locating the top of the sediment in the tube. This identifies the location of the layer corresponding to the current reservoir-bottom surface. The aluminum tube is cut to this level, capped, and transported back to TWDB headquarters for further analysis. During this time, some settling of the upper layer can occur.

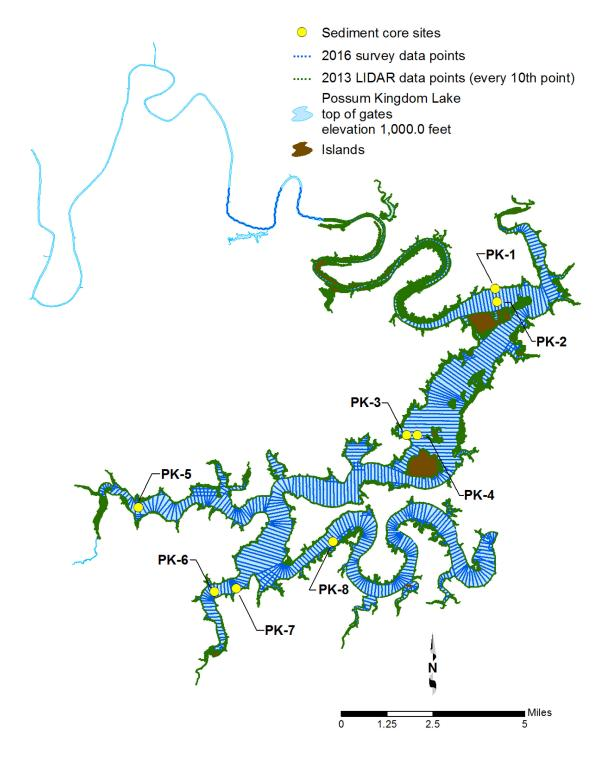


Figure 2. 2016 TWDB Possum Kingdom Lake survey data (*blue dots*) and sediment coring locations (*yellow circles*), and 2013 LIDAR data (*green dots*) between elevations 989.95 and 1,000.00 feet.

Data processing

Model boundary

The reservoir's model boundary was generated from Light Detection and Ranging (LIDAR) Data available from the Texas Natural Resource Information System (Texas Natural Resources Information System, 2017a). LIDAR data was collected between February 8 and February 12, 2013, while daily average water surface elevation of the reservoir measured between 989.95 and 999.00 feet above mean sea level as measured by the reservoir elevation gages USGS 08088500 Possum Kingdom Lk nr Graford, TX. According to the associated metadata, the LIDAR data has a tested consolidated vertical accuracy of 0.228 meters at the 95th percentile in all land cover categories combined and a horizontal accuracy of 1 meter. To generate the boundary, LIDAR data with a classification equal to 2, or ground, was imported into an Environmental Systems Research Institute's ArcGIS file geodatabase from .las files. A topographical model of the data was generated and converted to a raster using a cell size of 2.0 meters by 2.0 meters. The horizontal datum of the LIDAR data is Universal Transverse Mercator (UTM) North American Datum 1983 (NAD83; meters) Zone 14, and the vertical datum is North American Vertical Datum 1988 (NAVD88: meters). Therefore, a contour of 304.881 meters NAVD88, equivalent to 1,000.0 feet NGVD29, was extracted from the raster. The vertical datum transformation offset for the conversion from NAVD88 to NGVD29 was determined by applying the National Oceanic and Atmospheric Administration National Geodetic Survey's NADCON software (National Geodetic Survey, 2017a) and VERTCON software (National Geodetic Survey, 2017b) to a single reference point in the vicinity of the survey, the reservoir elevation gage USGS 08088435Possum Kingdom Lk abv McGinnis Pt nr Graford, TX Latitude 32°56'09"N, Longitude 98°25'42"W NAD27. Horizontal coordinate transformations to NAD83 State Plane Texas North Central Zone (feet) coordinates were done using the ArcGIS Project tool. Additional editing of the 1,000.0-foot contour was necessary to close the contour across the top of the dam and remove other artifacts. Where LIDAR data was insufficient to generate a proper contour and in the upper reaches that lacked LIDAR coverage, the boundary was digitized from aerial photographs, also known as digital orthophoto guarter-quadrangle images (DOOOs), taken on July 18, July 19, and August 3, 2010, while the daily average water surface elevation measured 998.43, 998.64, and 999.10, respectively, as measured at the reservoir elevation gage USGS 08088500 Possum Kingdom Lk nr Graford, TX. According to metadata associated with the 2010

DOQQs, the photographs have a resolution or ground sample distance of 1.0-meters and a horizontal accuracy within ± 6 meters to true ground (U.S. Department of Agriculture, 2016). The DOQQs are available at the Texas Natural Resources Information System (Texas Natural Resources Information System, 2017b).

LIDAR data points

To model the reservoir between conservation pool elevation and top of gates elevation, or model boundary elevation, the .las files were converted to text files with x, y, and z values. To reduce computational burden, the LIDAR data was filtered to include only every 10th point and only data points within the reservoir boundary (Figure 2). The LIDAR data points have a nominal point spacing no greater than two points per 1 square meter; therefore, using a thinned point dataset did not significantly affect the modeled topography of the coverage area. No further interpolation of the data in the areas of LIDAR coverage was necessary. After the points were clipped to within the boundary, the shapefile was projected to NAD83 State Plane Texas North Central Zone (feet). New attribute fields were added to first convert the elevations from meters NAVD88 to meters NGVD29 by subtracting the VERTCON conversion offset of 0.081 meters, then to feet NGVD29 for compatibility with the bathymetric survey data.

While most of the overlapping LIDAR data and TWDB survey data were in agreement, some inconsistencies were found. In these areas, any LIDAR data that did not correlate well with TWDB survey data was removed from the model.

Triangulated Irregular Network model

Following completion of data collection, the raw data files collected by the TWDB were edited to remove data anomalies. The reservoir's current bottom surface is automatically determined by the data acquisition software. DepthPic© software, developed by SDI, Inc., was used to display, interpret, and edit the multi-frequency data by manually removing data anomalies in the current bottom surface and manually digitizing the reservoir-bottom surface at the time of initial impoundment (*i.e.* pre-impoundment surface). For further analysis, HydroTools, software developed by TWDB staff, was used to merge all the data into a single file including the current reservoir-bottom surface, pre-impoundment surface, and sediment thickness at each sounding location. The water surface elevation at the time of each sounding was used to convert each sounding depth to a corresponding reservoir-bottom elevation. This survey point dataset was then

preconditioned by inserting a uniform grid of artificial survey points between the actual survey lines. Bathymetric elevations at these artificial points were determined using an anisotropic spatial interpolation algorithm described in the next section. This technique creates a high resolution, uniform grid of interpolated bathymetric elevation points throughout a majority of the reservoir (McEwen and others, 2011a). Finally, the point file resulting from spatial interpolation is used in conjunction with sounding and boundary data to create volumetric and sediment Triangulated Irregular Network (TIN) models utilizing the 3D Analyst Extension of ArcGIS. The 3D Analyst algorithm uses Delaunay's criteria for triangulation to create a grid composed of triangles from non-uniformly spaced points, including the boundary vertices (Environmental Systems Research Institute, 1995).

Spatial interpolation of reservoir bathymetry

Isotropic spatial interpolation techniques such as the Delaunay triangulation used by the 3D Analyst extension of ArcGIS are, in many instances, unable to suitably interpolate bathymetry between survey lines common to reservoir surveys. Reservoirs and stream channels are anisotropic morphological features where bathymetry at any particular location is more similar to upstream and downstream locations than to transverse locations. Interpolation schemes that do not consider this anisotropy lead to the creation of several types of artifacts in the final representation of the reservoir bottom surface and hence to errors in volume. These include artificially-curved contour lines extending into the reservoir where the reservoir walls are steep or the reservoir is relatively narrow, intermittent representation of submerged stream channel connectivity, and oscillations of contour lines in between survey lines. These artifacts reduce the accuracy of the resulting volumetric and sediment TIN models in areas between actual survey data.

To improve the accuracy of bathymetric representation between survey lines, the TWDB developed various anisotropic spatial interpolation techniques. Generally, the directionality of interpolation at different locations of a reservoir can be determined from external data sources. A basic assumption is that the reservoir profile in the vicinity of a particular location has upstream and downstream similarity. In addition, the sinuosity and directionality of submerged stream channels can be determined by directly examining the survey data, or more robustly by examining scanned USGS 7.5 minute quadrangle maps (known as digital raster graphics), hypsography files (the vector format of USGS 7.5 minute quadrangle map contours), and historical aerial photographs, when available. Using

the survey data, polygons are created to partition the reservoir into segments with centerlines defining directionality of interpolation within each segment. For surveys with similar spatial coverage, these interpolation definition files are, in principle, independent of the survey data and could be applied to past and future survey data of the same reservoir. In practice, however, minor revisions of the interpolation definition files may be needed to account for differences in spatial coverage and boundary conditions between surveys. Using the interpolation definition files and survey data, the current reservoir-bottom elevation, pre-impoundment elevation, and sediment thickness are calculated for each point in the high resolution uniform grid of artificial survey points. The reservoir boundary, artificial survey points grid, and survey data points are used to create volumetric and sediment TIN models representing reservoir bathymetry and sediment accumulation throughout the reservoir. Specific details of this interpolation technique can be found in the HydroTools manual (McEwen and others, 2011a) and in McEwen and others (2011b).

In areas inaccessible to survey data collection, such as small coves and shallow upstream areas of the reservoir, linear interpolation is used for volumetric and sediment accumulation estimations. Linear interpolation follows a line linking the survey points file to the lake boundary file (McEwen and others, 2011a). Without linearly interpolated data, the TIN model builds flat triangles. A flat triangle is defined as a triangle where all three vertices are equal in elevation, generally the elevation of the reservoir boundary. Reducing flat triangles by applying linear interpolation improves the elevation-capacity and elevation-area calculations, although it is not always possible to remove all flat triangles.

Figure 3 illustrates typical results from application of the anisotropic interpolation and linear interpolation techniques to Possum Kingdom Lake. In Figure 3A, deeper channels and steep slopes indicated by surveyed cross-sections are not continuously represented in areas between survey cross-sections. This is an artifact of the TIN generation routine rather than an accurate representation of the physical bathymetric surface. Inclusion of interpolation points in creation of the volumetric TIN model, represented in Figure 3B, directs Delaunay triangulation to better represent the reservoir bathymetry between survey cross-sections. The bathymetry shown in Figure 3C was used in computing reservoir elevation-capacity (Appendix I) and elevation-area (Appendix J) tables.

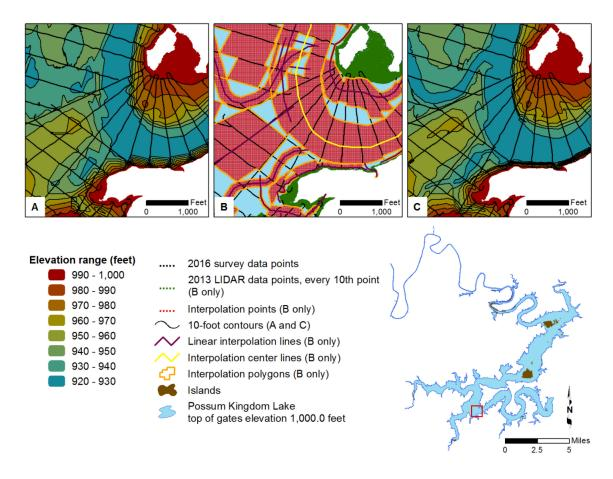


Figure 3. Anisotropic spatial interpolation and linear interpolation of Possum Kingdom Lake sounding data; A) bathymetric contours without interpolated points, B) sounding points (black) and interpolated points (red), C) bathymetric contours with interpolated points.

To properly compare results from previous TWDB surveys of Possum Kingdom Lake, the TWDB applied anisotropic spatial interpolation to the survey data collected in 1994 and 2005 using the same interpolation definition file as was used for the 2016 survey, with minor edits to account for differences in data coverage and boundary conditions.

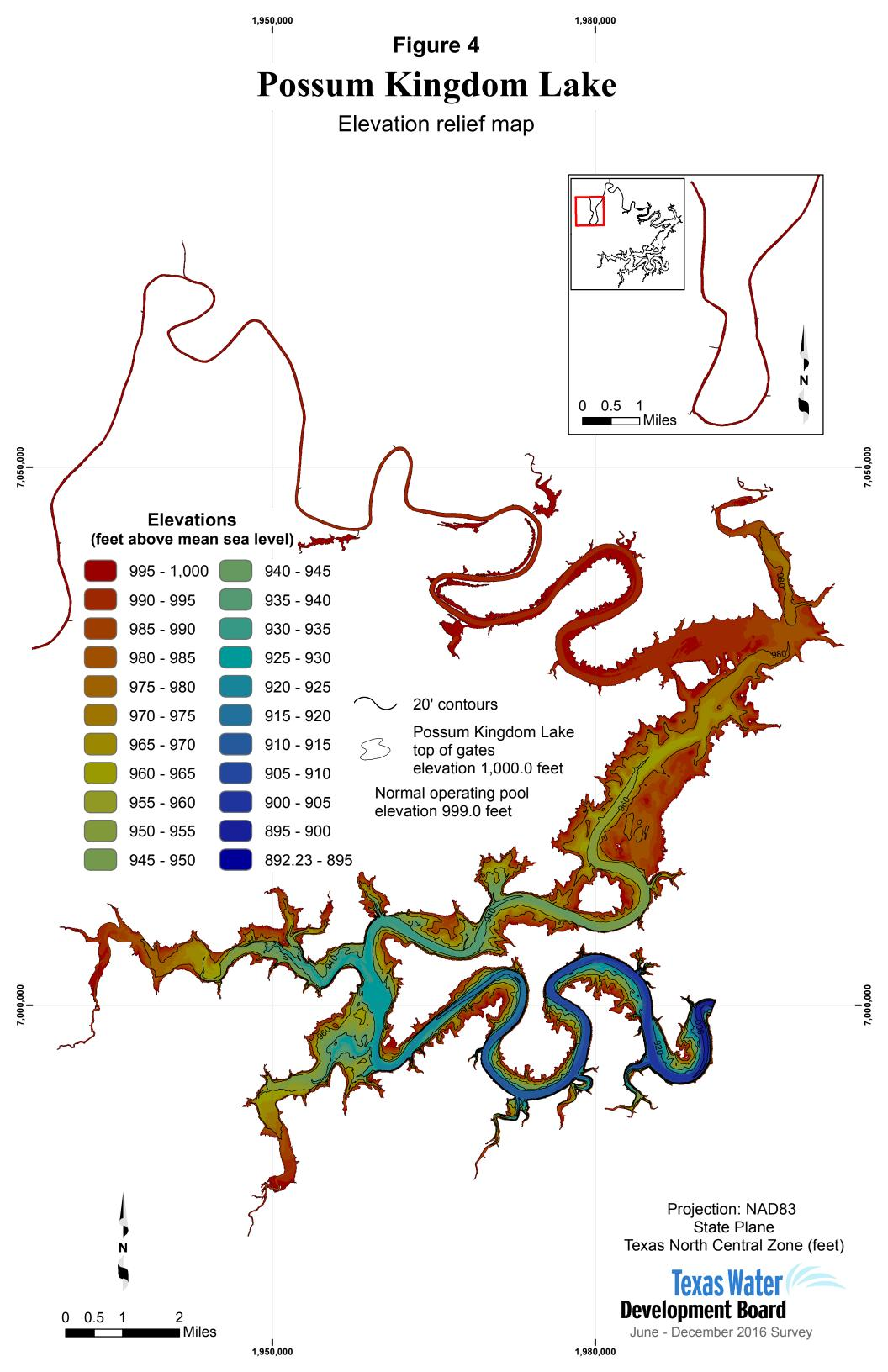
The original 1994 survey boundary was digitized from the 1,000.0 foot contour from 7.5 minute USGS quadrangle maps: Fortune Bend, Texas, (Provisional Edition) 1984; Costello Island, TX, (Provisional) 1984; Cove Creek, TX, 1967 (Photorevised 1981); Brad, TX, 1967 (Photorevised 1979); Ross Mountain, TX, 1967 (Photorevised 1981); and Graham, TX, (Photorevised 1981), with a stated accuracy of ± ½ the contour interval (U.S. Bureau of the Budget, 1947). However, the 1994 survey was recalculated using the 2005 survey boundary. The 2005 survey boundary was digitized from aerial photographs taken on January 23, January 27, and January 30, 1995, while the daily average water surface elevation of the reservoir measured 997.34 feet, 997.30 feet, and 997.19 feet above mean sea level, respectively. The boundary was assigned an elevation of 1,000.0 feet for

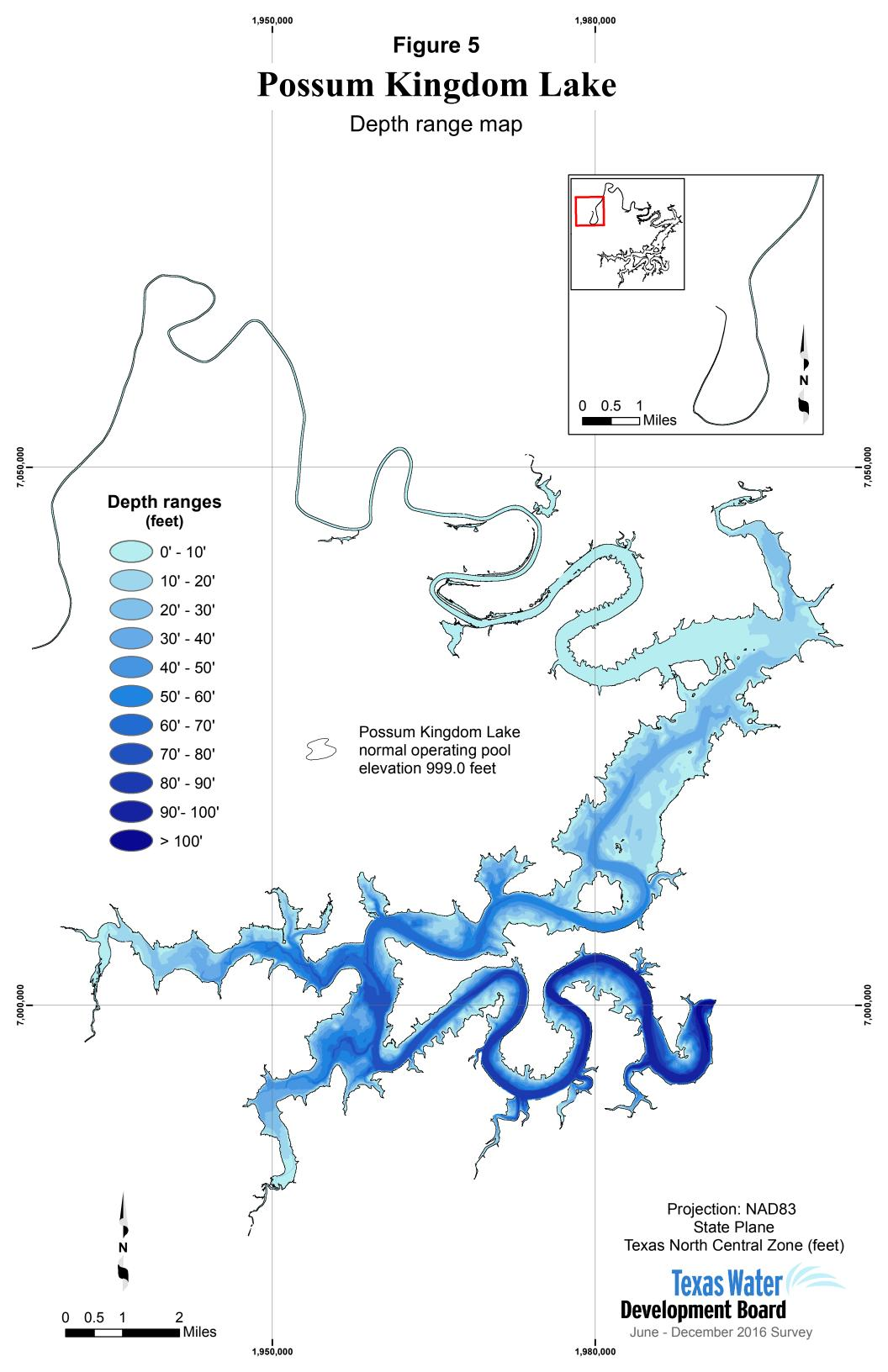
modeling purposes. According to the associated metadata, the 1995-1996 DOQQs have a resolution of 1-meter, with a horizontal positional accuracy that meets the National Map Accuracy Standards (NMAS) for 1:12.000-scale products. Additionally, survey data points with anomalous elevations from both surveys were removed from the new models. While linear interpolation was used to estimate the topography in areas without data, flat triangles led to anomalous area and volume calculations at the boundary elevation of 1,000.0 feet. Therefore, areas between 996.2 feet and 1,000.0 feet were linearly interpolated between the computed values, and volumes above 996.2 feet were calculated based on the corrected areas for the 1994 survey and areas between 997.2 feet and 1,000.0 feet were linearly interpolated between the computed values, and volumes above 997.2 feet were calculated based on the corrected areas for the 2005 survey (Texas Water Development Board, 2016b). The 1994 re-calculated elevation-capacity table and elevation-area table are presented in Appendices A and B, respectively. The re-calculated capacity curve is presented in Appendix C, and the re-calculated area curve is presented in Appendix D. The 2005 re-calculated elevation-capacity table and elevation-area table are presented in Appendices E and F, respectively. The re-calculated capacity curve is presented in Appendix G, and the re-calculated area curve is presented in Appendix H.

Area, volume, and contour calculation

Using ArcInfo software and the volumetric TIN model, volumes and areas were computed for the entire reservoir at 0.1-foot intervals, from 892.2 to 1,000 feet. The elevation-capacity table and elevation-area table, based on the 2016 survey and analysis, are presented in Appendices I and J, respectively. The capacity curve is presented in Appendix K, and the area curve is presented in Appendix L.

The volumetric TIN model was converted to a raster representation using a cell size of 2 feet by 2 feet. The raster data then was used to produce three figures: (1) an elevation relief map representing the topography of the reservoir bottom (Figure 4); (2) a depth range map showing shaded depth ranges for Possum Kingdom Lake (Figure 5); and, (3) a 5-foot contour map (Figure 6).





Analysis of sediment data from Possum Kingdom Lake

Sedimentation in Possum Kingdom Lake was determined by analyzing the acoustic signal returns of all three depth sounder frequencies in the DepthPic© software. While the 208 kHz signal is used to determine the current bathymetric surface, all three frequencies, 208 kHz, 50 kHz, and 24 kHz, are analyzed to determine the reservoir bathymetric surface at the time of initial impoundment, *i.e.*, pre-impoundment surface. Sediment core samples collected in the reservoir are correlated with the acoustic signals in each frequency to assist in identifying the pre-impoundment surface. The difference between the current surface bathymetry and the pre-impoundment surface bathymetry yields a sediment thickness value at each sounding location.

Analysis of the sediment core samples was conducted at TWDB headquarters in Austin. Each sample was split longitudinally and analyzed to identify the location of the pre-impoundment surface. The pre-impoundment surface is identified within the sediment core sample by one or more of the following methods: (1) a visual examination of the sediment core for terrestrial materials, such as leaf litter, tree bark, twigs, intact roots, *etc.*, concentrations of which tend to occur on or just below the pre-impoundment surface; (2) changes in texture from well sorted, relatively fine-grained sediment to poorly sorted mixtures of coarse and fine-grained materials; and, (3) variations in the physical properties of the sediment, particularly sediment water content and penetration resistance with depth (Van Metre and others, 2004). Total sample length, post impoundment sediment thickness, and pre-impoundment thickness were recorded. Physical characteristics of the sediment core, such as Munsell soil color, texture, relative water content, and presence of organic materials also were recorded (Table 2).

Table 2. Sediment core sample analysis data for Possum Kingdom Lake.

Sediment core sample	Easting ^a (feet)	Northing ^a (feet)	Total core sample/ post-impoundment sediment		Sediment core description						
					0.0–1.0" water and fluff	N/A					
					1.0–4.0" high water content, silt, small chunks of clay (<0.2" diameter)	7.5YR 4/2 brown					
PK-1	1990854.12	7035558.23	43.25"/N/A	post-impoundment	4.0–12.5" significant decrease in water content, color and soil type change, clay, very dense at upper boundary, water content increasing with depth	7.5YR 4/4 brown					
					12.5–43.25" high water content, silt loam or silty clay loam	7.5YR 4/4 brown with layers of 7.5YR 4/2 brown					
					0.0–0.2" very dark thin layer, high water content, silt	7.5YR 2.5/1 black					
DIV A	100115602	7033720.81	720.81 18.25"/N/A	20.81 18.25"/N/A			post-impoundment	post-impoundment	post-impoundment	0.2–12.75" very similar to bottom layer of PK-1, silt loam or silty clay loam, high water content	7.5YR 4/4 brown with streaks (<30%) of 7.5YR 4/2 brown
PK-2	PK-2 1991156.93 7033720.81 18.25"/N/				post-impoundment (likely false pre-	12.75–13.75" very well-defined transition, significant drop in water content, clay, with organics (leaf litter, very small pieces), material not smooth, creates ribbons when worked	7.5YR 4/4 brown				
			impoundment)		13.75–18.25" extremely dense, clay, low water content, smooth texture	7.5YR 4/4 brown					
		78104.90 7014488.07 68.0"/57.0"			0–2.0" water and fluff	N/A					
				2.0–28.25" silt loam, high water content, similar to post-impoundment layers in PK-1 and PK-2	7.5YR 4/2 with streaks of 7.5YR 4/3 brown and 7.5YR 4/4 brown						
PK-3	1978104.90		68.0"/57.0"	post-impoundment	post-impoundment	post-impoundment	28.25–43.25" texture similar to above layer, color change to darker hue, silt loam	7.5YR 3/1 very dark gray			
					43.25–57.0" high water content, similar texture as above 2 layers, colors mottled, silt loam	7.5YR 3/1 very dark gray, 7.5YR 4/4 brown, and 7.5YR 2.5/1 black					
				pre-impoundment	57.0–68.0" significant texture and color change, much more dense than above layer, increased sand content, loam or sandy clay loam	10YR 4/1 dark gray					

^a Coordinates are based on NAD83 State Plane Texas North Central System (feet)

Table 2. Sediment core sample analysis data for Possum Kingdom Lake (continued).

Sediment core sample	Easting ^a (feet)	Northing ^a (feet)	Total core sample/ post-impoundment sediment		Sediment core description	Munsell soil color								
					0–2.0" water and fluff	N/A								
					2.0-6.5" high water content, silt	7.5YR 3/1 very dark gray								
					6.5–33.0" high water content, silt loam	7.5YR 4/2 brown mottled 50% with 7.5YR 4/1 brown								
DIZ 4	1070/04 01	7014402.57	120 02 01/4		33.0–45.0" same as above, high water content, silt loam, homogeneous color	10YR 4/2 dark grayish brown								
PK-4	1979684.01 7014482.57 120.0"/N/A post-impo	7014482.57	120.0"/N/A	post-impoundment	45.0–75.0" same texture as above, high water content, silt loam	7.5YR 4/2 brown mottled 50% with 7.5YR 4/1 brown								
													75.0–89.5" same texture as above 3 layers, high water content, silt loam	5YR 4/3 reddish brown
					89.5–111.5" same texture as above, high water content, silt loam	5YR 4/5 mottled 50% with 7.5YR 2.5/1 black								
					111.5–120.0" same texture as above, high water content, silt loam, color same as layer at 75-89.5"	5YR 4/3 reddish brown								
PK-5	1939529.72	7004085.28	70.0"/N/A	post-impoundment	post-impoundment 0–70.0" homogeneous core, very dark, silt, silt loam, high water content									
DV (1050457.27	C001042 11	26.02/27.52	post-impoundment	0–27.5" high water content, silt	50% mottling 7.5YR 2.5/1 black with 10YR 4/1 dark gray								
PK-6	1930436.26	1950456.26 6991942.11 36.0"/27.5"		pre-impoundment	27.5–36.0" significant texture and color change, much more dense than above layer, small roots and rocks throughout, increased sand content, loam or sandy clay loam	10YR 4/1 dark gray								
				post-impoundment	0–33.0" high water content, very dark, silt	2.5Y 3/1 very dark gray mottled 25% with 10YR 4/1 dark gray								
PK-7	PK-7 1953569.63 6992400.9		48.0"/33.0"	pre-impoundment	33.0–48.0" similar to PK-6 27.5-36.0" layer, significant texture change, sandy clay loam or loam, roots and small pebbles throughout, much lower water content, much more dense	10YR 4/1 dark gray								

^a Coordinates are based on NAD83 State Plane Texas North Central System (feet)

Table 2. Sediment core sample analysis data for Possum Kingdom Lake (continued).

Sediment core sample	Easting ^a (feet)	Northing ^a (feet)	Total core sample/ post-impoundment sediment		Munsell soil color				
					0.0–0.5" loamy sand, high water content, dense	10YR 4/2 dark grayish brown			
PK-8	10/7520 07 (000175 (/	25 252/2 02	post-impoundment	0.5–1.5" loamy sand, small pebbles (<0.2" diameter) throughout, darker than above layer	2.5Y 4/1 dark gray				
PK-6	1967529.97	6999175.66	25.25"/3.0"	23.23 /3.0	23.23 /3.0	23.23 73.0		1.5–3.0" color change, small pebbles present in lower quantities than above layer	2.5Y 5/1 gray
				pre-impoundment	3.0–25.25" transition to clay, significant color, texture, water content drop, small pebbles throughout	5YR 3/2 dark reddish brown			

^a Coordinates are based on NAD83 State Plane Texas North Central System (feet)

A photograph of sediment core PK-6 (for location, refer to Figure 2) is shown in Figure 7 and is representative of sediment cores sampled from Possum Kingdom Lake. The base of the sample is denoted by the blue line. The pre-impoundment boundary (right most yellow line) was evident within this sediment core sample at 27.5 inches and identified by the change in color, texture, moisture, porosity, and structure. Identification of the pre-impoundment surface for the other three sediment cores followed a similar procedure.




Figure 7. Sediment core PK-6 from Possum Kingdom Lake. Post-impoundment sediment layers occur in the top 27.5 inches of this sediment core (identified by the yellow box). Pre-impoundment sediment layers were identified and are defined by the blue box.

Figures 8 and 9 illustrate how measurements from sediment core samples are used with sonar data to help identify the post- and pre-impoundment layers in the acoustic signal. Figure 8 compares sediment core sample PK-6 with the acoustic signals for each frequency combined (8A, 8A'), and the individual frequencies: 208 kHz (8B, 8B'), and 50 kHz (8C, 8C'). Within DepthPic©, the current bathymetric surface is automatically determined based on signal returns from the 208 kHz transducer as represented by the top black line in Figure 8A' and red line in Figures 8B' and 8C'. The pre-impoundment surface is identified by comparing boundaries observed in the 208 kHz, 50 kHz, and 24 kHz signals to the location of the pre-impoundment surface as determined by the sediment core sample analysis. Many layers of sediment may be identified during core analysis based on changes in observed characteristics, such as water content, organic matter content, and sediment particle size, and each layer is classified as either post-impoundment or pre-impoundment. Each layer of

sediment identified in the sediment core sample during analysis (Table 2) is represented in Figures 8 and 9 by a yellow or blue box. A yellow box represents post-impoundment sediments. A blue box indicates pre-impoundment sediments.

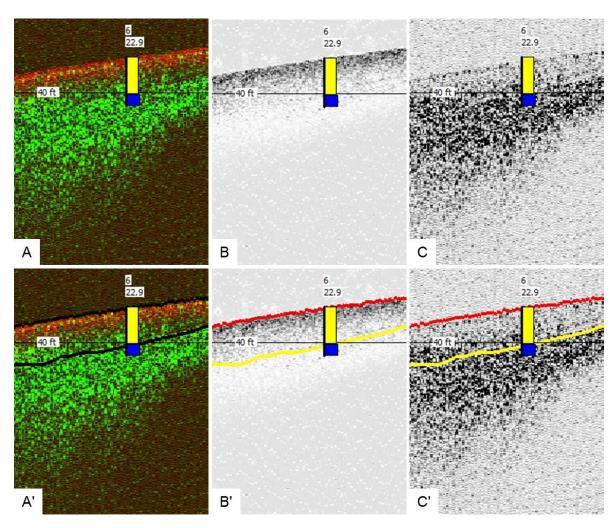


Figure 8. Comparison of sediment core PK-6 with acoustic signal returns A, A') combined acoustic signal returns, B, B') 208 kHz frequency, and C, C') 50 kHz frequency.

In this case, the pre-impoundment boundary was most visible in the 50 kHz acoustic signal returns; therefore, the 50 kHz acoustic signal returns were used to locate the pre-impoundment surface (yellow line in Figure 8). Figure 9 shows sediment core sample PK-6 correlated with the 50 kHz acoustic signal returns of the nearest surveyed cross-section. The pre-impoundment surface was first identified along cross-sections for which sediment core samples have been collected. This information was then used as a guide for identifying the pre-impoundment surface along cross-sections where sediment core samples were not collected. Comparison of the 2016 TWDB survey data to historical aerial photographs dated March 31, 1953, April 13, 1953, December 28, 1958, and January 2, 1959, taken

while the daily average water surface elevation of the lake measured 967.4 feet, 967.5 feet, 989.3 feet and 989.3 feet, respectively, and to U.S. Geological Survey 1:48,000 scale contour maps dated 1924 titled Palo Pinto 2-b, Palo Pinto 2-c, Breckenridge 1-a, and Breckenridge 1-d provided additional support for identifying the pre-impoundment boundaries.

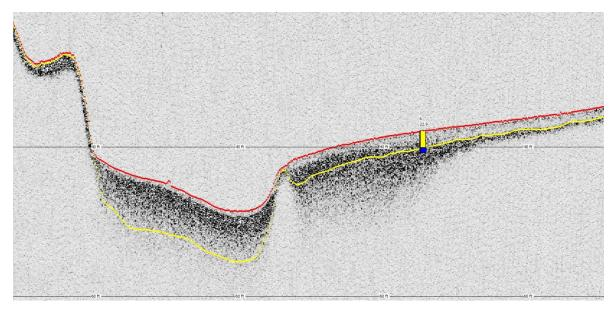
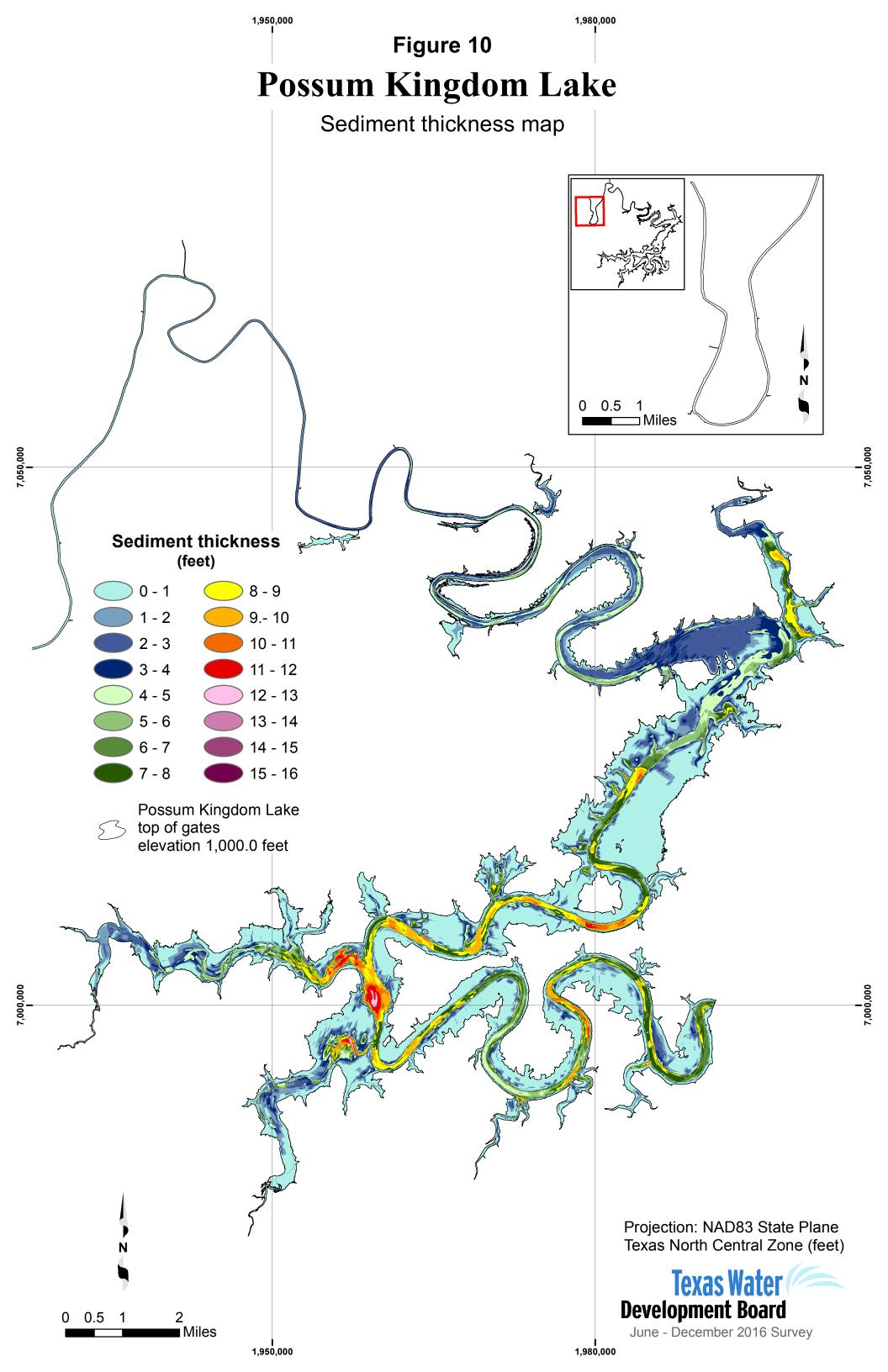


Figure 9. Cross-section of data collected during the 2016 survey, displayed in DepthPic[®] (50 KHz acoustic signal returns), correlated with sediment core sample PK-6 and showing the current surface as the top red line, and pre-impoundment surface as the bottom yellow line.

After the pre-impoundment surface for all cross-sections was identified, a pre-impoundment TIN model and a sediment thickness TIN model were created following standard GIS techniques (Furnans and Austin, 2007). Pre-impoundment elevations and sediment thicknesses were interpolated between surveyed cross-sections using HydroTools after modifying the interpolation definition file used for bathymetric interpolation for modeling without the LIDAR data points. For the purposes of TIN model creation, the TWDB assumed the sediment thickness at the reservoir boundary was 0 feet (defined as the 1,000.0 foot elevation contour). The sediment thickness TIN model was converted to a raster representation using a cell size of 5 feet by 5 feet and was used to produce a sediment thickness map of Possum Kingdom Lake (Figure 10). Using ArcInfo software, the pre-impoundment TIN model was used to compute elevation-capacity and elevation-area tables for the purpose of calculating total sediment capacity.

Although linear interpolation was used to estimate topography in areas inaccessible by boat or too shallow for the instruments to work properly, including those areas that were no longer represented when the LIDAR data was removed, development of some flat triangles (triangles whose vertices all have the same elevation) in the TIN model are unavoidable. The flat triangles in turn lead to anomalous calculations of surface area and volume at the boundary elevation 1,000.0 feet. To eliminate the effects of the flat triangles on area and volume calculations, area between elevations 993.5 and 1,000.0 feet were linearly interpolated between the computed values, and volumes above elevation 993.5 feet were calculated based on the corrected areas.



Survey results

Volumetric survey

The 2016 TWDB volumetric survey indicates that Possum Kingdom Lake has a total reservoir capacity of 538,139 acre-feet and encompasses 17,914 acres at normal operating level (999.0 feet above mean sea level, NGVD29). The 2016 TWDB volumetric survey indicates that Possum Kingdom Lake has a total reservoir capacity of 556,340 acre-feet and encompasses 18,568 acres at top of gates elevation 1,000.0 feet. Previous capacity estimates, at elevation 1,000.0 feet, include the original design estimate of 729,985 acre-feet, a 1949 estimate of 672,420 acre-feet (Jones and Rogers, 1949), and a 1974 estimate of 569,379 acre-feet (URS/Forrest and Cotton, 1975) Re-evaluation of the 1994 and 2005 surveys resulted in updated capacity estimates of 566,291 acre-feet and 558,489 acre-feet, respectively, or a 1.8 and 3.4 percent increase in total capacity estimates at top of gates elevation 1,000.0 feet, respectively (Table 3). Differences in surface area are most likely attributable to differences in reservoir boundary delineation methods. The total capacity estimates found in Table 3 are plotted in Figure 11. Because of differences in past and present survey methodologies, direct comparison of volumetric surveys to others to estimate loss of area and capacity can be unreliable.

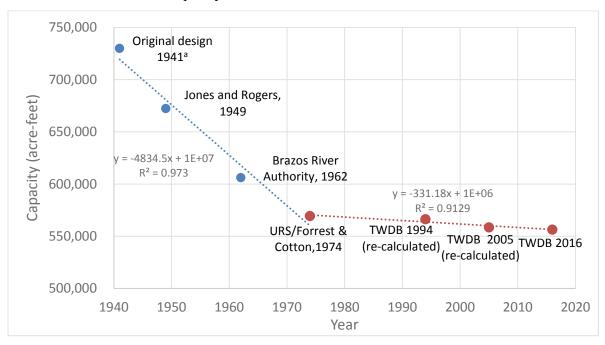


Figure 11. Plot of total capacity estimates at elevation 1,000.0 feet for Possum Kingdom Lake.

Capacity estimates before 1974 shown as blue dots, and capacity estimates since 1974 shown as red dots. Blue and red trend lines illustrate a shift in rate of capacity changes before and after 1974.

Table 3. Current and previous survey capacity and surface area estimates for Possum Kingdom Lake.

Top of g	gates elevation (1,0	000 feet, NGVD29)
Survey	Surface area (acres)	Total capacity (acre-feet)	Source
Original design	20,600	729,985	Jones and Rogers, 1949
Soil Conservation Service 1949	20,600	672,420	Jones and Rogers, 1949
Brazos River Authority, 1962	19,960	606,100	C. Higgins, personal commun., November 16 2017
1974	17,621	569,379	URS/Forrest and Cotton 1974
TWDB 1994	17,624	556,220	Texas Water Developme Board, 1994
TWDB 1994 (re-calculated)	16,713	566,291	Texas Water Developme Board, 2016b
TWDB 2005	16,716	540,340	Texas Water Developme Board, 2006
TWDB 2005 (re-calculated)	16,713	558,489	Texas Water Developme Board, 2016b
TWDB 2016	18,568	556,340	
Normal	operating level (9	99 feet, NGVD29)
Survey	Surface area (acres)	Total capacity (acre-feet)	Source
Original design	N/A	711,728	Jones and Rogers, 1949
Brazos River Authority, 1962	19,540	588,500	C. Higgins, personal commun., November 16 2017
1974	17,039	552,049	URS/Forrest and Cotton 1974
TWDB 1994	17,100	538,950	Texas Water Developme Board, 1994
TWDB 1994 (re-calculated)	16,470	549,699	Texas Water Developme Board, 2016b
TWDB 2005	16,340	523,873	Texas Water Developme Board, 2006
TWDB 2005 (re-calculated)	16,472	541,897	Texas Water Developme Board, 2016b
TWDB 2016	17,914	538,139	

Sedimentation survey

The 2016 TWDB sedimentation survey identified a pre-impoundment capacity of 604,489 acre-feet at elevation 1,000.0 feet, or 48,149 acre-feet of sediment in the reservoir below elevation 1,000.0 feet. Comparison of the 2016 TWDB sedimentation survey data and results with historical records suggest the amount of sediment measured in 2016 significantly underestimates the total sediment that has accumulated in the reservoir upstream of Costello Island since impoundment. However, the TWDB sedimentation

survey indicates the distribution of sedimentation is consistent with that described by Jones and Rogers in 1949 and accumulation is mostly confined to the submerged river channels.

Evaluation of historical records indicates the rate of sedimentation occurring in Possum Kingdom Lake has been decreasing over time with a significant shift in the rate of sedimentation occurring around the time of a 1974 URS/Forrest and Cotton survey (Tables 4-5 and Figures 15-16). Comparison of surveys between 1941 and 1974 indicate an average loss of capacity of 5,987 acre-feet per year, while comparison of surveys between 1974 and 2016 indicate an average loss of capacity of 272 acre-feet per year (Table 5).

Comparison of prior surveys of Possum Kingdom Lake provides substantial evidence to support a decreasing rate of sedimentation over time (Tables 4 and 5). Sediment studies by the Soil Conservation Service provide additional evidence sedimentation has decreased over time. Bulletin 5912, published in 1959 estimated an annual sediment rate as high as 7,384 acre-feet per year (Soil Conservation Service, 1959). Using the drainage area of 13,310 square miles, this equates to approximately 0.55 acre-feet per square mile of drainage area per year. A sediment study completed by URS/Forrest and Cotton, Inc. in 1974 indicated the current sediment rate at the time was 4,696 acre-feet per year, or 0.35 acre-feet per square mile per year and predicted that future improvements to the watershed would reduce the rate of sedimentation (URS/Forrest and Cotton, 1975). Report 268, Erosion and Sedimentation by Water in Texas, estimated that in 1979 Possum Kingdom Lake was losing capacity at 0.11 acre-feet per square mile per year (Greiner, 1982)). Comparison of the 2005 TWDB survey with the 2016 TWDB survey indicate Possum Kingdom Lake may currently be losing capacity at 0.01 acre-feet per square mile per year (Table 4).

Table 4. Average annual capacity loss comparisons for Possum Kingdom Lake.

Table 4. Average all	Paragraph				n 1 000 0 feet			
Survey		Volume comparisons at top of gates elevation 1,000.0 feet (acre-feet)						
Original design 1941 ^a	729,985	\Leftrightarrow	\Leftrightarrow	\Leftrightarrow	\Leftrightarrow	\Diamond		
Jones and Rogers, 1949	\Diamond	672,420	\Diamond	\Leftrightarrow	\Leftrightarrow	\Diamond		
Brazos River Authority, 1962	\Diamond	\Diamond	606,100	\Leftrightarrow	\Diamond	\Diamond		
URS/Forrest and Cotton, 1974	\Diamond	\Diamond	\Diamond	569,379	\Diamond	\Diamond		
TWDB 1994 (re-calculated)	\Diamond	\Diamond	\Diamond	\Leftrightarrow	566,291	\Diamond		
TWDB 2005 (re-calculated)	\Diamond	\Diamond	\Diamond	\Leftrightarrow	\Diamond	558,489		
2016 volumetric survey	556,340	556,340	556,340	556,340	556,340	556,340		
Volume difference	173,645	116,080	49,760	13,039	9,951	2,149		
(acre-feet)	(23.8%)	(17.3%)	(8.2%)	(2.3%)	(1.8%)	(0.4%)		
Number of years	75	67	54	42	21	11		
Capacity loss rate (acre-feet/year)	2,315	1733	921	310	474	195		
Capacity loss rate (acre-feet/square mile of drainage area of 13,310 ^b square miles /year)	0.17	0.13	0.07	0.02	0.04	0.01		

^a Source: (Jones and Rogers, 1949), note: Morris Sheppard Dam was completed and deliberate impoundment began on March 21, 1941.

^bSource: (TWDB, 1973)

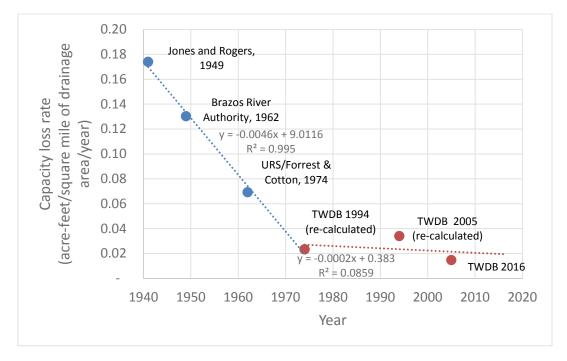


Figure 12. Plot of average annual capacity loss rates (acre-feet per square mile of drainage per year) for Possum Kingdom Lake. Capacity loss rates 1974 and earlier shown as blue dots, and capacity loss rates since 1974 shown as red dots. Blue and red trend lines illustrate a shift in rates of capacity loss before and after 1974.

Table 5. Capacity loss trends before and after 1974 for Possum Kingdom Lake.

	Volume comparisons at top of gates elevation 1,000.0 feet (acre-feet)							
Survey								
Original design 1941 ^a	729,985	729,985	729,985	\Leftrightarrow	\Leftrightarrow	\Leftrightarrow		
Jones and Rogers, 1949	672,420	\Leftrightarrow	\Leftrightarrow	\Leftrightarrow	\Diamond	\Diamond		
Brazos River Authority, 1962	\Diamond	606,100	\Diamond	\Leftrightarrow	\Diamond	\Diamond		
URS/Forrest and Cotton, 1974	\Diamond	\Leftrightarrow	569,379	569,379	569,379	569,379		
TWDB 1994 (re-calculated)	\Diamond	\Leftrightarrow	\Leftrightarrow	566,291	\Leftrightarrow	\Leftrightarrow		
TWDB 2005 (re-calculated)	\Diamond	\Leftrightarrow	\Leftrightarrow	\Leftrightarrow	558,489	\Leftrightarrow		
2016 volumetric survey	\Diamond	\Leftrightarrow	\Leftrightarrow	\Leftrightarrow	\Diamond	556,340		
Volume difference	57,565	123,885	160,606	3,088	10,890	13,039		
(acre-feet)	(7.9%)	(17.0%)	(22.0%)	(0.5%)	(1.9%)	(2.3%)		
Number of years	8	21	33	20	31	42		
Capacity loss rate (acre-feet/year)	7,196	5,899	4,867	154	351	310		
Capacity loss rate (acre-feet/square mile of drainage area of 13,310 ^b square miles /year)	0.54	044	0.37	0.01	0.03	0.02		

^a Source: (Jones and Rogers, 1949), note: Morris Sheppard Dam was completed and deliberate impoundment began on March 21, 1941.

^b Source: (TWDB, 1973)

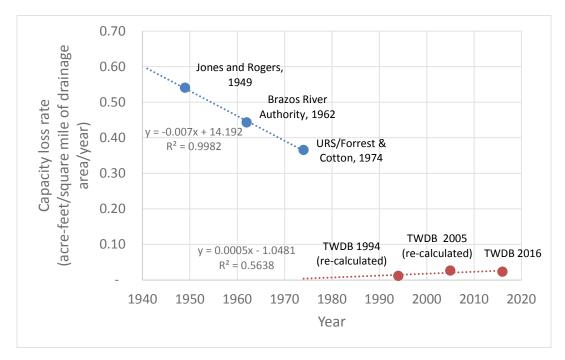


Figure 13. Plot of capacity loss rates (acre-feet per square mile of drainage per year) before and after 1974 for Possum Kingdom Lake. Capacity loss rates dated 1974 and earlier shown as blue dots, and capacity loss rates after 1974 shown as red dots. Blue and red trend lines illustrate a shift in rates of capacity loss before and after 1974.

Analysis of historical records

Significant differences between the 2016 pre-impoundment estimate and original capacity estimate led the TWDB to conduct additional analysis of available historical records. U.S. Geological Survey contours from 1924 and aerial photographs from 1953 and 1958 were evaluated to assess inconsistencies. In addition, detailed notes on the original capacity estimate computed by the Brazos River Conservation and Reclamation District and the 1949 survey conducted by the Soil Conservation Service were evaluated.

Photos and Contours

Comparison of historical elevation measurements from a 1924 1:48,000 scale U.S. Geological Survey map titled Palo Pinto 2-b, Texas, and aerial photos dated March 31, 1953, and April 13, 1953, taken while the daily average water surface elevation of the reservoir measured 967.4 and 967.5 feet, respectively, with measured data from this survey and the sediment core samples (See Table 2, sediment core samples PK-1 and PK-2), indicate the pre-impoundment surface in the upper reaches of the reservoir was not well identified. These photos support the lack of pre-impoundment sediments identified in sediment core PK-1, collected in the main channel. Contours generated from the pre-impoundment TIN model at various elevations correlate well with the 1924 map and 1953 aerial photos, except for the areas near and upstream of Carter Bend and the bottom of the main river channel. Figures 12 and 13 illustrate this correlation.

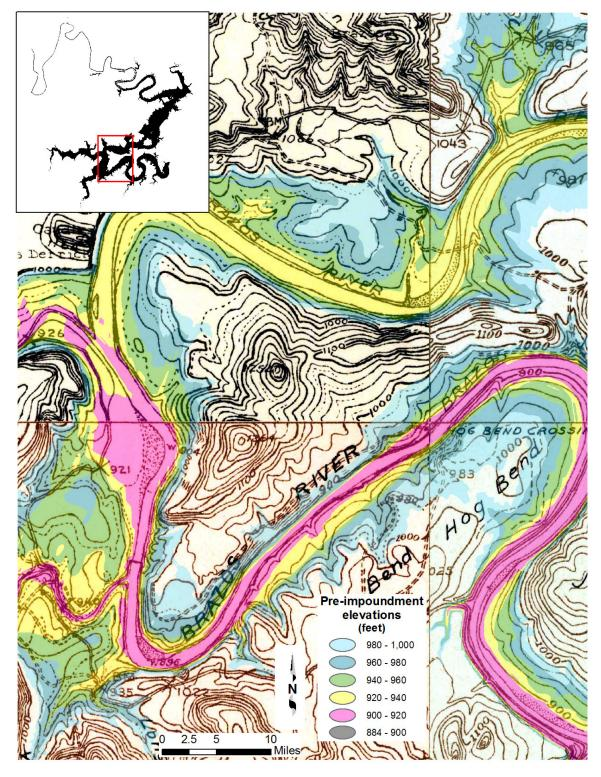


Figure 14. The TWDB surveyed pre-impoundment surface at 20-foot increments overlain on the USGS 1924 contour maps with a contour interval of 20 feet (solid lines, with some 10-foot contours shown as dashed lines).

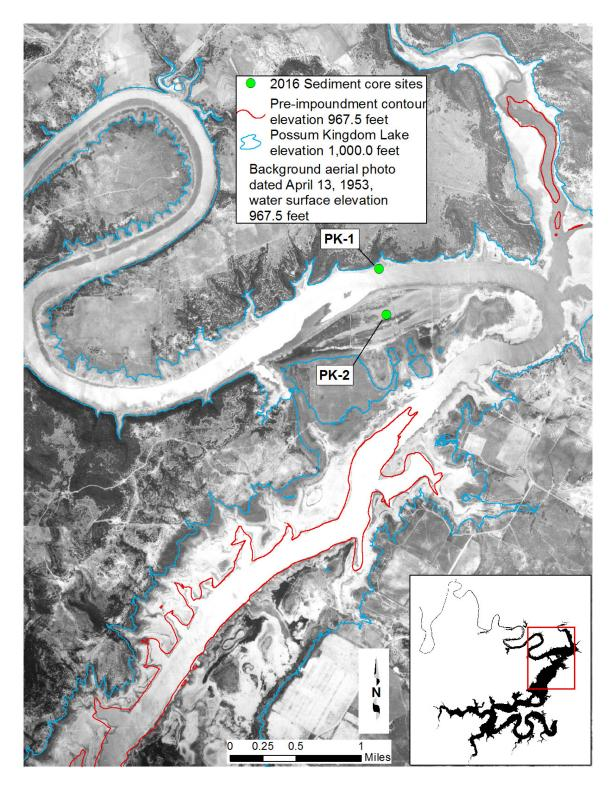


Figure 15. The TWDB surveyed pre-impoundment contour at elevation 967.5 feet (*red line*) overlain on an aerial photograph taken on April 13, 1953, while the daily average water surface elevation measured 967.5 feet. The current 1,000-foot contour is shown in blue. The TWDB sediment core samples PK-1 and PK-2 (*green dots*) were collected in this part of the lake.

Sediment core sample PK-8 was collected at an elevation of approximately 987.0 feet, or 12 feet below the normal operating level. Analysis of sediment core PK-8 indicates little to no sediment. Examination of historical aerial photos collected on December 28, 1958, taken while the daily average water surface elevation of the reservoir measured 989.3 feet, also indicate very little sediment has been deposited at higher elevations. This was determined by comparing the 989.3-foot contour generated from the current bottom measurements and comparing it to the land-water interface visible in the photos. A pre-impoundment contour was created for comparison to verify the pre-impoundment surface had been reasonably identified at this elevation (Figure 14).

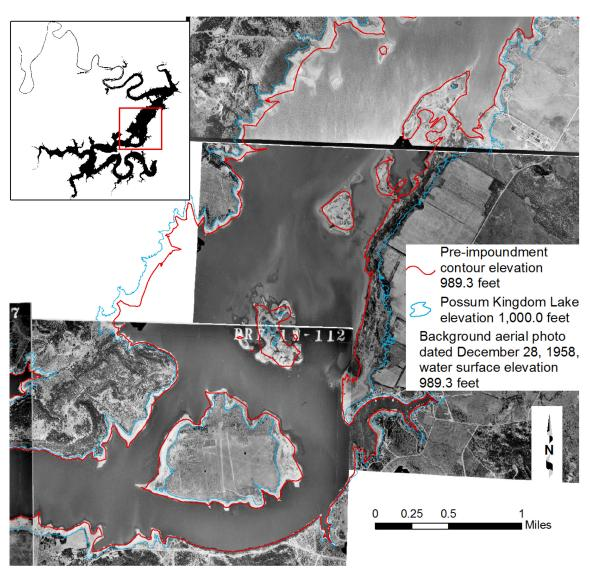


Figure 16. The TWDB surveyed pre-impoundment contour at elevation 989.3 feet (*red line*) overlain on an aerial photograph taken on December 28, 1958, while the daily average water surface elevation measured 989.3 feet. The current 1,000-foot contour is shown in blue.

Range line comparison

In 1949, Jones and Rogers used the range line method (Eakin and Brown, 1939) to estimate a current capacity of Possum Kingdom Lake. Water depths and sediment thicknesses were collected along thirty-three range lines in the reservoir. The reservoir was divided into segments bounded by sediment range lines. The surface area of each segment was multiplied by the average depths of the bounding range lines to estimate a capacity for each segment. Comparison of average depths across the 1949 range lines to average depths of similar cross-sections of the 2016 TIN models confirm that sediment depths in the area upstream of Carter Island were substantially greater than found by the TWDB survey. In the area upstream of Carter Island, current average range line depths suggest sediment deposits averaging over 25 feet thick.

Original capacity estimates in the area upstream of Costello Island total 235,304 acre-feet (Jones and Rogers, 1949). The 2016 TIN model of the pre-impoundment surface estimates the same area contained 114,855 acre-feet at impoundment. This value suggests 120,449 acre-feet of sediment exists in the area upstream of Costello Island that was not identified in the TWDB survey. The TWDB's estimated pre-impoundment capacity of 604,489 acre-feet in addition to the 120,449 acre-feet not identified in the area upstream of Costello Island aligns well with the original capacity estimate.

Impediments to sedimentation identification

Distribution of the unidentified sediment in the upper reaches suggests identification was likely impeded due to desiccation of sediment caused during exposure. Possum Kingdom Lake has gone through several dry periods, most recently in late 2014, during which water levels reached at least twenty-five feet below normal operating pool. Upon inundation and re-saturation, exposed sediment will not return to its original high level of water content (Dunbar and Allen, 2003). Drying of sediment in exposed areas create hard surfaces that cannot be penetrated with gravity coring techniques, and compressive stresses on the sediments may also increase sediment density, inhibiting the measurement of the original, pre-impoundment surface. Density stratification in the sediment layers can also scatter and attenuate acoustic return signals of the multi-frequency depth sounder (U.S. Army Corps of Engineers, 2013).

Recommendations

The TWDB recommends a detailed analysis of sediment deposits in the areas upstream of Costello Island using augured-coring techniques, as well as a volumetric survey in 10 years or after a major flood event to further improve estimates of sediment accumulation rates.

TWDB contact information

More information about the Hydrographic Survey Program can be found at: http://www.twdb.texas.gov/surfacewater/surveys/index.asp
Any questions regarding the TWDB Hydrographic Survey Program may be addressed to: Hydrosurvey@twdb.texas.gov

References

- Brazos River Authority, 2017a, Reservoirs, accessed September 21, 2017, http://www.brazos.org/About-Us/Reservoirs.
- Brazos River Authority, 2017b, Possum Kingdom Lake Morris Sheppard Dam, accessed September 21, 2017, http://www.brazos.org/About-Us/Reservoirs/Possum-Kingdom-Lake.
- Dunbar, J.A. and Allen, P.M., 2003, Sediment Thickness from Coring and Acoustics within Lakes Aquilla, Granger, Limestone, and Proctor: Brazos River Watershed, TX: Baylor University, Department of Geology.
- Eakin, H. M. and Brown, C. B., 1939, Silting of Reservoirs, United States Soil Conservation Service, Technical Bulletin No. 524.
- Environmental Systems Research Institute, 1995, ARC/INFO Surface Modeling and Display, TIN Users Guide: ESRI, California.
- Furnans, J. and Austin, B., 2007, Hydrographic survey methods for determining reservoir volume, Environmental Modeling & Software, v. 23, no. 2: Amsterdam, The Netherlands, Elsevier Science Publishers B.V., p. 139-146. doi: 10.1016/j.envsoft.2007.05.011
- Greiner, J. H. Jr., 1982, Erosion and Sedimentation by Water in Texas, Average Annual Rates Estimated in 1979, Texas Department of Water Resources Report 268, accessed November 19, 2017, at https://www.twdb.texas.gov/publications/reports/numbered_reports/doc/R268/R268_opt.pdf.
- Jones, V.H. and Rogers, R.E., 1949, Reconnaissance Investigation of Sedimentation in Possum Kingdom Lake, United States Department of Agriculture, Soil Conservation Service, SCS-TP-87, accessed November 1, 2017, at https://archive.org/details/reconnaissancein87jone.
- McEwen, T., Brock, N., Kemp, J., Pothina, D. and Weyant, H., 2011a, HydroTools User's Manual: Texas Water Development Board.
- McEwen, T., Pothina, D. and Negusse, S., 2011b, Improving efficiency and repeatability of lake volume estimates using Python: Proceedings of the 10th Python for Scientific Computing Conference.
- National Geodetic Survey, 2017a, NADCON computations, accessed July 2017, http://www.ngs.noaa.gov/cgi-bin/nadcon.prl.
- National Geodetic Survey, 2017b, Orthometric Height Conversion, accessed July 2017, http://www.ngs.noaa.gov/cgi-bin/VERTCON/vert_con.prl.

- Soil Conservation Service, 1959, Inventory and Use of Sedimentation Data in Texas. Bulletin 5912, accessed November 19, 2017, at http://www.twdb.texas.gov/publications/reports/bulletins/doc/B5912.pdf.
- Texas Natural Resources Information System, 2017a, FEMA 2013 60cm Middle Brazos-Palo Pinto Lidar, accessed May 10, 2017, at https://www.tnris.org/data-catalog/entry/fema-2013-60cm-middle-brazos-palo-pinto/.
- Texas Natural Resources Information System, 2017b, Maps & Data, accessed May 10, 2017, at http://www.tnris.org/maps-and-data/.
- Texas Water Development Board, 1973, Morris Sheppard Dam and Possum Kingdom Lake, Report 126: Engineering Data on Dams and Reservoirs in Texas, Part II.
- Texas Water Development Board, 1994, Volumetric Survey of Possum Kingdom Lake, accessed September 21, 2017, at http://www.twdb.texas.gov/hydro_survey/PossumKingdom/1994-06/PossumKingdom1994 FinalReport.PDF.
- Texas Water Development Board, 2006, Volumetric Survey of Possum Kingdom Lake, accessed September 21, 2017, at http://www.twdb.texas.gov/hydro_survey/PossumKingdom/2005-01/PK2005_FinalReport.pdf.
- Texas Water Development Board, 2016a, Contract No. R1648011985 with U.S. Army Corps of Engineers, Fort Worth District.
- Texas Water Development Board, 2016b, Application of new procedures to re-assess reservoir capacity, accessed November 15, 2017, at http://www.twdb.texas.gov/hydrosurvey/Re-assessment/.
- URS/Forrest and Cotton, Inc., 1975, Report on Possum Kingdom Reservoir Yield Study.
- U.S. Army Corps of Engineers, 2013, Engineering and Design, Hydrographic Surveying -Engineer Manual, EM 1100-2-1003 (30 Nov 13): U.S. Army Corps of Engineers, Appendix P.
- U.S. Department of Agriculture, 2016, National Agricultural Imagery Program (NAIP) Information Sheet, accessed September 21, 2017, at http://www.fsa.usda.gov/Assets/USDA-FSA-Public/usdafiles/APFO/support-documents/pdfs/naip infosheet 2016.pdf.
- U.S. Geological Survey, 2017a, U.S. Geological Survey National Water Information System: Web Interface, *USGS 08088500 Possum Kingdom Lk nr Graford, TX*, accessed September 15, 2017, at https://waterdata.usgs.gov/tx/nwis/uv/?site_no=08088500&PARAmeter_cd=00054, 62614,62615,62619.
- U.S. Geological Survey, 2017b, U.S. Geological Survey National Water Information System: Web Interface, *USGS 08088440 Possum Kingdom Lk at Sandy Beach nr*

- *Graford, TX*, accessed September 15, 2017, at https://waterdata.usgs.gov/tx/nwis/uv/?site_no=08088440&PARAmeter_cd=00054, 62614,62615,62619.
- U.S. Geological Survey, 2017c, U.S. Geological Survey National Water Information System: Web Interface, *USGS Possum Kingdom Lk abv McGinnis Pt nr Graford*, *TX*, accessed September 15, 2017, at https://waterdata.usgs.gov/tx/nwis/uv/?site_no=08088435&PARAmeter_cd=00054, 62614,62615,62619.
- Van Metre, P.C., Wilson, J.T., Fuller, C.C., Callender, E., and Mahler, B.J., 2004, Collection, analysis, and age-dating of sediment cores from 56 U.S. lakes and reservoirs sampled by the U.S. Geological Survey, 1992-2001: U.S. Geological Survey Scientific Investigations Report 2004-5184, 180 p.

Appendix A Possum Kingdom Lake RESERVOIR CAPACITY TABLE

TEXAS WATER DEVELOPMENT BOARD

June 1994 Survey re-calculated November 2016 Normal operating level 999.0 feet NGVD29

CAPACITY IN ACRE-FEET ELEVATION INCREMENT IS ONE TENTH FOOT Top of gates/Emergency spillway elevation 1,000.0 feet NGVD29 ELEVATION 0.4 0.0 0.4 0.6

in Feet	0.0	0.1	0.2	0.3	0.4	0.5	0.6	0.7	8.0	0.9
893	0	0	0	0	0	0	0	0	0	0
894	0	0	0	0	0	0	0	0	0	0
895	0	0	0	0	0	1	1	1	1	2
896	2	2	3	3	4	4	5	6	7	8
897	10	11	13	16	18	21	24	28	31	35
898	40	44	49	54	60	65	72	78	85	92
899	99	107	115	124	132	142	151	162	172	184
900	196	208	221	234	248	262	276	290	305	321
901	336	352	369	386	403	420	438	457	476	496
902	517 752	537	559	581	604	627	651 024	675 054	700	726
903	752 1.046	778 1.070	805	833	862	891	921	951	982	1,014
904	1,046	1,079 1,434	1,113	1,147 1,511	1,181 1,551	1,216 1,591	1,251	1,286 1,675	1,322 1,718	1,359
905 906	1,396 1,807	1,434	1,472 1,898	1,511 1,944	1,551 1,992	2,039	1,633 2,088	1,675 2,137	2,187	1,762 2,238
907	2,289	2,341	2,393	2,446	2,500	2,039 2,554	2,609	2,137 2,664	2,720	2,236 2,777
908	2,834	2,891	2,950	3,009	3,070	3,131	3,192	3,254	3,317	3,380
909	3,444	3,509	2,930 3,575	3,641	3,708	3,776	3,844	3,912	3,981	4,051
910	4,122	4,192	4,264	4,336	4,409	4,483	4,557	4,632	4,707	4,784
911	4,861	4,938	5,017	5,096	5,175	5,255	5,336	5,418	5,500	5,583
912	5,667	5,751	5,835	5,920	6,006	6,092	6,179	6,267	6,354	6,443
913	6,532	6,621	6,711	6,802	6,893	6,985	7,077	7,170	7,263	7,357
914	7,451	7,547	7,642	7,739	7,836	7,933	8,032	8,131	8,230	8,331
915	8,431	8,533	8,635	8,737	8,840	8,943	9,047	9,151	9,256	9,362
916	9,469	9,576	9,684	9,792	9,901	10,011	10,121	10,232	10,343	10,456
917	10,568	10,681	10,795	10,909	11,024	11,139	11,255	11,372	11,490	11,607
918	11,726	11,845	11,964	12,084	12,205	12,326	12,447	12,570	12,692	12,815
919	12,939	13,063	13,188	13,314	13,440	13,566	13,693	13,821	13,949	14,078
920	14,207	14,337	14,467	14,598	14,729	14,861	14,994	15,127	15,260	15,394
921	15,529	15,664	15,801	15,938	16,075	16,214	16,352	16,492	16,632	16,772
922	16,913	17,055	17,197	17,340	17,483	17,627	17,772	17,917	18,062	18,209
923	18,356	18,503	18,652	18,800	18,950	19,100	19,251	19,402	19,554	19,706
924	19,859	20,013	20,167	20,322	20,478	20,635	20,792	20,949	21,108	21,267
925	21,427	21,588	21,750	21,914	22,078	22,244	22,412	22,582	22,753	22,925
926	23,099	23,274	23,450	23,628	23,807	23,987	24,167	24,349	24,532	24,717
927	24,902	25,089	25,276	25,465	25,655	25,845	26,037	26,230	26,424	26,619
928	26,815	27,012	27,211	27,410	27,611	27,813	28,016	28,219	28,424	28,630
929	28,837	29,045	29,254	29,464	29,675	29,887	30,099	30,313	30,528	30,743
930	30,960	31,177	31,396	31,615	31,836	32,058	32,280	32,504	32,729	32,955
931	33,181	33,409	33,638	33,867	34,098	34,329	34,561	34,795	35,029	35,264
932	35,500	35,737	35,976	36,215	36,456	36,698	36,941	37,185	37,430	37,676
933 934	37,923 40,448	38,171 40,706	38,420 40,964	38,670 41,224	38,921 41,485	39,173 41,746	39,426 42,008	39,680 42,272	39,935 42,537	40,191 42,802
935	43,069	43,336	43,605	43,875	44,146	44,417	44,690	44,965	42,537 45,240	42,802 45,517
936	45,795	46,073	46,354	46,635	46,917	47,201	4 4 ,090 47,486	4 4 ,903 47,771	48,058	48,346
937	48,635	48,925	49,216	49,508	49,802	50,097	50,393	50,690	50,989	51,289
938	51,590	51,893	52,197	52,502	52,809	53,117	53,427	53,738	54,050	54,363
939	54,678	54,994	55,312	55,630	55,950	56,271	56,593	56,917	57,242	57,568
940	57,896	58,224	58,554	58,885	59,218	59,551	59,886	60,222	60,559	60,897
941	61,236	61,577	61,918	62,261	62,605	62,950	63,296	63,644	63,993	64,343
942	64,694	65,046	65,400	65,754	66,110	66,467	66,825	67,184	67,544	67,906
943	68,269	68,632	68,997	69,363	69,730	70,099	70,468	70,838	71,210	71,582
944	71,956	72,331	72,707	73,084	73,463	73,843	74,223	74,606	74,989	75,373
945	75,759	76,145	76,533	76,922	77,313	77,704	78,097	78,491	78,887	79,284
946	79,682	80,081	80,482	80,885	81,288	81,693	82,099	82,507	82,915	83,325
947	83,736	84,148	84,562	84,976	85,392	85,809	86,228	86,647	87,067	87,489
948	87,912	88,336	88,761	89,188	89,616	90,045	90,476	90,908	91,342	91,777
949	92,213	92,651	93,091	93,532	93,974	94,417	94,862	95,308	95,755	96,203

Appendix A (Continued) Possum Kingdom Lake RESERVOIR CAPACITY TABLE

TEXAS WATER DEVELOPMENT BOARD CAPACITY IN ACRE-FEET

June 1994 Survey re-calculated November 2016 Normal operating level 999.0 feet NGVD29

ELEVATION INCREMENT IS ONE TENTH FOOT Top of gates/Emergency spillway elevation 1,000.0 feet NGVD29 **ELEVATION** in Feet 0.2 0.3 0.5 0.7 8.0 0.9 96,653 97,104 97,556 98,010 98,466 98,922 99,380 99,839 100,762 100,300 951 101,225 101,689 102,155 102,622 103,091 103,560 104,031 104,504 104,977 105,452 952 105,928 106,405 106,884 107,364 107,845 108,327 108,810 109,295 109,781 110,268 953 110.757 111.246 111.738 112.230 112.724 114.215 114.714 113.220 113.716 115.215 954 115,717 116,220 116,725 117,230 117,738 118,246 119,267 119,779 120,293 118,756 122,359 955 120,807 121,323 121,841 122,880 123,401 123,924 124,448 124,973 125,500 127,618 956 126.027 127,087 128.686 129.758 126,556 128.152 129,221 130.296 130.836 957 131,377 131,919 132,462 133.007 133,553 134,100 134,648 135,198 135,750 136,302 958 136,856 137,412 137,969 138.527 139,088 139,650 140,213 140,778 141,344 141,912 959 142,482 143,052 143,624 144,198 144,773 145,350 145,928 146,508 147,088 147,671 960 148,255 148,840 149,426 150,014 150,604 151,195 151,787 152,381 152,976 153,573 961 154,170 154,769 155,370 155,972 156,575 157,179 157,785 158.393 159.002 159,612 160,224 160,838 161,453 162,069 162,688 163,307 164,551 165,175 165,801 962 163,928 167,056 167,686 168,318 170,860 963 166,428 168,951 169,586 170,222 171,500 172,141 964 172,784 173,428 174,074 174,721 175,370 176,021 176,673 177,327 177,982 178,639 965 179,298 179,958 180,620 181,283 181,949 182,615 183,283 183,954 184,626 185,300 966 185,975 186,652 187,331 188,012 188,695 189,379 190,065 190,753 191,443 192,135 194,221 194,920 967 192,828 193,523 195,621 196,323 197,028 197,734 198,442 199,152 201,291 202,008 968 199,863 200,576 202,726 203,446 204,167 204,891 205,615 206,342 211,477 213,704 969 207,070 207,800 208,532 209,266 210,001 210,738 212,218 212,960 970 214,450 215,197 215,947 216,698 217,451 218,206 218,963 219,722 220,482 221,245 223,544 224,314 225,087 228,198 971 222,009 222,775 225,861 226,638 227,417 228,981 972 229,766 230,553 231,343 232,135 232,928 233,724 234,522 235,323 236,125 236,930 973 237,737 238,546 239,358 240,172 240,989 241,808 242,629 243,453 244,279 245,108 974 245,938 246,771 247,607 248,445 249,285 250,127 250,972 251,819 252,669 253,521 975 254,375 255,231 256,090 256,950 257,814 258,679 259,546 260,416 261,288 262,163 976 263,040 263,919 264,802 265,687 266,574 267,464 268,357 269,252 270,150 271,051 977 271.955 272.861 273.770 274.681 275.596 276.513 277.432 278.355 279.280 280.208 978 282,070 283,006 283,943 284,884 285,827 286,773 287,722 288,673 289,627 281,138 292,506 979 290,584 291,543 293,471 294,440 295,412 296,388 297,368 298,350 299,336 980 300,325 301,316 302,311 303,309 304,310 305,313 306,319 307,329 308,341 309,356 981 310,374 311,395 312,419 313,446 314,476 315,509 316,545 317,585 318,627 319,673 330,304 982 320,722 321,774 322,830 323,888 324,950 326,014 327,082 328,153 329.227 983 331,384 332,467 333,554 334,643 337,930 339,033 335,736 336,832 340,138 341,246 343,471 984 342,357 344,588 345,709 346,833 347,959 349,088 350,222 351,358 352,497 985 353,640 354,785 355,933 357,084 358,239 359,396 360,555 362,884 364,052 361,718 986 365,223 366,397 367,574 368,754 369,937 371,121 372,309 373,500 374,693 375,889 987 379,494 377,088 378,289 380,701 381,912 383,124 384,340 385,559 386,780 388,005 988 389,233 390,463 391,698 392,935 395,420 396,668 397,920 399,175 394,176 400,435 989 401,697 402,964 404,235 405,508 409,352 410,641 406,786 408,067 411,933 413,230 990 417,139 414,529 415,832 418,449 419,764 421,082 422,404 423,731 425,061 426,397 991 427,737 430,432 437,262 429,081 431,787 433,148 434,513 435,884 438,645 440,036 992 441,432 442,834 444,242 445,655 447,075 448,501 449,933 451,373 452,818 454,270 993 455,727 457,188 458,656 460,127 461,603 463,082 464,566 466,055 467,548 469,047 994 470,549 472,056 473,568 475,083 476,602 478,125 479,651 481,182 482,716 484,254 995 485,794 487,338 488,886 490,436 491,991 493,548 495,109 496,673 498,240 499,811 996 501,383 502,958 504,536 506,116 507,699 509,284 510,871 512,461 514,053 515,648 997 517,245 518,845 520,447 522,051 523,658 525,268 526,879 528,494 530,110 531,729 998 533,351 544,769 534,975 536,601 538,230 539,861 541,495 543,131 546,410 548,054 552,998 999 551,348 556,307 557,965 549,699 554,651 559,625 561,288 562,953 564,621

Note: Capacities above elevation 996.2 feet calculated from interpolated areas

1,000

566,291

Appendix B **Possum Kingdom Lake RESERVOIR AREA TABLE**

TEXAS WATER DEVELOPMENT BOARD

947

948

949

4,116

4,234

4,372

4,128

4,245

4,388

4,141

4,259

4,402

4,153

4,272

4,416

4,165

4,288

4,428

4,177

4,302

4,440

4,188

4,315

4,453

4,199

4,328

4,465

4,211

4,342

4,477

4,222

4,358

4,489

June 1994 Survey re-calculated November 2016

AREA IN ACRES Normal operating level 999.0 feet NGVD29 **ELEVATION INCREMENT IS ONE TENTH FOOT** Top of gates/Emergency spillway elevation 1,000.0 feet NGVD29 **ELEVATION** in Feet 0.0 0.1 0.2 0.3 0.4 0.5 0.6 0.7 8.0 0.9 0 893 0 0 0 0 0 0 0 0 0 894 0 0 0 0 0 0 0 0 0 0 895 0 0 1 1 1 1 2 3 3 4 896 4 4 5 5 6 6 9 10 11 13 897 15 18 20 23 27 30 34 37 39 41 898 43 46 51 54 57 60 63 67 70 72 899 75 78 82 87 91 95 99 105 112 117 900 122 126 130 134 137 141 144 147 151 155 901 159 163 166 170 174 177 182 190 195 201 902 206 212 219 225 230 234 241 247 253 258 903 263 268 274 281 288 295 303 309 315 320 904 326 332 337 354 358 363 369 341 345 349 905 374 380 387 393 400 408 419 429 436 442 462 482 509 906 449 455 469 476 489 496 503 907 515 522 528 534 545 551 556 561 566 539 908 582 590 598 605 625 638 573 612 619 631 909 644 652 659 666 673 678 683 689 695 700 768 910 706 719 725 739 745 752 759 713 732 814 774 780 786 792 799 807 820 826 832 911 912 838 843 848 854 860 866 871 876 881 887 898 903 908 943 913 893 913 918 925 931 937 1,005 914 949 954 960 966 973 981 988 994 1,000 915 1.010 1.015 1.020 1.025 1.030 1.036 1.042 1.049 1.056 1.063 916 1,069 1.075 1,081 1.087 1,093 1.099 1,105 1,111 1,117 1,122 917 1,127 1,134 1,140 1,147 1,152 1,157 1,164 1,171 1,176 1,181 918 1,186 1,191 1,196 1,202 1,209 1,215 1,220 1,224 1,229 1,233 919 1,239 1,246 1,252 1,257 1,262 1,267 1,273 1,279 1,285 1,290 920 1.296 1.301 1.306 1.311 1.317 1.322 1.343 1.327 1.333 1.338 1,359 1,367 1,378 1,402 1,408 921 1,351 1,373 1,385 1,391 1,396 922 1,413 1,419 1,425 1,431 1,437 1,442 1,448 1,454 1,460 1,466 923 1,473 1.479 1.485 1.492 1.498 1.504 1,510 1,515 1,521 1,527 924 1,534 1,541 1,547 1,554 1,561 1,568 1,575 1,582 1,588 1,596 925 1.614 1.627 1.640 1.670 1.702 1.605 1.654 1.688 1,716 1,731 926 1,782 1,792 1,745 1,758 1,771 1,803 1,814 1,825 1,836 1,849 927 1,860 1,871 1,882 1,892 1,902 1,912 1,922 1,934 1,945 1,957 928 1,968 1,979 1,990 2.001 2,012 2,023 2,033 2,043 2,054 2,064 929 2,074 2,085 2,095 2,105 2,114 2,123 2,132 2,141 2,150 2,161 930 2,200 2,222 2,243 2,263 2,171 2,181 2,191 2,210 2,233 2,253 931 2,272 2,282 2,291 2,300 2,309 2,318 2,327 2,336 2,346 2,356 932 2,368 2,379 2,390 2,402 2,413 2,424 2,434 2,444 2,454 2,465 2,486 2,496 2,506 2,525 2,535 2,545 2,564 933 2,476 2,515 2,555 934 2,583 2,592 2,601 2,640 2,574 2,610 2,619 2,629 2,651 2,661 935 2,672 2,682 2,692 2,702 2,712 2,723 2,737 2,749 2,761 2,772 936 2,783 2,794 2,806 2,819 2,831 2,842 2,852 2,863 2,873 2,883 937 2,894 2,905 2,917 2.929 2,942 2.955 2,968 2,980 2,993 3,006 938 3,020 3,034 3,048 3,060 3,074 3,087 3,102 3,116 3,129 3,142 939 3,154 3,167 3,179 3,192 3,205 3,217 3,230 3,243 3,255 3,268 940 3,280 3,293 3,305 3,317 3,329 3,341 3,353 3,366 3,377 3,388 941 3,399 3,410 3,420 3,432 3,444 3,458 3,470 3,482 3,494 3,506 3,518 3,529 3,541 3,552 3,586 3,598 3,610 3,621 942 3,563 3,575 943 3,632 3,643 3,654 3,665 3,676 3,687 3,698 3,709 3,720 3,732 944 3.744 3.756 3.768 3.779 3.791 3.803 3.814 3.826 3.838 3.850 945 3,861 3.874 3.886 3.898 3.909 3,921 3,934 3,948 3,962 3,975 946 3,989 4,002 4,016 4.030 4.043 4,055 4,068 4,080 4,092 4,104

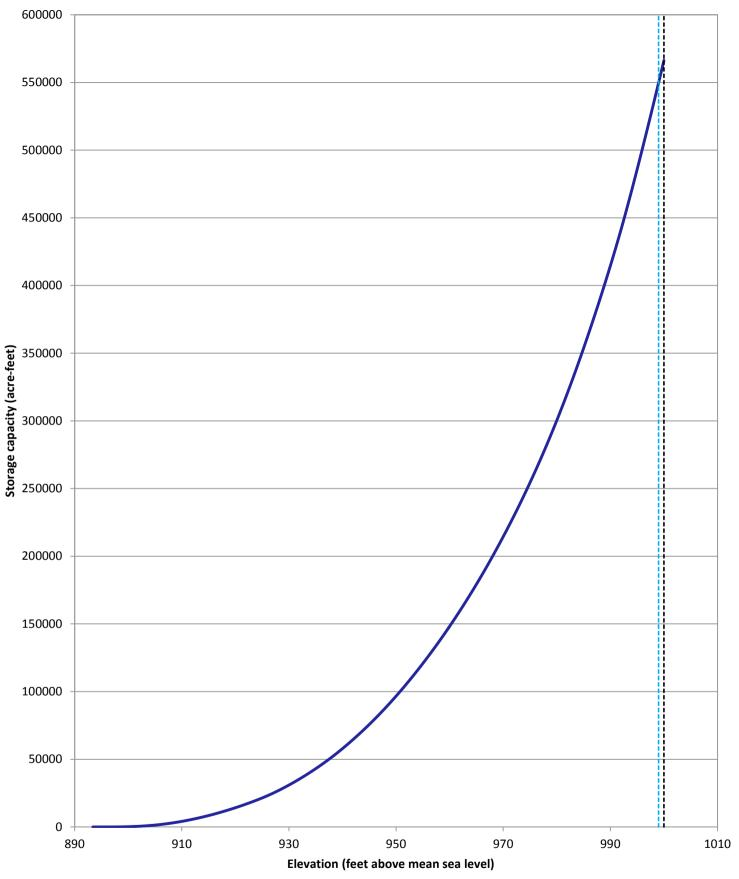
Appendix B (Continued) Possum Kingdom Lake RESERVOIR AREA TABLE

TEXAS WATER DEVELOPMENT BOARD AREA IN ACRES

June 1994 Survey re-calculated November 2016 Normal operating level 999.0 feet NGVD29

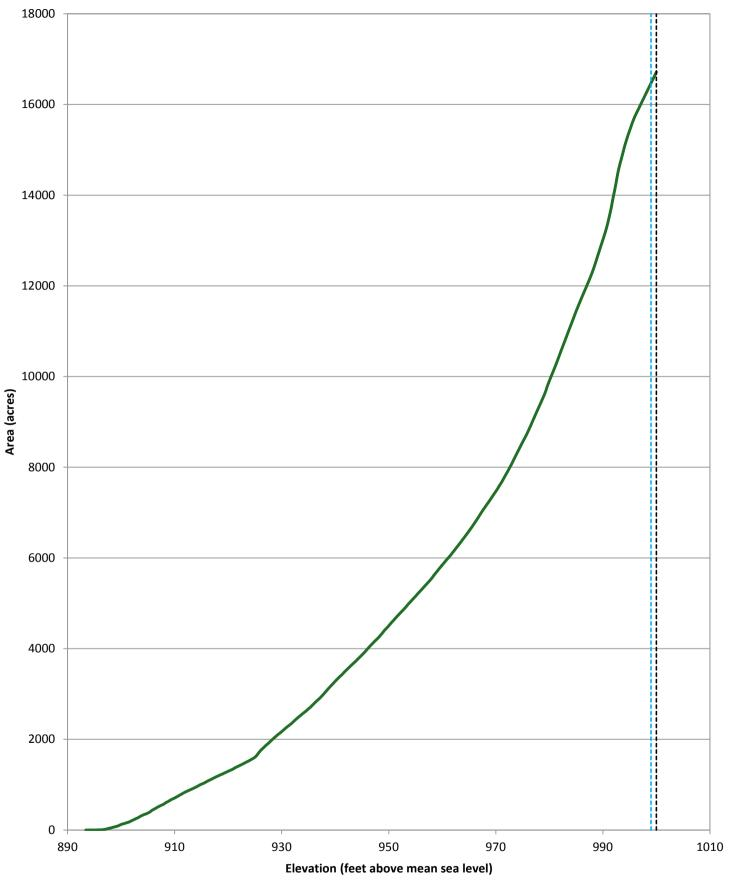
ELEVATION INCREMENT IS ONE TENTH FOOT Top of gates/Emergency spillway elevation 1,000.0 feet NGVD29 **ELEVATION** in Feet 0.1 0.2 0.3 0.4 0.5 0.6 0.7 8.0 0.9 4,504 4,532 4,560 4,573 4,586 950 4,519 4,545 4,598 4,611 4,624 951 4,637 4,652 4,665 4,678 4,691 4,704 4,717 4,729 4,741 4,754 952 4,767 4,780 4,792 4,804 4,816 4,828 4,841 4,853 4,866 4,879 953 4.892 4.904 4.918 4.932 4.947 4.961 4.975 4.988 5.001 5.014 954 5,026 5,039 5,052 5,065 5,079 5,091 5,103 5,116 5,129 5,141 955 5,154 5,167 5,181 5,195 5,209 5,221 5,234 5,247 5,259 5,271 5,284 5,297 956 5.336 5.363 5.375 5.388 5,310 5.323 5.350 5.401 5,414 957 5,427 5,440 5,453 5.466 5.478 5,492 5,505 5,519 5,533 958 5,547 5,562 5,579 5.595 5.611 5.627 5,642 5,657 5,671 5,685 959 5,699 5,714 5,729 5,745 5,759 5,774 5,788 5,802 5,817 5,831 960 5,845 5,858 5,873 5,887 5,902 5,916 5,931 5,944 5,958 5,971 5,998 6,053 961 5,985 6.012 6.025 6.039 6,067 6,082 6.097 6,112 6,142 6,127 6,157 6,173 6,188 6,204 6,234 6,249 962 6,219 6,263 6,294 6,404 963 6,278 6,309 6,325 6,340 6,355 6,372 6,388 6,419 964 6,434 6,450 6,466 6,482 6,498 6,514 6,530 6,546 6,561 6,578 6,676 965 6,594 6,643 6.660 6,694 6,728 6,745 6,611 6,627 6,711 6,800 6,870 966 6,763 6,781 6,818 6,835 6,852 6,888 6,907 6,926 7,088 967 6,945 6,963 6,982 7,000 7,018 7,037 7,055 7,071 7,105 968 7,122 7,140 7,157 7,174 7,191 7,207 7,223 7,240 7,257 7,274 969 7,292 7,310 7,327 7,345 7,362 7,380 7,397 7,415 7,432 7,449 970 7,467 7,484 7,502 7,520 7,559 7,579 7,598 7,616 7,634 7,539 971 7,653 7,673 7,693 7,714 7,735 7,757 7,779 7,800 7,821 7,842 7,905 8,058 972 7,863 7,884 7,926 7.947 7,970 7,992 8,014 8,036 973 8,082 8,106 8,130 8,154 8,178 8,202 8,226 8,249 8,273 8,296 974 8,320 8,343 8,366 8,390 8,413 8,437 8,460 8,483 8,506 8,529 975 8,553 8,575 8,598 8,620 8,642 8,664 8,686 8,709 8,733 8,758 976 8,784 8,809 8,835 8,862 8,888 8,913 8,940 8,967 8,995 9,023 977 9.049 9.076 9.102 9.129 9.156 9.183 9.211 9.237 9.263 9.288 978 9,314 9,340 9,366 9,393 9,419 9,446 9,473 9,499 9,526 9,553 9,610 9,811 9,872 979 9,581 9,639 9,669 9,704 9,741 9,778 9,842 980 9,902 9,933 9,963 9,991 10,021 10,050 10,078 10,106 10,136 10,165 981 10,195 10,225 10,255 10,285 10,316 10,347 10,378 10,410 10,442 10,474 982 10,506 10.538 10.569 10.600 10.631 10.662 10,694 10,724 10,755 10,786 11,005 983 10,817 10,848 10,879 10,911 10,942 10,974 11,036 11,067 11,096 984 11,220 11,126 11,157 11,188 11,251 11,282 11,314 11,346 11,377 11,408 985 11,439 11,469 11,498 11,527 11,555 11,584 11,613 11,642 11,670 11,698 986 11,727 11,755 11,782 11,810 11,837 11,864 11,892 11,919 11,947 11,975 12,031 987 12,059 12,087 12,115 12,143 12,201 12,231 12,003 12,171 12,262 988 12,292 12,324 12,357 12,391 12,427 12,462 12,498 12,535 12,573 12,612 989 12,648 12,685 12,721 12,758 12,794 12,832 12,869 12,905 12,941 12,977 990 13,013 13,050 13,088 13,124 13,162 13,203 13,286 13,331 13,243 13,376 991 13,579 13,630 13,682 13,872 13,425 13,476 13,527 13,741 13,807 13,934 992 14,292 13,991 14,048 14,105 14,165 14,227 14,362 14,424 14,487 14,544 993 14,735 14,957 14,595 14,644 14,690 14,777 14,821 14,865 14,911 15,003 994 15,049 15,093 15,133 15,172 15,210 15,248 15,285 15,322 15,357 15,390 995 15,424 15,458 15,490 15,525 15,560 15,594 15,626 15,655 15,685 15,714 996 15,741 15,766 15,789 15,814 15,838 15,862 15,887 15,911 15,935 15,960 997 15,984 16,008 16,032 16,057 16,081 16,105 16,130 16,154 16,178 16,203 998 16,227 16,251 16,276 16,300 16,324 16,349 16,373 16,397 16,422 16,446 999 16,470 16,495 16,519 16,543 16,568 16,592 16,616 16,640 16,665 16,689 1,000 16,713

Note: Areas between elevations 996.2 and 1,000.0 feet linearly interpolated



Total capacity 1994 ----- Normal operating level 999.0 feet ----- Top of gates/Emergency spillway elevation 1,000.0 feet

Possum Kingdom Lake June 1994 Survey re-calculated November 2016 Prepared by: TWDB



Total area 1994 ----- Normal operating level 999.0 feet ----- Top of gates/Emergency spillway elevation 1,000.0 feet

Possum Kingdom Lake June 1994 Survey re-calculated November 2016 Prepared by: TWDB

Appendix E Possum Kingdom Lake RESERVOIR CAPACITY TABLE

TEXAS WATER DEVELOPMENT BOARD

December 2004 - January 2005 Survey re-calculated October 2016 Normal operating level 999.0 feet NGVD29

CAPACITY IN ACRE-FEET ELEVATION INCREMENT IS ONE TENTH FOOT

Top of gates/Emergency spillway elevation 1,000.0 feet NGVD29

ELEVATION	LLLV/(IIOI	IIVOINEIVI	IO OINE TENT	111 001	rop or go	ites/Emerger	loy opiliway c	icvation 1,00	00.0 1001110	V D Z O
in Feet	0.0	0.1	0.2	0.3	0.4	0.5	0.6	0.7	0.8	0.9
893	0	0	0	0	0	0	0	0	0	0
894	0	0	0	0	0	0	1	1	1	1
895	1	1	1	1	1	1	1	2	2	2
896	2	2	2	2	2	2	3	3	3	3
897	3	3	4	4	4	5	5	6	6	7
898	8	9	10	12	13	15	17	20	22	25
899	29	32	36	40	45	49	55	60	66	71
900	77	84	90	97	105	112	120	128	137	146
901	155	165	175	186	198	210	222	235	249	262
902	276	290	305	320	336	353	370	388	406	426
903	445	466	486	507	529	551	574	597	620	645
904	670	696	723	750	777	805	834	862	892	922
905	952	984	1,016	1,049	1,083	1,117	1,152	1,187	1,223	1,260
906	1,297	1,335	1,373	1,411	1,451	1,490	1,531	1,572	1,615	1,658
907	1,703	1,748	1,794	1,841	1,889	1,937	1,986	2,036	2,087	2,138
908	2,190	2,242	2,296	2,349	2,404	2,459	2,514	2,570	2,627	2,684
909	2,742	2,800	2,859	2,919	2,979	3,039	3,101	3,162	3,225	3,287
910	3,351	3,414	3,478	3,543	3,608	3,673	3,739	3,805	3,872	3,939
911	4,007	4,075	4,144	4,214	4,284	4,355	4,427	4,499	4,572	4,646
912	4,720	4,794	4,870	4,945	5,022	5,100	5,178	5,256	5,336	5,416
913	5,496	5,577	5,659	5,741	5,823	5,906	5,990	6,073	6,158	6,243
914	6,328	6,415	6,501	6,588	6,676	6,764	6,852	6,941	7,031	7,121
915	7,211	7,302	7,394	7,487	7,580	7,674	7,769	7,864	7,959	8,056
916	8,152	8,250	8,348	8,446	8,546	8,645	8,746	8,847	8,948	9,050
917	9,152	9,255	9,359	9,463	9,567	9,672	9,778	9,885	9,991	10,099
918	10,207	10,315	10,424	10,534	10,644	10,755	10,866	10,978	11,090	11,203
919	11,317	11,431	11,546	11,661	11,777	11,893	12,010	12,128	12,246	12,364
920 921	12,483 13,709	12,603 13,834	12,723 13,961	12,844 14,088	12,966 14,215	13,088 14,343	13,211 14,471	13,334 14,599	13,459 14,729	13,583 14,858
922	14,988	15,034	15,250	15,381	15,513	15,645	15,778	15,912	16,046	16,182
923	16,318	16,454	16,592	16,730	16,870	17,010	17,150	17,292	17,434	17,577
924	17,720	17,865	18,009	18,155	18,301	18,448	18,596	18,744	18,893	19,043
925	19,194	19,345	19,497	19,649	19,802	19,956	20,110	20,265	20,421	20,577
926	20,735	20,893	21,052	21,213	21,375	21,538	21,703	21,870	22,038	22,208
927	22,379	22,550	22,723	22,897	23,072	23,248	23,425	23,603	23,782	23,962
928	24,142	24,324	24,507	24,692	24,878	25,065	25,254	25,443	25,634	25,826
929	26,020	26,214	26,409	26,605	26,803	27,001	27,201	27,401	27,603	27,806
930	28,010	28,215	28,421	28,629	28,837	29,047	29,257	29,469	29,682	29,896
931	30,110	30,326	30,544	30,762	30,981	31,202	31,423	31,646	31,870	32,095
932	32,321	32,548	32,776	33,004	33,235	33,466	33,698	33,931	34,165	34,400
933	34,636	34,873	35,112	35,351	35,592	35,834	36,076	36,320	36,565	36,811
934	37,058	37,306	37,556	37,806	38,057	38,309	38,563	38,817	39,072	39,329
935	39,586	39,844	40,103	40,364	40,625	40,887	41,150	41,415	41,680	41,947
936	42,215	42,483	42,753	43,024	43,296	43,569	43,844	44,120	44,398	44,676
937	44,956	45,237	45,519	45,802	46,087	46,372	46,659	46,947	47,236	47,527
938	47,819	48,112	48,406	48,702	48,998	49,296	49,595	49,895	50,196	50,499
939	50,802	51,107	51,412	51,719	52,027	52,336	52,647	52,958	53,271	53,585
940	53,900	54,217	54,534	54,854	55,174	55,496	55,820	56,144	56,470	56,797
941	57,125	57,455	57,786	58,118	58,452	58,787	59,123	59,460	59,799	60,139
942	60,480	60,822	61,166	61,511	61,857	62,204	62,553	62,904	63,255	63,609
943	63,963	64,318	64,675	65,034	65,393	65,754	66,116	66,479	66,844	67,210
944	67,577	67,945	68,314	68,685	69,057	69,430	69,805	70,181	70,558	70,936
945	71,316	71,697	72,079	72,462	72,847	73,233	73,621	74,010	74,400	74,792
946	75,185	75,579	75,974	76,371	76,769	77,168	77,569	77,971	78,374	78,779
947	79,185	79,593	80,002	80,413	80,825	81,238	81,653	82,069	82,486	82,904
948	83,323	83,744	84,166	84,589	85,013	85,439	85,866	86,294	86,724	87,154
949	87,586	88,019	88,453	88,888	89,324	89,762	90,201	90,641	91,082	91,525

Appendix E (Continued) Possum Kingdom Lake RESERVOIR CAPACITY TABLE

TEXAS WATER DEVELOPMENT BOARD CAPACITY IN ACRE-FEET

December 2004 - January 2005 Survey re-calculated October 2016 Normal operating level 999.0 feet NGVD29

ELEVATION INCREMENT IS ONE TENTH FOOT

Top of gates/Emergency spillway elevation 1,000.0 feet NGVD29

	ELEVATION	INCREMENT	IS ONE TENT	TH FOOT	Top of gates/Emergency spillway elevation 1,000.0 feet NGVD29							
ELEVATION												
in Feet	0.0	0.1	0.2	0.3	0.4	0.5	0.6	0.7	8.0	0.9		
950	91,969	92,414	92,861	93,309	93,759	94,211	94,663	95,118	95,574	96,032		
951	96,490	96,950	97,412	97,874	98,338	98,803	99,269	99,737	100,206	100,677		
952	101,148	101,621	102,095	102,571	103,048	103,526	104,005	104,486	104,968	105,452		
953	105,937	106,423	106,911	107,400	107,890	108,382	108,874	109,369	109,864	110,362		
954	110,860	111,359	111,860	112,362	112,866	113,371	113,877	114,385	114,894	115,405		
955	115,917	116,430	116,945	117,462	117,979	118,498	119,019	119,541	120,064	120,588		
956	121,114	121,641	122,170	122,699	123,231	123,763	124,297	124,832	125,369	125,906		
957	126,445	126,986	127,528	128,071	128,615	129,161	129,708	130,257	130,807	131,358		
958	131,910	132,464	133,019	133,576	134,134	134,693	135,254	135,817	136,380	136,946		
959	137,512	138,080	138,650	139,220	139,793	140,367	140,942	141,519	142,097	142,677		
960	143,258	143,841	144,425	145,011	145,598	146,186	146,776	147,368	147,960	148,555		
961	149,150	149,747	150,345	150,945	151,546	152,148	152,751	153,356	153,962	154,570		
962	155,178	155,789	156,400	157,013	157,628	158,244	158,861	159,479	160,099	160,720		
963	161,343	161,967	162,592	163,219	163,847	164,477	165,107	165,740	166,373	167,009		
964	167,645	168,282	168,922	169,562	170,204	170,847	171,492	172,139	172,786	173,436		
965	174,086	174,738	175,393	176,048	176,706	177,365	178,026	178,689	179,354	180,021		
966	180,689	181,360	182,032	182,706	183,383	184,060	184,740	185,423	186,107	186,793		
967	187,481	188,170	188,862	189,555	190,251	190,947	191,645	192,346	193,047	193,751		
968	194,456	195,163	195,872	196,582	197,295	198,009	198,725	199,443	200,162	200,884		
969	201,607	202,331	203,059	203,787	204,518	205,251	205,985	206,722	207,460	208,200		
970	208,942	209,685	210,431	211,178	211,928	212,678	213,431	214,186	214,942	215,701		
971	216,461	217,223	217,987	218,753	219,522	220,292	221,064	221,838	222,614	223,393		
972	224,173	224,955	225,740	226,526	227,316	228,106	228,900	229,696	230,494	231,295		
973	232,097	232,902	233,710	234,519	235,331	236,145	236,961	237,781	238,602	239,426		
974	240,252	241,080	241,911	242,744	243,580	244,417	245,257	246,100	246,944	247,791		
975	248,640	249,492	250,346	251,202	252,061	252,921	253,784	254,650	255,518	256,389		
976	257,261	258,137	259,015	259,896	260,779	261,665	262,554	263,445	264,339	265,236		
977	266,135	267,037	267,942	268,849	269,760	270,672	271,587	272,505	273,425	274,349		
978	275,274	276,202	207,942	278,065	279,001	279,939	280,880	281,824	282,770	283,720		
979	284,673	285,629	286,588	287,551	288,517	289,486	290,458	291,434	292,413	293,720		
980	294,382	295,371	296,363	297,358	298,356	299,357	300,361	301,368	302,377	303,389		
981	304,404	305,421		307,466		309,523	310,556		312,633	313,677		
982			306,442 316,826	307, 4 00 317,882	308,493	320,003	321,068	311,593 322,137	323,208	313,077		
	314,724	315,773			318,941	•						
983	325,360	326,440	327,524	328,611	329,701	330,794	331,889	332,989	334,090	335,196		
984	336,303	337,413	338,528	339,644	340,764	341,886	343,012	344,141	345,273	346,408		
985	347,546	348,687	349,831	350,978	352,129	353,282	354,438	355,597	356,759	357,925		
986	359,093	360,263	361,437	362,614	363,794	364,976	366,161	367,349	368,540	369,734		
987	370,930	372,129	373,332	374,536	375,744	376,955	378,168	379,384	380,603	381,825		
988	383,050	384,277	385,508	386,741	387,978	389,218	390,460	391,705	392,953	394,205		
989	395,458	396,714	397,974	399,237	400,503	401,771	403,042	404,317	405,594	406,875		
990	408,159	409,445	410,735	412,027	413,323	414,622	415,923	417,229	418,537	419,849		
991	421,164	422,483	423,805	425,131	426,460	427,792	429,128	430,469	431,812	433,161		
992	434,514	435,872	437,235	438,602	439,975	441,353	442,737	444,127	445,523	446,927		
993	448,336	449,752	451,175	452,604	454,040	455,482	456,931	458,389	459,853	461,326		
994	462,805	464,291	465,786	467,288	468,798	470,313	471,834	473,361	474,891	476,427		
995	477,967	479,510	481,059	482,610	484,166	485,723	487,284	488,848	490,415	491,986		
996	493,559	495,134	496,714	498,295	499,880	501,466	503,055	504,647	506,240	507,837		
997	509,435	511,035	512,638	514,243	515,851	517,460	519,072	520,687	522,304	523,924		
998	525,545	527,170	528,796	530,425	532,057	533,691	535,327	536,966	538,607	540,251		
999	541,897	543,545	545,196	546,849	548,505	550,163	551,823	553,486	555,152	556,819		
1,000	558,489											

Note: Capacities above elevation 997.2 feet calculated from interpolated areas

Appendix F Possum Kingdom Lake RESERVOIR AREA TABLE

TEXAS WATER DEVELOPMENT BOARD AREA IN ACRES

December 2004 - January 2005 Survey re-calculated October 2016 Normal operating level 999.0 feet NGVD29

ELEVATION INCREMENT IS ONE TENTH FOOT

Top of gates/Emergency spillway elevation 1,000.0 feet NGVD29

ELEVATION	ELEVATION	NCREWENT I	S ONE LENTI	H FOOT	rop or ga	ies/Emergen	cy spiliway e	levation 1,00	u.u ieet NG	7029
in Feet	0.0	0.1	0.2	0.3	0.4	0.5	0.6	0.7	0.8	0.9
893	0.0	0.1	0.2	0.5	0.4	0.5	0.0	0.7	0.0	0.9
894	0	1	1	1	1	1	1	1	1	1
895	1	1	1	1	1	1	1	1	1	1
896	1	1	1	1	1	1	1	1	1	1
897	2	2	2	3	1	5	5	5	7	I 0
					4					8
898	9	12	14	16	18	20	22	25	29	31
899	33	37	40	43	47	50	52	55	57 27	59
900	62	65	68	71	74	78	81	84	87	91
901	96	101	106	113	119	123	127	131	134	137
902	141	144	150	157	164	169	175	182	189	195
903	199	204	209	214	219	223	228	233	241	248
904	257	264	268	273	277	281	285	290	297	303
905	311	317	325	332	340	346	353	358	363	369
906	374	378	383	389	394	401	409	419	430	440
907	449	458	466	473	480	488	495	501	508	516
908	523	529	535	540	546	551	557	564	570	576
909	581	587	592	597	604	610	615	620	625	630
910	634	639	643	646	650	655	661	666	670	675
911	681	687	694	700	707	713	719	725	731	738
912	743	749	756	763	771	778	785	791	797	802
913	807	812	817	823	828	832	837	842	847	853
914	859	864	868	873	877	883	888	893	898	903
915	909	915	922	930	936	942	948	954	960	965
916	971	977	983	989	995	1,000	1,006	1,011	1,016	1,021
917	1,026	1,032	1,038	1,043	1,049	1,055	1,061	1,067	1,072	1,077
918	1,082	1,087	1,093	1,099	1,105	1,110	1,116	1,121	1,127	1,133
919	1,138	1,144	1,149	1,155	1,161	1,167	1,172	1,178	1,183	1,189
920	1,194	1,200	1,206	1,211	1,219	1,226	1,233	1,239	1,245	1,251
921	1,256	1,261	1,265	1,270	1,275	1,280	1,284	1,289	1,293	1,298
922	1,302	1,307	1,312	1,317	1,322	1,328	1,333	1,340	1,347	1,355
923	1,363	1,372	1,380	1,389	1,397	1,404	1,411	1,418	1,424	1,432
924	1,439	1,445	1,452	1,458	1,465	1,473	1,481	1,488	1,495	1,502
925	1,508	1,515	1,521	1,527	1,533	1,539	1,547	1,554	1,562	1,569
926	1,579	1,589	1,600	1,611	1,625	1,642	1,662	1,676	1,689	1,701
927	1,712	1,723	1,734	1,744	1,755	1,765	1,775	1,784	1,792	1,802
928	1,812	1,825	1,839	1,853	1,866	1,879	1,893	1,904	1,732	1,926
929	1,936	1,947	1,957	1,968	1,979	1,991	2,001	2,011	2,021	2,034
930	2,046	2,058	2,069	2,080	2,091	2,101	2,112	2,122	2,132	2,142
931	2,153	2,050	2,009	2,188	2,199	2,701	2,223	2,122	2,132	2,142
932	2,133	2,107	2,176	2,100	2,199	2,315	2,225	2,235	2,245	2,254
933	2,263	2,273	2,204	2,293	2,303	2,423	2,433	2,333	2,343 2,454	2,465
934	2,476	2,379	2,390	2,401	2,412	2,423	2,433	2, 44 3 2,548	2,454	2,403
935										2,506
	2,578	2,588	2,598	2,607	2,618	2,628	2,638	2,649	2,661	
936	2,682	2,693	2,703	2,714	2,726	2,740	2,755	2,769	2,780	2,792
937	2,804	2,815	2,826	2,838	2,850	2,862	2,874	2,886	2,898	2,911
938	2,925	2,938	2,950	2,962	2,973	2,984	2,995	3,006	3,017	3,028
939	3,040	3,051	3,062	3,075	3,086	3,098	3,110	3,121	3,134	3,146
940	3,158	3,171	3,185	3,200	3,214	3,226	3,239	3,251	3,264	3,277
941	3,290	3,304	3,317	3,330	3,342	3,355	3,367	3,380	3,392	3,405
942	3,418	3,431	3,443	3,455	3,468	3,482	3,497	3,510	3,524	3,537
943	3,550	3,563	3,576	3,588	3,601	3,614	3,627	3,640	3,652	3,664
944	3,676	3,687	3,701	3,714	3,727	3,739	3,752	3,764	3,777	3,791
945	3,803	3,816	3,829	3,841	3,855	3,869	3,883	3,896	3,909	3,922
946	3,935	3,948	3,961	3,974	3,987	4,000	4,012	4,026	4,039	4,053
947	4,070	4,084	4,100	4,115	4,127	4,140	4,152	4,165	4,177	4,189
948	4,201	4,213	4,225	4,237	4,251	4,264	4,276	4,288	4,299	4,311
949	4,322	4,334	4,346	4,359	4,371	4,383	4,395	4,406	4,418	4,431

Appendix F (Continued) Possum Kingdom Lake RESERVOIR AREA TABLE

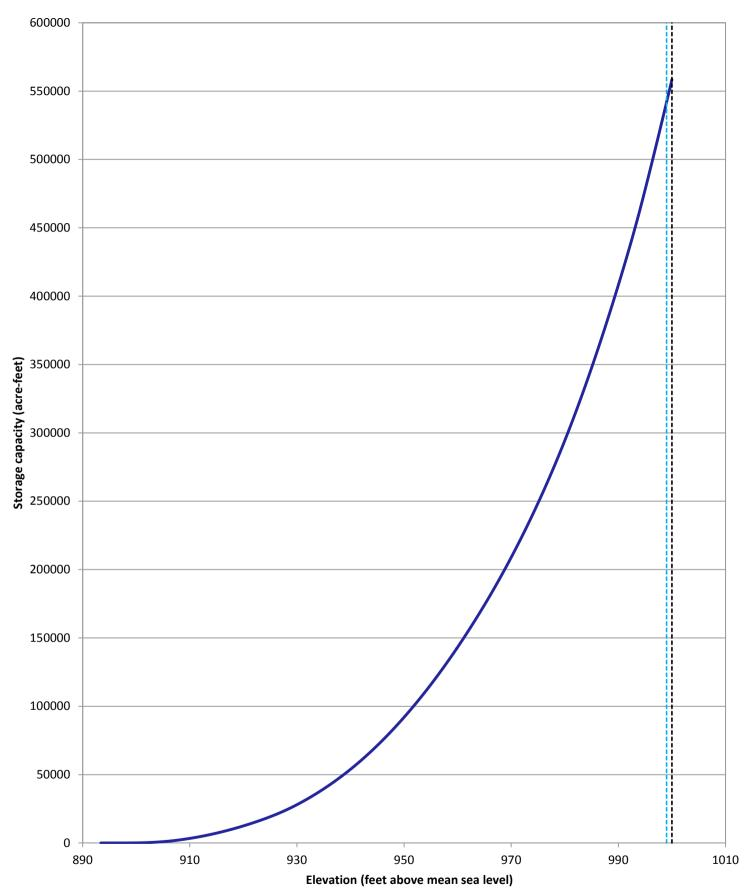
TEXAS WATER DEVELOPMENT BOARD AREA IN ACRES

December 2004 - January 2005 Survey re-calculated October 2016 Normal operating level 999.0 feet NGVD29

ELEVATION INCREMENT IS ONE TENTH FOOT Top of gates/Emergency spillway elevation 1,000.0 feet NGVD29

ELEVATION		INCREMENT	10 0112 12111	111001	rop or go	iles/Lillerger	ioy opiiiway c	novation 1,00	0.0 1001110	VD20
in Feet	0.0	0.1	0.2	0.3	0.4	0.5	0.6	0.7	0.8	0.9
950	4,446	4,463	4,477	4,491	4,505	4,521	4,535	4,553	4,570	4,582
951	4,594	4,607	4,619	4,632	4,644	4,657	4,671	4,684	4,696	4,709
952	4,722	4,735	4,748	4,761	4,775	4,789	4,803	4,816	4,830	4,843
953	4,855	4,869	4,882	4,896	4,910	4,923	4,936	4,950	4,963	4,976
954	4,989	5,002	5,016	5,030	5,043	5,057	5,071	5,084	5,097	5,112
955	5,129	5,143	5,157	5,170	5,184	5,198	5,211	5,224	5,238	5,251
956	5,265	5,278	5,292	5,305	5,318	5,332	5,345	5,358	5,371	5,384
957	5,397	5,411	5,425	5,439	5,452	5,465	5,478	5,491	5,505	5,518
958	5,531	5,545	5,559	5,573	5,587	5,602	5,617	5,631	5,645	5,659
959	5,673	5,687	5,702	5,717	5,732	5,746	5,761	5,776	5,790	5,805
960	5,820	5,834	5,849	5,864	5,878	5,893	5,908	5,921	5,935	5,948
961	5,962	5,975	5,988	6,001	6,015	6,028	6,041	6,055	6,068	6,082
962	6,096	6,110	6,124	6,138	6,151	6,164	6,178	6,191	6,205	6,219
963	6,233	6,247	6,261	6,275	6,289	6,302	6,315	6,329	6,343	6,357
964	6,371	6,385	6,398	6,412	6,426	6,441	6,455	6,470	6,485	6,500
965	6,515	6,533	6,550	6,567	6,584	6,601	6,619	6,637	6,658	6,678
966	6,697	6,715	6,733	6,751	6,769	6,791	6,813	6,833	6,851	6,869
967	6,888	6,907	6,924	6,941	6,958	6,975	6,992	7,008	7,025	7,042
968	7,061	7,080	7,098	7,116	7,133	7,151	7,169	7,008 7,186	7,023 7,204	7,042
969	7,001	7,060 7,258	7,098 7,278	7,110		7,131	7,169 7,354	7,100	7,20 4 7,392	7,222
970			7,276 7,464		7,318					
	7,428	7,446		7,481 7,671	7,499	7,518	7,537	7,556	7,575	7,594
971	7,613	7,632	7,651	7,671	7,692	7,712	7,732	7,752	7,773	7,793
972	7,814	7,835	7,856	7,878	7,900	7,922	7,946	7,970	7,994	8,017
973	8,039	8,062	8,085	8,107	8,130	8,153	8,177	8,202	8,227	8,250
974	8,273	8,295	8,319	8,342	8,365	8,388	8,411	8,434	8,457	8,481
975	8,504	8,527	8,550	8,574	8,598	8,622	8,644	8,667	8,691	8,715
976	8,742	8,769	8,795	8,821	8,847	8,873	8,899	8,926	8,954	8,980
977	9,007	9,034	9,062	9,088	9,114	9,139	9,165	9,191	9,217	9,242
978	9,267	9,292	9,317	9,343	9,369	9,395	9,422	9,450	9,483	9,514
979	9,544	9,575	9,609	9,642	9,675	9,708	9,742	9,775	9,808	9,843
980	9,877	9,907	9,937	9,966	9,994	10,023	10,052	10,079	10,107	10,135
981	10,163	10,192	10,223	10,254	10,285	10,317	10,351	10,385	10,418	10,451
982	10,482	10,514	10,544	10,575	10,606	10,636	10,666	10,697	10,729	10,762
983	10,792	10,821	10,852	10,883	10,913	10,944	10,975	11,004	11,034	11,062
984	11,092	11,122	11,152	11,181	11,211	11,241	11,273	11,305	11,336	11,366
985	11,396	11,426	11,456	11,486	11,517	11,547	11,577	11,607	11,636	11,666
986	11,695	11,724	11,752	11,781	11,809	11,837	11,866	11,895	11,923	11,952
987	11,979	12,007	12,034	12,062	12,090	12,119	12,148	12,176	12,204	12,233
988	12,262	12,291	12,321	12,350	12,380	12,410	12,438	12,467	12,495	12,524
989	12,552	12,581	12,611	12,640	12,669	12,699	12,730	12,761	12,791	12,821
990	12,851	12,881	12,911	12,941	12,971	13,002	13,034	13,068	13,102	13,138
991	13,171	13,204	13,238	13,272	13,308	13,344	13,381	13,419	13,462	13,507
992	13,555	13,603	13,652	13,701	13,755	13,811	13,868	13,929	13,997	14,065
993	14,129	14,195	14,258	14,323	14,390	14,459	14,533	14,606	14,684	14,757
994	14,830	14,907	14,985	15,060	15,125	15,185	15,236	15,282	15,331	15,379
995	15,422	15,462	15,498	15,531	15,564	15,595	15,626	15,657	15,687	15,716
996	15,745	15,774	15,802	15,829	15,855	15,880	15,903	15,926	15,950	15,972
997	15,995	16,017	16,037	16,062	16,086	16,110	16,134	16,158	16,182	16,206
998	16,231	16,255	16,279	16,303	16,327	16,351	16,375	16,400	16,424	16,448
999	16,472	16,496	16,520	16,544	16,569	16,593	16,617	16,641	16,665	16,689
1,000	16,713									

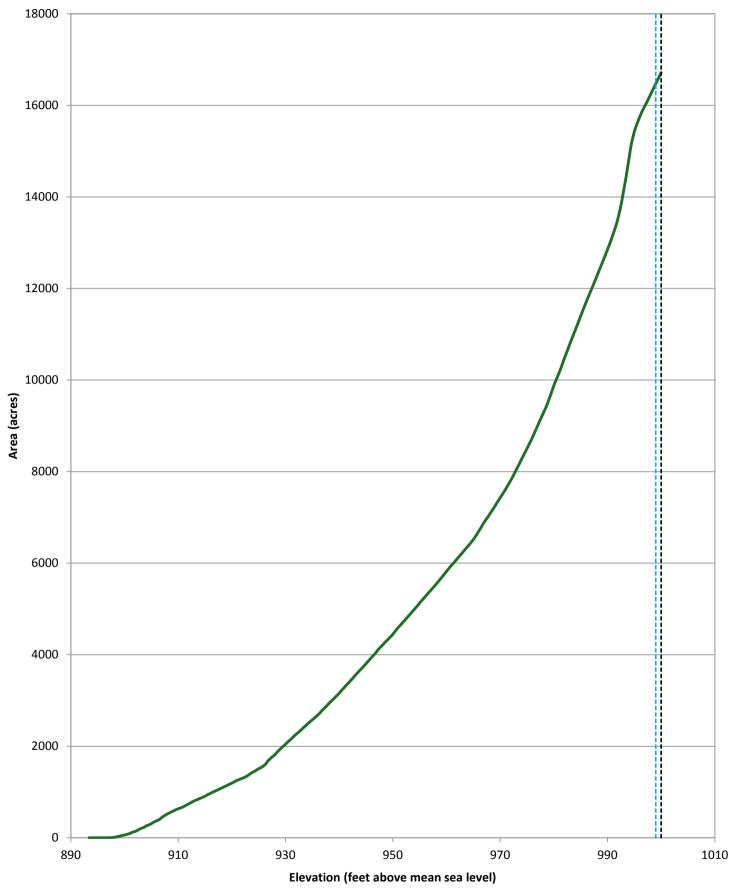
Note: Areas between elevations 997.2 and 1,000.0 feet linearly interpolated



Total capacity 2005 ----- Normal operating level 999.0 feet ----- Top of gates/Emergency spillway elevation 1,000.0 feet

Possum Kingdom Lake December 2004 - January 2005 Survey

ecember 2004 - January 2005 Survey re-calculated October 2016 Prepared by: TWDB



Total area 2005 ----- Normal operating level 999.0 feet ----- Top of gates/Emergency spillway elevation 1,000.0 feet

Possum Kingdom Lake

December 2004 - January 2005 Survey re-calculated October 2016 Prepared by: TWDB

Appendix H: Area curve

Appendix I Possum Kingdom Lake RESERVOIR CAPACITY TABLE

TEXAS WATER DEVELOPMENT BOARD
CAPACITY IN ACRE-FEET
ELEVATION INCREMENT IS ONE TENTH FOOT

June - December 2016 Survey Normal operating level 999.0 feet NGVD29 Top of gates elevation 1,000.0 feet NGVD29

ELEVATION	-	-				-				
in Feet	0.0	0.1	0.2	0.3	0.4	0.5	0.6	0.7	0.8	0.9
892	0	0	0	0	0	0	0	0	0	0
893	0	0	0	0	0	0	0	0	0	0
894	0	0	0	0	0	0	0	0	0	0
895	0	0	0	0	0	0	1	1	1	1
896	1	1	1	1	2	2	2	2	2	3
897	3	3	3	4	4	5	6	7	8	10
898	11	13	15	17	20	23	26	30	34	38
899	43	48	53	58	64	70	76	83	90	97
900	105	112	120	129	137	146	155	165	176	187
901	198	210	223	235	249	262	276	290	305	320
902	335	351	368	385	402	419	437	456	475	495
903	516	537	559	581	603	626	650	673	698	724
904	750	777	804	832	860	889	918	948	978	1,009
905	1,041	1,073	1,106	1,140	1,175	1,210	1,246	1,282	1,319	1,357
906	1,395	1,433	1,100	1,140	1,173	1,590	1,631	1,672	1,714	1,757
907	1,801	1,433	1,472	1,939	1,986	2,034	2,083	2,133	2,182	2,233
908	2,284	2,336	2,388	2,442	2,496	2,550	2,606	2,133	2,718	2,775
909	2,833	2,891	2,950	3,009	3,069	3,129	3,190	3,252	3,314	3,377
910	2,633 3,441	3,505	2,950 3,569	3,634	3,700	3,766	3,833	3,232	3,967	4,036
910	4,105	3,505 4,175	3,309 4,245	3,034 4,315	3,700 4,387	3,766 4,459	3,633 4,531	3,900 4,605	3,907 4,679	4,030
912	4,103	4,175 4,905	4,245 4,982	5,060	5,138	5,217	5,296	5,376	5,457	5,538
913	5,620	5,703	5,786	5,870	5,136	6,039	6,124	6,210	6,297	6,384
914	6,471	6,560	6,648	6,738	6,828	6,918	7,009	7,100	7,192	
915	7,379	7,473	7,568	7,663	7,759	7,856	7,009 7,954	8,052	8,151	7,285 8,251
916	8,351	8,451	8,553	8,654	8,756	8,859	8,961	9,065	9,169	9,273
917	9,379	9,485	9,591	9,698	9,806	9,914	10,022	10,131	10,241	10,351
918	10,462	10,573	10,684	10,796	10,909	11,022	11,135	11,249	11,363	11,479
919	11,594	10,373	11,827	11,945	12,063	12,182	12,301	12,421	12,542	12,663
920	12,785	12,907	13,030	13,153	13,277	13,401	13,526	13,652	13,778	13,904
920	14,031	14,159	14,287	14,415	14,544	14,673	14,803	14,934	15,776	15,904
922	15,329	15,462	15,595	15,729	15,864	15,999	16,134	16,271	16,407	16,544
923	16,682	16,820	16,959	17,098	17,238	17,378	17,519	17,660	17,802	17,945
923 924	18,088	18,232	18,377	18,522	18,669	18,815	18,962	19,110	19,259	19,408
925	19,558	19,708	19,860	20,011	20,164	20,317	20,471	20,626	20,781	20,937
925 926	21,094	21,251	21,409	21,568	20,104	20,317	22,047	22,209	22,370	20,937
927 927	22,696	22,860	23,025	23,191	23,358	23,525	23,695	23,865	24,038	24,212
927 928	24,388	24,566	24,745	24,925	25,336 25,107	25,323	25,093 25,473	25,658	25,844	26,031
929	26,220	26,410	26,601	26,794	26,987	27,182	27,379	27,576	27,775	27,975
930	28,176	28,379	28,583	28,788	28,994	29,201	29,409	29,619	29,829	30,041
931	30,253	30,467	30,681	30,896	31,112	31,329	31,547	31,766	31,985	32,206
932	32,427	32,650	32,873	33,097	33,322	33,547	33,774	34,002	34,230	34,460
933	34,691	34,922	35,155	35,389	35,623	35,859	36,095	36,333	36,571	36,811
934	37,051	37,293	37,536	37,779	38,024	38,270	38,517	38,764	39,013	39,262
935	39,513	39,765	40,017	40,271	40,525	40,780	41,037	41,294	41,552	41,811
936	42,071	42,332	42,593	42,856	43,119	43,384	43,649	43,915	44,183	44,451
937	44,720	44,990	45,261	45,532	45,805	46,079	46,353	46,629	46,906	47,185
938	47,464	47,745	48,027	48,310	48,595	48,881	49,167	49,455	49,744	50,034
939	50,325	50,618	50,912	51,207	51,503	51,800	52,099	52,399	52,700	53,002
940	53,305	53,610	53,916	54,223	54,531	54,841	55,152	55,464	55,777	56,092
941	56,407	56,724	57,042	57,362	57,683	58,005	58,329	58,654	58,981	59,308
942	59,637	59,967	60,298	60,631	60,965	61,300	61,636	61,974	62,312	62,652
943	62,993	63,335	63,678	64,023	64,368	64,716	65,064	65,414	65,765	66,118
944	66,472	66,827	67,184	67,541	67,900	68,260	68,621	68,984	69,348	69,713
945	70,079	70,447	70,815	71,185	71,557	71,929	72,303	72,678	73,054	73,432
946	70,079 73,811	70,447 74,190	70,613	74,954	71,337 75,337	71,929 75,722	72,303 76,108	72,076 76,495	76,883	77,273
947	73,611	74,190 78,056	74,371 78,450	74,954 78,844	79,240	79,638	80,036	80,436	80,838	81,240
948		82,049	82,455	82,862	83,271	83,681	84,092	84,505	84,919	85,335
9 1 0	01,044	0 <u>2</u> ,0 4 3	02,400	02,002	00,211	00,001	U -1 ,U32	U - ,505	U T , 9 1 9	00,000

Appendix I (Continued) Possum Kingdom Lake RESERVOIR CAPACITY TABLE

TEXAS WATER DEVELOPMENT BOARD
CAPACITY IN ACRE-FEET
ELEVATION INCREMENT IS ONE TENTH FOOT

June - December 2016 Survey Normal operating level 999.0 feet NGVD29 Top of gates elevation 1,000.0 feet NGVD29

ELEVATION										
in Feet	0.0	0.1	0.2	0.3	0.4	0.5	0.6	0.7	0.8	0.9
949	85,751	86,169	86,589	87,009	87,431	87,853	88,277	88,703	89,129	89,557
950	89,986	90,416	90,847	91,280	91,714	92,149	92,585	93,023	93,461	93,902
951	94,343	94,786	95,230	95,675	96,122	96,570	97,019	97,469	97,921	98,374
952	98,829	99,285	99,742	100,201	100,661	101,123	101,586	102,052	102,518	102,985
953	103,454	103,924	104,395	104,868	105,342	105,817	106,293	106,771	107,251	107,731
954	108,213	108,697	109,182	109,668	110,155	110,644	111,134	111,625	112,118	112,612
955	113,107	113,603	114,101	114,601	115,102	115,603	116,107	116,611	117,117	117,625
956	118,133	118,643	119,154	119,667	120,181	120,696	121,213	121,731	122,250	122,771
957	123,293	123,817	124,342	124,868	125,396	125,925	126,456	126,988	127,521	128,056
958	128,593	129,130	129,669	130,209	130,751	131,294	131,839	132,385	132,932	133,481
959	134,030	134,582	135,134	135,688	136,244	136,800	137,358	137,918	138,479	139,042
960	139,606	140,171	140,738	141,307	141,877	142,448	143,021	143,595	144,171	144,748
961	145,326	145,906	146,488	147,071	147,656	148,242	148,830	149,420	150,010	150,603
962	151,197	151,793	152,391	152,990	153,591	154,193	154,796	155,402	156,009	156,617
963	157,227	157,839	158,452	159,067	159,683	160,300	160,919	161,539	162,161	162,785
964	163,410	164,036	164,664	165,294	165,925	166,558	167,192	167,827	168,464	169,103
965	169,743	170,384	171,028	171,672	172,319	172,966	173,616	174,267	174,920	175,574
966	176,230	176,887	177,547	178,207	178,870	179,533	180,198	180,865	181,534	182,204
967	182,875	183,548	184,223	184,899	185,577	186,256	186,937	187,620	188,303	188,989
968	189,677	190,366	191,057	191,750	192,445	193,142	193,840	194,540	195,242	195,946
969	196,652	197,359	198,069	198,780	199,493	200,208	200,924	201,643	202,364	203,086
970	203,811	204,537	205,266	205,996	206,729	207,463	208,200	208,938	209,678	210,421
971	211,165	211,911	212,660	213,410	214,162	214,916	215,672	216,431	217,191	217,953
972	218,717	219,483	220,252	221,023	221,796	222,570	223,347	224,126	224,907	225,690
973	226,474	227,261	228,049	228,840	229,632	230,426	231,222	232,020	232,820	233,623
974	234,428	235,235	236,044	236,856	237,671	238,487	239,307	240,129	240,953	241,780
975	242,609	243,440	244,274	245,110	245,949	246,789	247,632	248,479	249,327	250,178
976	251,030	251,885	252,743	253,603	254,466	255,331	256,197	257,067	257,939	258,813
977	259,689	260,568	261,450	262,334	263,220	264,109	265,001	265,895	266,792	267,691
978	268,593	269,497	270,404	271,314	272,226	273,141	274,059	274,979	275,902	276,828
979	277,756	278,687	279,621	280,557	281,496	282,437	283,381	284,329	285,278	286,232
980	287,187	288,146	289,108	290,073	291,042	292,014	292,990	293,970	294,952	295,939
981	296,928	297,921	298,917	299,917	300,920	301,927	302,936	303,949	304,965	305,985
982	307,006	308,031	309,059	310,090	311,124	312,161	313,201	314,245	315,292	316,343
983		318,455	319,516	320,580	321,647	322,717	323,790	324,866	325,945	327,028
984	328,113	329,201	330,294	331,388	332,486	333,587	334,692	335,800	336,910	338,025
985	339,142	340,262	341,386	342,513	343,644	344,777	345,914	347,054	348,197	349,344
986	350,492	351,644	352,800	353,958	355,120	356,284	357,452	358,624	359,798	360,975
987	362,155	363,338	364,525	365,715	366,908	368,104	369,303	370,507	371,713	372,923
988	374,135	375,351	376,571	377,793	379,018	380,247	381,478	382,713	383,950	385,191
989	386,435	387,681	388,931	390,184	391,440	392,699	393,962	395,228	396,497	397,771
990	399,047	400,327	401,612	402,899	404,192	405,488	406,788	408,094	409,403	410,717
991	412,036	413,360	414,690	416,024	417,365	418,710	420,061	421,419	422,781	424,150
992	425,524	426,904	428,293	429,688	431,091	432,502	433,920	435,348	436,784	438,229
993	439,682	441,143	442,614	444,092	445,579	447,071	448,569	450,075	451,586	453,104
994	454,628	456,160	457,700	459,245	460,798	462,356	463,920	465,491	467,068	468,652
995	470,242	471,838	473,442	475,050	476,665	478,285	479,911	481,543	483,180	484,824
996	486,471	488,124	489,783	491,446	493,116	494,789	496,467	498,151	499,838	501,531
997	503,227	504,928	506,635	508,346	510,062	511,782	513,507	515,238	516,972	518,712
998	520,455	522,203	523,956	525,713	527,475	529,240	531,010	532,786	534,565	536,350
999	538,139	539,932	541,732	543,536	545,347	547,162	548,984	550,813	552,648	554,491
1,000	556,340									

Appendix J Possum Kingdom Lake RESERVOIR AREA TABLE

TEXAS WATER DEVELOPMENT BOARD

AREA IN ACRES
ELEVATION INCREMENT IS ONE TENTH FOOT

June - December 2016 Survey Normal operating level 999.0 feet NGVD29 Top of gates elevation 1,000.0 feet NGVD29

ELEVATION I	ELEVATION	NCREWENTI	S ONE LENT	1 1001		Top of gate	s elevation 1,0	JUU.U IEEL NG	VDZS	
ELEVATION in Fact	0.0	0.1	0.2	0.3	0.4	0.5	0.6	0.7	0.0	0.0
in Feet 892	0.0	0.1	0.2	0.3	0.4	0.5 0	0.6	0.7	0.8	0.9
893					0	0				
894	0 0	0	0 0	0 0			0	0 0	0 0	0 0
		0			0	0	0		0	
895	0	0	0	1	1	1	1	1	1	1
896	1	1	1	2	2	2	2	2	2	2
897	3	3	3	4	6	8	10	12	14	16
898	17	19	22	25	28	31	35	39	41	44
899	47	49	53	56	59	62	65 65	68	71	73
900	76	78	81	84	88	91	95	100	108	114
901	118	122	126	129	132	136	139	144	149	154
902	158	162	166	170	173	177	182	191	198	203
903	209	214	219	223	227	232	236	242	250	260
904	266	271	276	280	285	290	296	302	307	313
905	320	327	333	341	349	356	362	367	372	377
906	381	385	389	393	397	403	409	416	425	436
907	445	454	464	471	478	485	491	496	502	508
908	514	522	530	537	543	549	555	561	568	574
909	580	586	591	596	601	607	613	619	626	632
910	638	643	648	653	658	663	668	675	681	687
911	693	699	704	710	717	723	730	737	743	751
912	758	765	772	779	785	792	798	804	811	817
913	823	829	834	840	846	852	857	862	867	873
914	879	885	890	896	901	906	911	919	925	932
915	938	944	952	959	966	973	980	986	992	998
916	1,004	1,009	1,013	1,018	1,022	1,027	1,031	1,037	1,043	1,050
917	1,056	1,062	1,067	1,073	1,078	1,083	1,089	1,094	1,099	1,104
918	1,108	1,113	1,118	1,122	1,127	1,132	1,136	1,142	1,147	1,153
919	1,159	1,165	1,173	1,179	1,186	1,191	1,197	1,204	1,209	1,215
920	1,220	1,225	1,230	1,235	1,240	1,246	1,252	1,257	1,263	1,267
921	1,272	1,276	1,281	1,285	1,292	1,298	1,304	1,309	1,315	1,321
922	1,326	1,331	1,337	1,342	1,347	1,353	1,359	1,364	1,369	1,374
923	1,380	1,385	1,390	1,394	1,399	1,403	1,409	1,416	1,424	1,431
924	1,438	1,444	1,451	1,458	1,464	1,470	1,476	1,482	1,488	1,494
925	1,502	1,509	1,515	1,522	1,529	1,536	1,542	1,549	1,557	1,563
926	1,570	1,577	1,583	1,590	1,596	1,602	1,608	1,616	1,622	1,629
927	1,636	1,643	1,652	1,663	1,674	1,686	1,699	1,715	1,732	1,753
928	1,769	1,783	1,796	1,809	1,822	1,833	1,844	1,854	1,865	1,877
929	1,893	1,907	1,921	1,932	1,944	1,956	1,969	1,982	1,993	2,005
930	2,021	2,034	2,045	2,055	2,066	2,077	2,088	2,100	2,110	2,120
931	2,129	2,138	2,148	2,157	2,165	2,174	2,183	2,191	2,202	2,210
932	2,218	2,226	2,235	2,244	2,253	2,262	2,272	2,282	2,292	2,301
933	2,311	2,322	2,332	2,341	2,351	2,360	2,369	2,380	2,390	2,401
934	2,411	2,422	2,432	2,442	2,452	2,462	2,471	2,481	2,491	2,501
935	2,511	2,521	2,530	2,539	2,549	2,558	2,567	2,576	2,586	2,595
936	2,604	2,613	2,622	2,630	2,640	2,649	2,658	2,668	2,677	2,686
937	2,695	2,704	2,713	2,722	2,731	2,741	2,754	2,765	2,778	2,790
938	2,802	2,814	2,826	2,840	2,851	2,861	2,871	2,883	2,895	2,907
939	2,920	2,932	2,944	2,957	2,969	2,980	2,992	3,003	3,015	3,027
940	3,040	3,053	3,066	3,078	3,090	3,102	3,114	3,126	3,138	3,150
941	3,163	3,176	3,191	3,204	3,217	3,231	3,244	3,257	3,270	3,282
942	3,295	3,307	3,319	3,332	3,344	3,357	3,369	3,381	3,392	3,403
943	3,415	3,426	3,438	3,451	3,464	3,479	3,493	3,506	3,520	3,533
944	3,546	3,558	3,570	3,582	3,595	3,607	3,619	3,632	3,644	3,657
945	3,669	3,681	3,694	3,707	3,720	3,732	3,744	3,756	3,768	3,780
946	3,792	3,804	3,816	3,829	3,840	3,853	3,866	3,878	3,891	3,903
947	3,915	3,928	3,941	3,953	3,968	3,981	3,994	4,006	4,018	4,031
948	4,043	4,056	4,068	4,080	4,093	4,108	4,121	4,135	4,148	4,160
0-10	1,040	.,000	.,000	.,000	.,000	.,	.,	.,	.,0	1,100

Appendix J (Continued) Possum Kingdom Lake RESERVOIR AREA TABLE

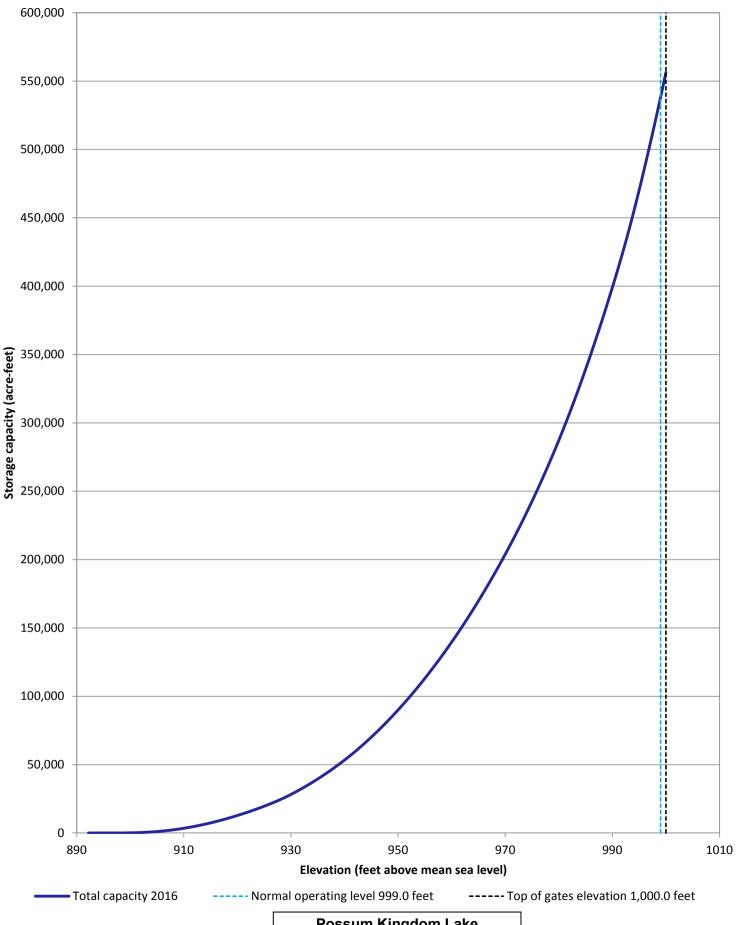
TEXAS WATER DEVELOPMENT BOARD

AREA IN ACRES

June - December 2016 Survey Normal operating level 999.0 feet NGVD29 Top of gates elevation 1,000.0 feet NGVD29

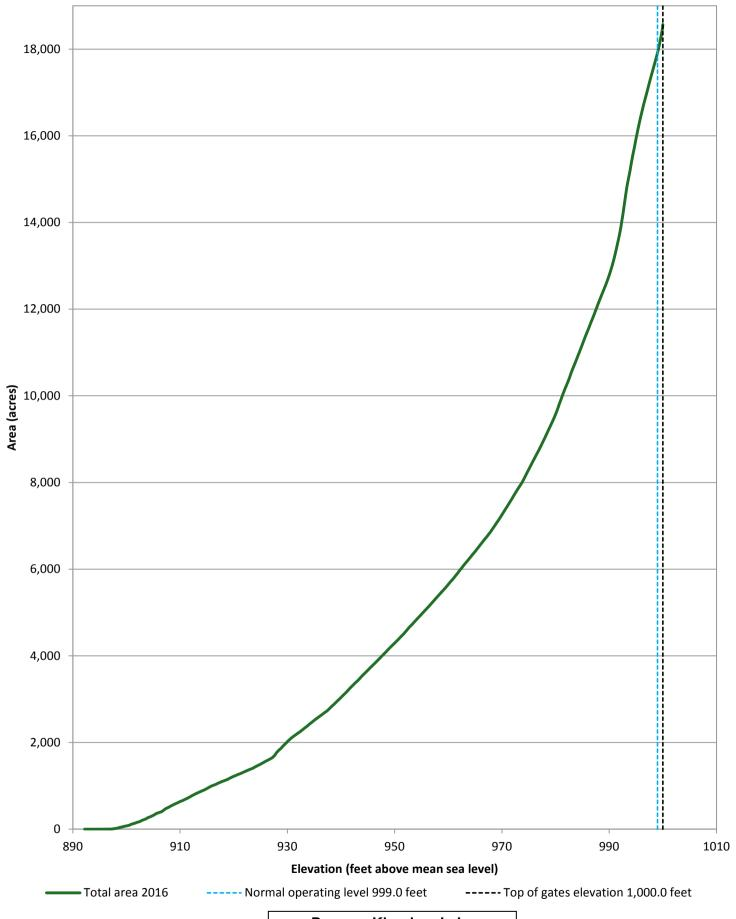
ELEVATION INCREMENT IS ONE TENTH FOOT

ELEVATION	LLLVIIIOIT	IIIOI (EIVIEITI	IO OIVE TEIVI	111001		rop or gate	o cicvation 1,	000.0 1001140		
in Feet	0.0	0.1	0.2	0.3	0.4	0.5	0.6	0.7	0.8	0.9
949	4,173	4,185	4,198	4,210	4,222	4,235	4,247	4,259	4,271	4,282
950	4,295	4,308	4,320	4,332	4,344	4,357	4,369	4,382	4,395	4,408
951	4,421	4,435	4,448	4,461	4,473	4,485	4,497	4,510	4,523	4,540
952	4,554	4,567	4,582	4,596	4,611	4,626	4,642	4,656	4,669	4,682
953	4,694	4,706	4,718	4,731	4,745	4,760	4,773	4,786	4,800	4,813
954	4,827	4,841	4,854	4,867	4,880	4,894	4,907	4,920	4,932	4,945
955	4,959	4,974	4,987	5,000	5,013	5,026	5,040	5,053	5,066	5,079
956	5,093	5,106	5,119	5,132	5,146	5,160	5,174	5,187	5,201	5,215
957	5,229	5,243	5,258	5,272	5,286	5,300	5,313	5,327	5,341	5,355
958	5,369	5,383	5,397	5,411	5,424	5,438	5,451	5,465	5,479	5,492
959	5,506	5,520	5,533	5,547	5,560	5,574	5,588	5,603	5,618	5,633
960	5,648	5,664	5,679	5,693	5,707	5,721	5,735	5,748	5,763	5,777
961	5,793	5,808	5,824	5,840	5,856	5,871	5,886	5,901	5,917	5,935
962	5,952	5,968	5,983	5,998	6,014	6,029	6,046	6,062	6,077	6,093
963	6,109	6,123	6,138	6,153	6,167	6,182	6,196	6,211	6,226	6,243
964	6,258	6,273	6,288	6,304	6,319	6,334	6,349	6,363	6,378	6,392
965	6,408	6,424	6,439	6,455	6,471	6,487	6,502	6,519	6,535	6,552
966	6,568	6,583	6,599	6,614	6,630	6,645	6,661	6,677	6,693	6,708
967	6,723	6,737	6,752	6,768	6,785	6,802	6,817	6,833	6,849	6,866
968	6,884	6,903	6,921	6,939	6,957	6,974	6,993	7,011	7,030	7,049
969	7,067	7,085	7,103	7,120	7,139	7,157	7,176	7,196	7,216	7,235
970	7,256	7,275	7,295	7,315	7,335	7,355	7,374	7,394	7,413	7,432
971	7,452	7,472	7,492	7,512	7,532	7,552	7,572	7,592	7,612	7,632
972	7,653	7,675	7,696	7,717	7,738	7,758	7,778	7,798	7,818	7,837
973	7,857	7,876	7,895	7,914	7,933	7,952	7,971	7,990	8,012	8,037
974	8,060	8,083	8,107	8,131	8,156	8,183	8,207	8,230	8,254	8,278
975	8,302	8,326	8,349	8,373	8,397	8,421	8,447	8,471	8,494	8,517
976	8,541	8,565	8,589	8,613	8,636	8,659	8,682	8,705	8,729	8,753
977	8,778	8,802	8,827	8,852	8,878	8,903	8,929	8,955	8,980	9,005
978	9,030	9,058	9,084	9,110	9,136	9,163	9,190	9,217	9,243	9,269
979	9,296	9,323	9,349	9,375	9,402	9,430	9,457	9,485	9,514	9,544
980	9,574	9,604	9,636	9,669	9,703	9,739	9,778	9,814	9,846	9,878
981	9,912	9,945	9,980	10,014	10,050	10,082	10,112	10,144	10,175	10,204
982	10,233	10,264	10,294	10,324	10,354	10,385	10,419	10,456	10,492	10,529
983	10,562	10,593	10,624	10,654	10,685	10,715	10,746	10,776	10,807	10,839
984	10,870	10,902	10,933	10,964	10,996	11,028	11,061	11,093	11,124	11,156
985 986	11,189 11,506	11,222 11,536	11,255 11,568	11,288 11,600	11,320 11,633	11,353 11,665	11,385 11,696	11,416 11,726	11,445 11,757	11,475 11,787
987	11,818	11,849	11,881				12,012			
988	12,145	12,176	12,207	11,914 12,238	11,947 12,269	11,980 12,300	12,012	12,045 12,361	12,079 12,391	12,113 12,422
989	12,145	12,170	12,207	12,236	12,209	12,300	12,331	12,301	12,391	12,422
990	12,432	12,402	12,861	12,943	12,942	12,009	13,027	13,071	13,117	13,166
991	13,217	13,267	13,321	13,375	13,429	13,485	13,542	13,597	13,655	13,710
992	13,775	13,842	13,915	13,994	14,071	14,146	14,228	14,317	14,404	14,488
993	14,574	14,661	14,746	14,825	14,895	14,140	15,018	15,080	15,144	15,210
994	15,282	15,356	15,426	15,489	15,554	15,618	15,675	15,737	15,144	15,210
995	15,202	15,997	16,056	16,117	16,175	16,232	16,291	16,347	16,401	16,453
996	16,506	16,559	16,610	16,662	16,712	16,760	16,807	16,853	16,899	16,945
997	16,991	17,038	17,086	17,136	17,184	17,231	17,277	17,323	17,369	17,414
998	17,459	17,503	17,548	17,130	17,104	17,682	17,727	17,323	17,819	17,866
999	17,439	17,965	18,018	18,073	18,130	18,191	18,254	18,320	18,387	18,458
1,000	18,568	. , , 5 5 5	. 5,5 10	. 5,575	. 5, 150	. 5, . 5 .	. 5,254	. 5,520	. 5,557	. 5, 100
.,550	. 5,000									



Possum Kingdom Lake
June - December 2016 Survey
Prepared by: TWDB

Appendix K: Capacity curve



Possum Kingdom Lake
June - December 2016 Survey
Prepared by: TWDB

Appendix L: Area curve

