

### SOUTHEAST TEXAS GROUNDWATER CONSERVATION DISTRICT

P.O. BOX 1407 JASPER, TEXAS 75951 PRESIDENT VICE PRESIDENT SEC / TREAS ROGER FUSSELL
OLEN BEAN
BOBBY ROGERS
SAM ASHWORTH
KEITH BARNES
THOMAS HAWTHORNE
CODY JONES
GREG KELLEY
RICK RUSSLER
BILLY TED SMITH
ROBB STAR
WENDY TURNER
M. CHARLES ZIMMERMAN

GENERAL MANAGER GENERAL COUNSEL JOHN M. MARTIN JOHN D. STOVER

April 14, 2022

Jeff Walker
Executive Administrator
Texas Water Development Board
1700 North Congress Avenue
P.O. Box 13231
Austin, TX 78711-3231

Re: Revised and Re-Adopted Management Plan

Dear Mr. Walker:

Per Texas Water Code, §36.1071 and §36.1072 please find enclosed a copy of the following:

- 1. Management Plan with Appendices Revised and Re-adopted on April 14, 2022;
- 2. Resolution 22-01 adopting the revised Management Plan;

n M Martin

- 3. Evidence of properly noticed Public Hearing including;
- 4. Email evidence that the Management Plan was provided to the regional surface water entities within the District (Lower Neches Valley Authority, Sabine River Authority and Angelina and Neches River Authority).

An electronic copy of all the above listed documents has been emailed to Stephen Allen, P.G., Geoscientist, Groundwater Technical Team. Additionally, a copy of the District's Rules is available on the District's website at <a href="https://www.setgcd.org">www.setgcd.org</a>. Should you require any additional documentation, please do not hesitate to contact me.

Sincerely,

John Martin General Manager

# SOUTHEAST TEXAS GROUNDWATER CONSERVATION DISTRICT

### GROUNDWATER MANAGEMENT PLAN 2022



### **Board of Directors**

Roger Fussell, President
Olen Bean, Vice President
Bobby Rogers, Secretary/Treasurer
Sam Ashworth
Wendy Turner
M. Charles Zimmerman
Keith Barnes
Thomas Hawthorne
Cody Jones
Greg Kelley
Rick Russler
Billy Ted Smith
Robb Starr

ADOPTED: November 8, 2007

(Revised and Re-adopted: September 13, 2012)

(Revised and Re-adopted: June 8, 2017) (Revised and Re-adopted: April 14, 2022)



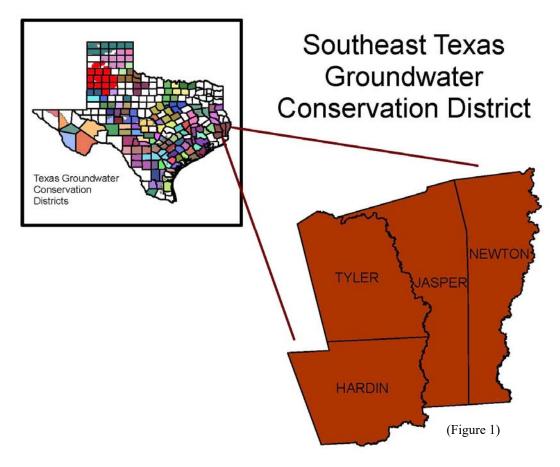
### **Table of Contents**

| 1. | INTRODUCTION/PURPOSE  | 1  |
|----|---|----|
| 2. | DESCRIPTION OF THE DISTRICT   | 2  |
|    | 2.1 Creation and Organization   | 2  |
|    | 2.2 Legal Authority   | 3  |
|    | 2.3 Purpose of Management Plan  | 3  |
|    | 2.4 Rules and Regulations   | 5  |
|    | 2.5 How the District Will Manage Groundwater Supplies   | 6  |
| 3. | GROUNDWATER RESOURCES OF THE DISTRICT TECHNICAL INFORMATION AS REQUIRED BY TEXAS ADMINISTRATIVE CODE                  | 7  |
|    | 3.1 Modeled Available Groundwater   | 7  |
|    | 3.2 Amount of Groundwater Being Used within the District on an Annual Basis   | 10 |
|    | 3.3 Annual Amount of Recharge from Precipitation to the Groundwater Resources within the District                     |    |
|    | 3.4 Annual Amount of Water that Discharges from Aquifers to Springs and Surface Water Bodies                          | 10 |
|    | 3.5 Estimate of the Annual Volume of Flow into the District, Out of the District, a Between Aquifers in the District. |    |
|    | 3.6 Projected Surface Water Supply within the District  | 10 |
|    | 3.7 Projected Total Demand for Water within the District  | 10 |
|    | 3.8 Water Supply Needs  | 10 |
|    | 3.9 Water Management Strategies   | 11 |
| 4. | MANAGEMENT GOALS, PERFORMANCE STANDARDS, MANAGEMENT OBJECTIVES, AND METHODOLOGY                                       | 11 |
|    | 4.1 Providing the Most Efficient Use of Groundwater   | 11 |
|    | 4.2 Controlling and Preventing the Waste of Groundwater in the District   | 12 |
|    | 4.3 Controlling and Preventing Subsidence   | 12 |
|    | 4.4 Addressing Conjunctive Surface Water Management Issues  | 13 |
|    | 4.5 Natural Resource Issues Affecting the Use and Availability of Groundwater or Affected by the Use of Groundwater   |    |
|    | 4.6 Addressing Drought Conditions   | 14 |
|    | 4.7 Addressing Conservation, Recharge Enhancement, Rainwater Harvesting Precipitation Enhancement, or Brush Control   | 15 |

|             | 4.8 Water Supply Needs   |
|-------------|--|
| 5.          | ACTIONS, PROCEDURE, PERFORMANCE, AND AVOIDANCE FOR IMPLEMENTATION OF MANAGEMENT PLAN   |
| APPE        | NDICES:  |
| <u>APPE</u> | NDIX A: Estimated Historical Groundwater Use and 2022 State Water Plan Datasets  |
| <u>APPE</u> | NDIX B: GAM Run 22-002 – Southeast Texas Groundwater Conservation District Management Plan                                     |
| APPE        | NDIX C: GAM Run 16-024 MAG – Modeled Available Groundwater for the Gulf Coast Aquifer System in Groundwater Management Area 14 |
| APPE        | NDIX D: Southeast Texas Groundwater Conservation District Rules  |

#### 1. INTRODUCTION/PURPOSE

The Southeast Texas Groundwater Conservation District (the "District") was created to conserve, preserve, protect, recharge, and prevent the waste of groundwater and to control subsidence caused by the withdrawal of groundwater within its boundaries which are coextensive with the boundaries of Jasper, Newton, Hardin and Tyler Counties, Texas as shown in *Figure 1*. As part of the process of accomplishing its purposes, the District is required to adopt a management plan which, after adoption, must be reviewed and approved by the Texas Water Development Board. The District is located in Groundwater Management Area 14 which covers the Upper Gulf Coast Aquifer. The District is also included in the Region I, Regional Water Planning Group.



#### 2. DESCRIPTION OF THE DISTRICT

2.1 <u>Creation and Organization</u>. The 78<sup>th</sup> Texas Legislature, in its regular session of 2003, enacted Senate Bill 1888 which created the District in Jasper and Newton Counties, subject to approval of a confirmation election. On November 2, 2004 the voters of Jasper and Newton Counties confirmed the creation of the District. Subsequently, the Commissioners' Courts of Hardin and Tyler Counties, Texas, adopted resolutions requesting that Hardin and Tyler County be added to the District. The voters of Hardin and Tyler County confirmed the inclusion of the Counties into the District at an election held on November 8, 2005.

The District is governed by a thirteen (13) member board of directors (the "Board"). The Jasper County Commissioners' Court appoints two directors, one of whom represents rural water utilities and small water supply interests and one director who represents the large industrial groundwater supply interests and large municipal utilities. The Newton County Commissioners' Court appoints two directors, one of whom represents rural water utilities and small municipal water supply interests and one director who represents forestry or agricultural groundwater supply interests in the Counties. Both the Jasper City Council and the Newton City Council each appoint one director. The Hardin County Commissioners' Court appoints three directors, one representing rural water utilities and small municipal groundwater supply interests, one director representing the forestry, industrial, agricultural or landowner groundwater supply interests, and one director representing large municipal groundwater supply interests. The Tyler County Commissioners' Court appoints three directors, one representing rural water utilities and small municipal groundwater supply interests, one director representing the forestry, industrial, agricultural or landowner groundwater supply interests, and one director representing large municipal groundwater supply interests.

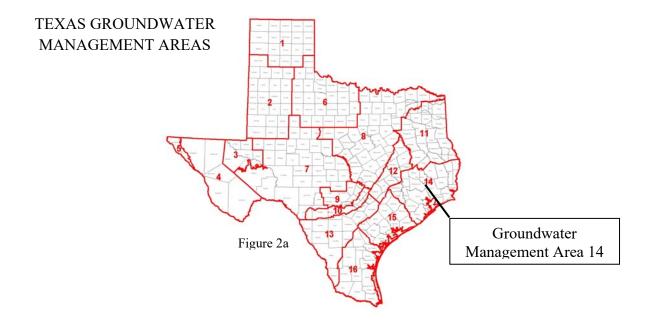
The Commissioners' Courts of Jasper, Newton, Hardin, and Tyler Counties shall jointly appoint one director to represent the forestry, agricultural, or landowner groundwater supply interest. The jointly appointed director shall serve as the presiding officer of the Board.

- Legal Authority. The Act creating the District, Senate Bill 1888, confers upon the District all of the powers of a groundwater conservation district under Texas Water Code Chapter 36, except as limited by the Act. The District was created under Texas Constitution Article 16, Section 59 and is a governmental agency and political subdivision of the State. Senate Bill 1888 prohibits the District from imposing a tax, limits pumpage fees charged by the District to not exceed \$0.01 (one cent) per thousand gallons of groundwater withdrawn for any purpose. The Act further denies the District the power of eminent domain, the power to issue bonds or other obligations that pledge revenue derived from taxation, and the power to purchase groundwater lot rights unless the rights purchased are for conservation purposes and are permanently held in trust not to be produced.
- 2.3 Purpose of Management Plan. The 75<sup>th</sup> Texas Legislature in 1997 enacted Senate Bill 1 ("SB 1") to establish a comprehensive statewide water planning process. In particular, SB 1 contains provisions that required groundwater conservation districts to prepare management plans to identify the water supply resources and water demands that will shape the decisions of each district. SB 1 designed the management plans to include management goals for each district to manage and conserve the groundwater resources within their boundaries.

In 2001, the Texas Legislature enacted Senate Bill 2 ("SB 2") to build on the planning requirements of SB 1 and to further clarify the actions necessary for districts to manage and conserve the groundwater resources of the state of Texas.

The Texas Legislature enacted significant changes to the management of groundwater resources in Texas with the passage of House Bill 1763 ("HB 1763") in 2005. HB 1763 created a long-term planning process in which groundwater conservation district ("GCDs") in each Groundwater Management Area ("GMA") are required to meet and determine the desired future conditions ("DFCs") for groundwater resources within their boundaries by September 1, 2010. HB 1763 also requires that GCDs share their management plans with other GCDs within their respective GMA. The Southeast Texas Groundwater Conservation District is located within GMA 14 along with the following GCDs (see figures 2a and 2b):

Bluebonnet Groundwater Conservation District; Brazoria County Groundwater Conservation District; Lone Star Groundwater Conservation District; and Lower Trinity Groundwater Conservation District



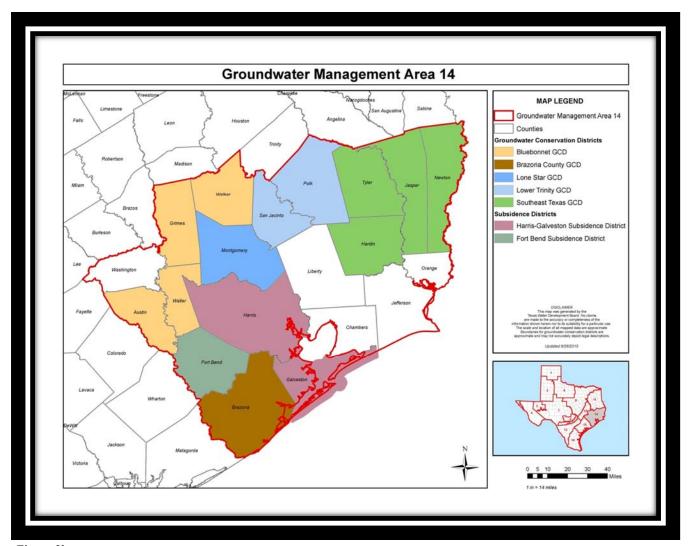


Figure 2b

The Southeast Texas Groundwater Conservation District's management plan satisfies the requirements of SB 1, SB 2, HB 1763, the statutory requirements of Chapter 36 of the Texas Water Code, and the administrative requirements of the Texas Water Development Board's rules.

**2.4** Rules and Regulations. After public notice and a public hearing, the District adopted its substantive rules which became effective July 1, 2005 (amended October 2009, July 2010, April 2012, October 2014, and November 2020). The District also adopted Rules for Hearing which became effective July 1, 2005 (amended November 2020). A copy of the District

Rules, incorporated herein as Appendix D, and Rules for Hearing can be found at the District's website at: http://www.setgcd.org.

2.5 How the District Will Manage Groundwater Supplies: The District's management plan is promulgated under the District's statutory authority to protect private property rights, balance the conservation and development of groundwater to meet the needs of the state, use the best available science in the conservation and development of groundwater and to achieve the following objectives; to provide for conserving, preserving, protecting, and recharging of the groundwater or of a groundwater reservoir of its subdivisions in order to control subsidence, prevent degradation of water quality, or prevent waste of groundwater. The District's orders, rules, regulation, requirements, resolutions, policies, guidelines, or similar measures have been implemented to fulfill these objectives to minimize as far as practicable the drawdown of the water table or the reduction of artesian pressure, to prevent or control subsidence, to prevent interference between wells, to prevent degradation of water quality, and to prevent waste.

Non-Exempt Permits are reviewed individually and independently. The District reviews and analyzes any potential impacts to the groundwater resources. The District requires the submittal of a hydrogeologic report for non-exempt wells with a daily maximum capacity of 250,000 gallons or more as part of the permit application process. In general, the hydrogeologic report is intended to evaluate the impacts of pumping, such as drawdown, impacts to neighboring wells, potential for measurable subsidence and other relevant impacts. The hydrogeologic report must include the results of a simulation of the groundwater availability model of the area for the aquifer in which the well is to be completed. The District's Rules, attached as Appendix D, provide Guidelines for Hydrogeologic Reports setting standards and expectations for the reports.

The data and analyses the hydrogeologic report are used to address production limits, monitoring requirements, and permit conditions.

Controlling and preventing measurable subsidence will be addressed during review and processing of new, renewed, and amended permit applications. Prior to approval of a new Non-Exempt Permit, if the hydrogeological report indicates conditions including compaction of subsurface clay content, aquifer testing or other reliable data demonstrating the potential for measurable subsidence, the District will implement actions to address subsidence that may include (a) permit denial, revocation, suspension, cancellation, modification, or amendment, (b) production limits, (c) spacing requirements, (d) permit conditions requiring extensometer installation, subsidence monitoring and reporting, (e) the establishment of threshold limits that trigger reduces production based on monitoring results and (f) any other action reasonably necessary to control and prevent measurable subsidence. If the District has reason to believe that a Non-Exempt well has the potential to cause measurable subsidence, the District may take all actions it deems necessary to address the potential subsidence.

### 3. GROUNDWATER RESOURCES OF THE DISTRICT AND TECHNICAL INFORMATION AS REQUIRED BY TEXAS ADMINISTRATIVE CODE

The Texas Gulf Coast area includes the Gulf Coast Aquifer System, Yegua-Jackson Aquifer, and the Brazos River Alluvium aquifers. Only the Chicot, Evangeline, Burkeville Confined, Jasper, and the Yegua-Jackson Aquifers are present within the District. The boundaries of these aquifers have been defined by the Texas Water Development Board ("TWDB"). See the TWDB GAM Run 16-024 MAG attached as Appendix C.

3.1 <u>Modeled Available Groundwater ("MAG")</u>. The Texas Water Code defines modeled available groundwater as "the amount of water that the executive administrator

determines may be produced on an average annual basis to achieve a desired future condition established under Texas Water Code §36.108.

On January 5, 2022, as the Members of Groundwater Management Area 14 approved Resolution 2021-10-5 adopting new desired future conditions with the groundwater management area. The desired future conditions that were approved are:

In each county in Groundwater Management Area 14, no less than 70 percent median available drawdown remaining in 2080 or no more than an average of 1.0 additional foot of subsidence between 2009 and 2080.

However, since the Southeast Texas Groundwater Conservation District's management plan must be adopted 90 days prior to expiration (May 10, 2022) and the Texas Water Development Board is not expected to have the modeled available groundwater Report for the new desired future conditions available until late 2022 the District will continue to utilize the current desired future conditions and associated modeled available groundwater Report 16-024 MAG (attached as appendix C) until such time as the new modeled available groundwater report is made available. The District will then amend its management plan to address the new desired future conditions and modeled available groundwater.

The joint planning process set forth in Texas Water Code §36.108 must be collectively conducted by all groundwater conservation districts within the same GMA. The District is a member of GMA 14. GMA 14 adopted DFCs for the Gulf Coast Aquifer System on April 29, 2016:

As provided for by Texas Administrative Code, Rule §356.31(b), GMA 14 declared the following aquifers as non-relevant: Carrizo Sand Aquifer; Queen City Aquifer; Sparta Aquifer; and, Yegua-Jackson Aquifer.

The adopted DFCs were then forwarded to the TWDB for development of the modeled available groundwater ("MAG") calculations. On December 15, 2016 the TWDB issued GAM

Run 16-024 MAG, attached as Appendix C. A summary of the desired future conditions and modeled available groundwater, relative to the Southeast Texas Groundwater Conservation District, are summarized in *Tables 1 - 4*.

# DESIRED FUTURE CONDITION AND MODELED AVAILABLE GROUNDWATER FOR THE SOUTHEAST TEXAS GROUNDWATER CONSERVATION DISTRICT

|               | HARDIN COUNTY  |  |  |  |  |  |
|---------------|--|--|--|--|--|--|
| AQUIFER       | Desired Future Conditions  Average Drawdown in 2070 - feet | Modeled<br>Available<br>Groundwater<br>(AF/yr)<br>2070 |  |  |  |  |
| Chicot        | 21   | 1,262  |  |  |  |  |
| Evangeline    | 27   | 33,665   |  |  |  |  |
| Burkeville    | 29   | 0  |  |  |  |  |
| Jasper        | 89   | 0  |  |  |  |  |
| Yegua-Jackson | *  | N?A  |  |  |  |  |
| TOTAL         |  | 34,927   |  |  |  |  |

| _  | •  |    | -   |
|----|----|----|-----|
| 17 | ηh | 10 | - / |
|    |    |    |     |

Table 3

|               | NEWTON   | COUNTY   |
|---------------|--|--|
| AQUIFER       | Desired Future Conditions  Average Drawdown in 2070 - feet | Modeled<br>Available<br>Groundwater<br>(AF/yr)<br>2070 |
| Chicot        | 35   | 500  |
| Evangeline    | 45   | 21,343   |
| Burkeville    | 44   | 0  |
| Jasper        | 37   | 12,376   |
| Yegua-Jackson | *  | N/A  |
|               |  |  |
| TOTAL         |  | 34,219   |

TOTAL
Table 2

Chicot

Jasper

Evangeline

Burkeville

Yegua-Jackson

**AQUIFER** 

|               | TYLER (  | COUNTY   |
|---------------|--|--|
| AQUIFER       | Desired Future Conditions  Average Drawdown in 2070 - feet | Modeled<br>Available<br>Groundwater<br>(AF/yr)<br>2070 |
| Chicot        | 42   | 0  |
| Evangeline    | 35   | 20,576   |
| Burkeville    | 30   | 1  |
| Jasper        | 62   | 17,634   |
| Yegua-Jackson | *  | N/A  |
|               |  |  |
| TOTAL         |  | 38,211   |

JASPER COUNTY

Modeled

Available Groundwater

(AF/yr)

2070

10,827

40,648

16,008

N/A

67,484

**Desired Future** 

Conditions

Average

Drawdown in

2070 - feet

23

41

46

40

Table 4

<sup>\*</sup>The Yegua-Jackson Aquifer is declared non-relevant within the Southeast Texas Groundwater Conservation District.

- 3.2 <u>Amount of Groundwater Being Used within the District on an Annual Basis.</u>
  Please refer to Appendix A.
- 3.3 Annual Amount of Recharge from Precipitation to the Groundwater

  Resources within the District. Please refer to Appendix B.
- 3.4 Annual Volume of Water that Discharges from the Aquifer to Springs and

  Surface Water Bodies. Please refer to Appendix B.
- 3.5 Estimate of the Annual Volume of Flow into the District, out of the District, and Between Aquifers in the District. Please refer to Appendix B.
- **3.6** Projected Surface Water Supply within the District. Please refer to Appendix A.
- 3.7 <u>Projected Total Demand for Water within the District.</u>Please refer to Appendix A.
- 3.8 Water Supply Needs. The District reviewed, considered, and included the Water Supply Needs from the 2022 State Water Plan, adopted on July 7, 2021, and as provided by the Texas Water Development Board in the Estimated Historical Water User 2022 State Water Plan Datasets Report incorporated herein as Appendix A. The water supply needs as shown in the 2022 State Water Plan for the four counties of the Southeast Texas Groundwater Conservation District are overall nominal. Hardin and Tyler Counties show no water supply needs and Newton County indicates only a very minimal need. The 2022 State Water Plan shows a rather substantive need in Jasper County due to the water needs of the John D. Parker East Texas State Fish Hatchery.

3.9 <u>Water Management Strategies</u>. The District reviewed, considered, and included the Water Management Strategies from the 2022 State Water Plan, adopted on July 7, 2021, and as provided by the Texas Water Development Board in the Estimated Historical Water User 2022 State Water Plan Datasets Report incorporated herein as Appendix A.

Because there is no projected need in Hardin and Tyler Counties, the 2022 State Water Plan Projected Water Management Strategies do no include any strategy for additional water supplies, surface or groundwater, for these counties. The two counties with projected needs, Newton and Jasper, have Projected Water Management Strategies that do not rely on groundwater. The water need for Newton County is met by the Projected Water Management Strategy of obtaining addition surface water from Toledo Bend Reservoir. The strategy to meet the need in Jasper County is to obtain additional surface water from Sam Rayburn Reservoir.

## 4. MANAGEMENT GOALS, PERFORMANCE STANDARDS, MANAGEMENT OBJECTIVES, AND METHODOLOGY

Each year, an annual report will be created by the general manager and staff of the District and will be provided to the members of the Board. The annual report will cover the activities of the District including information on the District's performance in regards to achieving the District's management plan goals and objectives. The annual report will be delivered to the Board within one hundred and eighty (180) days following the completion of the District's fiscal year. A copy of the Annual Report will be kept on file and be made available for public inspection at the District's office upon adoption of the report by the Board.

### 4.1 Providing the Most Efficient Use of Groundwater:

4.1.1 <u>Objective</u> - Each year, the District will require all new exempt or non-exempt wells that are constructed within the boundaries of the District to be registered or permitted with the District in accordance with the District's Rules.

4.1.2 <u>Performance Standard</u> - The number of exempt and non-exempt wells registered or permitted by the District for the year will be incorporated into the District's Annual Report.

### 4.2 <u>Controlling and Preventing the Waste of Groundwater in the District</u>

- 4.2.1 <u>Objectives</u> Each year, the District will make an evaluation of the District Rules to determine whether any amendments are recommended to decrease the amount of waste of groundwater within the District.
- 4.2.2 <u>Performance Standard</u> The District will include a copy of the meeting notice/agenda as well as the minutes of the meeting at which the District Rules were discussed and the determination of whether any amendments to the rules are recommended to prevent the waste of groundwater in the District's Annual Report.
- 4.2.3 <u>Objective</u> Each year, the District will provide information to the public on eliminating and reducing wasteful practices in the use of groundwater by posting an article or newsletter on groundwater waste reduction on the District's website.
- 4.2.4 <u>Performance Standard</u> Each year, a copy of the information provided in the groundwater waste reduction article or newsletter posted on the District's website will be included in the District's Annual Report.

#### 4.3 Controlling and Preventing Subsidence.

4.3.1 Objective – The District has reviewed the pertinent portions (Section 4.1.1 and 4.2.4) of the Texas Water Development Board's subsidence risk report:

Identification of the Vulnerability of the Major and Minor Aquifers of Texas to Subsidence with Regard to Groundwater Pumping, – as well as other sources for

applicability to the Southeast Texas Groundwater Conservation District in an effort to better proactively manage subsidence.

At this time, there are no known occurrences of subsidence within the District. The District proactively strives to prevent subsidence from occurring by applying its Rules, meeting the goals of its management plan, and participating in joint planning efforts in both GMA 14 and the Region I Water Planning Group. Subsidence is one of the main considerations in groundwater management area planning and must be taken into consideration in the desired future conditions process prior to adopting new desired future conditions. The District will participate in this process by attending at least one Groundwater Management Area 14 meeting each year.

- 4.3.1 Performance Standard A copy of the Groundwater Management Area 14's meeting notice/agenda and sign-in sheets (or any other available evidence of attendance) will be included in the District's annual report.
- 4.3.2 Objective Each year, the District will review the data from subsidence monitoring locations within the District boundaries and may pursue installation of additional PAM or CORs subsidence monitoring locations.
- 4.3.2. Performance Standard Each year, a summary of the data related to subsidence monitoring stations within the District and installation of additional sites will be included in the Annual Report submitted to the Board of Directors of the District.

#### 4.4 Addressing Conjunctive Surface Water Management Issues.

4.4.1 <u>Objective</u> - The District will coordinate conjunctive surface water issues with the Angelina and Neches River Authority (ANRA), Lower Neches Valley Authority (LNVA), the Sabine River Authority (SRA), and the East Texas Regional

Water Planning Group (also known as Region I), by either inviting the officials from the Planning Group and river authorities to attend a District meeting at least once a year or by attending at least one of the East Texas Regional Water Planning Group meetings each year.

4.4.2 <u>Performance Standard.</u> - A copy of the invitation letters to the Planning Group and the surface water providers, as well as evidence that the letters have been sent, via either U.S. Postal Service (registered/return receipt) or e-mail will be included in the District's annual report, or a copy of the East Texas Regional Water Planning Group meeting notice(s) and sign in sheet(s) indicating a representative of the District was present will be included in the District's Annual Report.

# 4.5 <u>Natural Resource Issues Affecting the Use and Availability of Groundwater</u> or Affected by the Use of Groundwater.

- **4.**4.1 Objective: The District requires that all water wells used in conjunction with the exploration of hydrocarbons be registered with the District.
- 4.4.2 Performance Standard Each month the Board will be provided information pertaining to any new water well registered and drilled for the purpose of hydrocarbon exploration and a summary of all these wells will be included in the District's Annual Report.

#### 4.6 Addressing Drought Conditions.

4.6.1 <u>Objectives</u> - The District will post an article and/or drought index maps regarding drought conditions in the District at least annually on the District's website.

4.6.2 <u>Performance Standard</u> - A copy of the article and/or drought index maps posted on the District's website regarding drought conditions will be included in the District's annual report.

## 4.7 <u>Addressing Conservation, Recharge Enhancement, Rainwater Harvesting, Precipitation Enhancement, or Brush Control</u>.

Conservation is the only practice which is practicable in the District. The District does not consider recharge enhancement, precipitation enhancement, or brush control to be either necessary or practical at this time. Rainwater harvesting is not necessary due to the very high rainfall rate in the District. Therefore, these four goals are not applicable.

- 4.7.1 <u>Objective</u> The District will annually submit an article regarding water conservation for publication to at least one newspaper of general circulation in Jasper, Newton, Hardin and Tyler Counties.
- 4.7.2 <u>Performance Standard</u> A copy of the article submitted by the District for publication to a newspaper of general circulation in Jasper, Newton, Hardin and Tyler Counties regarding water conservation will be included in the District's annual report.
- 4.7.3 <u>Objective</u> The District will publish and mail or email, at least once annually, an informative flier or newsletter on water conservation and related issues to groundwater use permit holders. A copy of the flier or newsletter shall also be made available on the District's website.
- 4.7.4 <u>Performance Standard</u> A copy of the flier or newsletter on water conservation and related issues, along with the mailing/emailing list of the permit holders to whom it was provided shall be included in the District's annual report.

### 4.8 Addressing in a Quantitative Manner the Desired Future Conditions

- 4.8.1 <u>Objective</u> The District will monitor groundwater conditions within the District by measuring the static water levels in at least fifteen (15) monitor wells annually.
- 4.8.2 <u>Performance Standard</u> The recorded static water levels of the fifteen (15) monitor wells will be included in the District's annual report.

# 5. ACTIONS, PROCEDURES, PERFORMANCE, AVOIDANCE FOR IMPLEMENTATION OF MANAGEMENT PLAN, AND DETAILS ON MANAGING GROUNDWATER SUPPLIES IN THE DISTRICT.

The District will implement the goals and provisions of this management plan as a guideline in its decision making. The District will ensure that its planning efforts, operations, and activities will be consistent with the provisions of this plan.

The District has adopted rules in accordance with Chapter 36 of the Texas Water Code, and all rules will be followed and enforced. The District Rules are available at https://setgcd.org/rules/The District may amend the District Rules as necessary to comply with changes to Chapter 36 of the Texas Water Code or a revised management plan to ensure the best management of groundwater within the District according to present aquifer conditions. The development and enforcement of the district rules will be based on best scientific and technical evidence available to the District.

The District will encourage cooperation and coordination in the implementation of this plan. All operations and activities of the District will be performed in a manner that encourages cooperation with the appropriate state, regional or local water entity.

### **APPENDIX A**

# Estimated Historical Groundwaterater Use And 2022 State Water Plan Datasets:

Texas Water Development Board Groundwater Division Groundwater Technical Assistance Section (512) 462-7317 February 28, 2022

# Estimated Historical Groundwater Use And 2022 State Water Plan Datasets:

Southeast Texas Groundwater Conservation District

Texas Water Development Board
Groundwater Division
Groundwater Technical Assistance Section
stephen.allen@twdb.texas.gov
(512) 463-7317
February 28, 2022

#### GROUNDWATER MANAGEMENT PLAN DATA:

This package of water data reports (part 1 of a 2-part package of information) is being provided to groundwater conservation districts to help them meet the requirements for approval of their five-year groundwater management plan. Each report in the package addresses a specific numbered requirement in the Texas Water Development Board's groundwater management plan checklist. The checklist can be viewed and downloaded from this web address:

http://www.twdb.texas.gov/groundwater/docs/GCD/GMPChecklist0113.pdf

The five reports included in this part are:

- 1. Estimated Historical Groundwater Use (checklist item 2) from the TWDB Historical Water Use Survey (WUS)
- 2. Projected Surface Water Supplies (checklist item 6)
- 3. Projected Water Demands (checklist item 7)
- 4. Projected Water Supply Needs (checklist item 8)
- 5. Projected Water Management Strategies (checklist item 9)

from the 2022 Texas State Water Plan (SWP)

Part 2 of the 2-part package is the groundwater availability model (GAM) report for the District (checklist items 3 through 5). The District should have received, or will receive, this report from the Groundwater Availability Modeling Section. Questions about the GAM can be directed to Dr. Shirley Wade, shirley.wade@twdb.texas.gov, (512) 936-0883.

### **DISCLAIMER:**

The data presented in this report represents the most up to date WUS and 2022 SWP data available as of 2/28/2022. Although it does not happen frequently, either of these datasets are subject to change pending the availability of more accurate WUS data or an amendment to the 2022 SWP. District personnel must review these datasets and correct any discrepancies in order to ensure approval of their groundwater management plan.

The WUS dataset can be verified at this web address:

http://www.twdb.texas.gov/waterplanning/waterusesurvey/estimates/

The 2022 SWP dataset can be verified by contacting Sabrina Anderson (sabrina.anderson@twdb.texas.gov or 512-936-0886).

The values presented in the data tables of this report are county-based. In cases where groundwater conservation districts cover only a portion of one or more counties the data values are modified with an apportioning multiplier to create new values that more accurately represent conditions within district boundaries. The multiplier used in the following formula is a land area ratio: (data value \* (land area of district in county / land area of county)). For two of the four SWP tables (Projected Surface Water Supplies and Projected Water Demands) only the county-wide water user group (WUG) data values (county other, manufacturing, steam electric power, irrigation, mining and livestock) are modified using the multiplier. WUG values for municipalities, water supply corporations, and utility districts are not apportioned; instead, their full values are retained when they are located within the district and eliminated when they are located outside (we ask each district to identify these entity locations).

The remaining SWP tables (Projected Water Supply Needs and Projected Water Management Strategies) are not modified because district-specific values are not statutorily required. Each district needs only "consider" the county values in these tables.

In the WUS table every category of water use (including municipal) is apportioned. Staff determined that breaking down the annual municipal values into individual WUGs was too complex.

TWDB recognizes that the apportioning formula used is not perfect but is the best available process with respect to time and staffing constraints. If a district believes it has data that is more accurate it can add those data to the plan with an explanation of how the data were derived. Apportioning percentages that the TWDB used are listed above each applicable table.

For additional questions regarding this data, please contact Stephen Allen (stephen.allen@twdb.texas.gov or 512-463-7317).

### Estimated Historical Water Use TWDB Historical Water Use Survey (WUS) Data

Groundwater and surface water historical use estimates are currently unavailable for calendar year 2020. TWDB staff anticipates the calculation and posting of these estimates at a later date.

### **HARDIN COUNTY**

### 100% (multiplier)

All values are in acre-feet

| Year | Source | Municipal | Manufacturing | Mining | Steam Electric | Irrigation | Livestock | Total |
|------|--------|-----------|---------------|--------|----------------|------------|-----------|-------|
| 2019 | GW     | 5,396     | 37            | 0      | 0              | 183        | 41        | 5,657 |
|      | SW     | 0         | 0             | 265    | 0              | 0          | 123       | 388   |
| 2018 | GW     | 5,398     | 52            | 0      | 1              | 238        | 41        | 5,730 |
|      | SW     | 0         | 0             | 0      | 0              | 0          | 123       | 123   |
| 2017 | GW     | 5,222     | 36            | 0      | 1              | 176        | 40        | 5,475 |
|      | SW     | 0         | 0             | 0      | 0              | 0          | 120       | 120   |
| 2016 | GW     | 5,528     | 42            | 7      | 1              | 76         | 50        | 5,704 |
|      | SW     | 0         | 0             | 2      | 0              | 94         | 151       | 247   |
| 2015 | GW     | 5,691     | 30            | 0      | 0              | 42         | 50        | 5,813 |
|      | SW     | 0         | 0             | 0      | 0              | 89         | 150       | 239   |
| 2014 | GW     | 5,822     | 30            | 0      | 0              | 18         | 61        | 5,931 |
|      | SW     | 0         | 0             | 0      | 0              | 135        | 184       | 319   |
| 2013 | GW     | 5,901     | 28            | 1      | 0              | 612        | 46        | 6,588 |
|      | SW     | 0         | 0             | 0      | 0              | 165        | 140       | 305   |
| 2012 | GW     | 5,921     | 30            | 0      | 0              | 826        | 35        | 6,812 |
|      | SW     | 0         | 0             | 0      | 0              | 159        | 106       | 265   |
| 2011 | GW     | 6,674     | 35            | 0      | 0              | 1,284      | 52        | 8,045 |
|      | SW     | 0         | 0             | 0      | 0              | 114        | 155       | 269   |
| 2010 | GW     | 6,412     | 40            | 12     | 0              | 1,436      | 52        | 7,952 |
|      | SW     | 0         | 0             | 2      | 0              | 197        | 158       | 357   |
| 2009 | GW     | 5,938     | 51            | 23     | 0              | 866        | 41        | 6,919 |
|      | SW     | 0         | 2             | 3      | 0              | 192        | 124       | 321   |
| 2008 | GW     | 5,733     | 55            | 35     | 0              | 2,245      | 44        | 8,112 |
|      | SW     | 0         | 0             | 4      | 0              | 184        | 133       | 321   |
| 2007 | GW     | 5,680     | 90            | 0      | 0              | 1,769      | 40        | 7,579 |
|      | SW     | 0         | 0             | 0      | 0              | 169        | 120       | 289   |
| 2006 | GW     | 6,002     | 137           | 3      | 0              | 789        | 40        | 6,971 |
|      | SW     | 0         | 0             | 0      | 0              | 189        | 120       | 309   |
| 2005 | GW     | 5,954     | 146           | 3      | 0              | 166        | 40        | 6,309 |
|      | SW     | 0         | 0             | 0      | 0              | 174        | 121       | 295   |
| 2004 | GW     | 5,460     | 200           | 3      | 0              | 136        | 16        | 5,815 |
|      | SW     | 0         | 0             | 0      | 0              | 171        | 136       | 307   |
|      |        |           |               |        |                |            |           |       |

| Year | Source | Municipal | Manufacturing | Mining | Steam Electric | Irrigation | Livestock | Total  |
|------|--------|-----------|---------------|--------|----------------|------------|-----------|--------|
| 2019 | GW     | 3,615     | 46,588        | 0      | 0              | 26         | 109       | 50,338 |
|      | SW     | 5         | 6,023         | 0      | 0              | 117        | 287       | 6,432  |
| 2018 | GW     | 3,963     | 44,057        | 0      | 0              | 33         | 109       | 48,162 |
|      | SW     | 42        | 8,128         | 0      | 0              | 85         | 417       | 8,672  |
| 2017 | GW     | 3,758     | 41,816        | 0      | 0              | 59         | 105       | 45,738 |
|      | SW     | 24        | 6,423         | 0      | 0              | 417        | 410       | 7,274  |
| 2016 | GW     | 3,949     | 46,056        | 0      | 0              | 33         | 109       | 50,147 |
|      | SW     | 520       | 5,963         | 0      | 0              | 622        | 426       | 7,531  |
| 2015 | GW     | 3,860     | 44,069        | 2      | 0              | 25         | 108       | 48,064 |
|      | SW     | 498       | 5,808         | 0      | 0              | 99         | 363       | 6,768  |
| 2014 | GW     | 4,291     | 37,210        | 19     | 0              | 69         | 125       | 41,714 |
|      | SW     | 572       | 7,099         | 2      | 0              | 75         | 288       | 8,036  |
| 2013 | GW     | 4,838     | 39,391        | 1      | 0              | 33         | 124       | 44,387 |
|      | SW     | 538       | 6,582         | 0      | 0              | 110        | 323       | 7,553  |
| 2012 | GW     | 4,924     | 37,435        | 0      | 0              | 110        | 95        | 42,564 |
|      | SW     | 468       | 7,307         | 0      | 0              | 108        | 143       | 8,026  |
| 2011 | GW     | 5,460     | 33,828        | 0      | 0              | 0          | 143       | 39,431 |
|      | SW     | 0         | 8,137         | 0      | 0              | 100        | 548       | 8,785  |
| 2010 | GW     | 5,402     | 36,124        | 13     | 0              | 0          | 144       | 41,683 |
|      | SW     | 0         | 7,798         | 2      | 0              | 0          | 646       | 8,446  |
| 2009 | GW     | 5,061     | 39,400        | 0      | 0              | 0          | 417       | 44,878 |
|      | SW     | 0         | 7,405         | 0      | 0              | 0          | 181       | 7,586  |
| 2008 | GW     | 4,740     | 42,682        | 0      | 0              | 30         | 123       | 47,575 |
|      | SW     | 0         | 7,954         | 0      | 0              | 0          | 641       | 8,595  |
| 2007 | GW     | 4,680     | 44,467        | 0      | 0              | 30         | 197       | 49,374 |
|      | SW     | 0         | 8,419         | 0      | 0              | 0          | 643       | 9,062  |
| 2006 | GW     | 4,823     | 45,740        | 0      | 0              | 36         | 192       | 50,791 |
|      | SW     | 0         | 9,826         | 0      | 0              | 0          | 666       | 10,492 |
| 2005 | GW     | 4,684     | 50,452        | 0      | 0              | 0          | 162       | 55,298 |
|      | SW     | 0         | 139           | 0      | 0              | 0          | 591       | 730    |
| 2004 | GW     | 4,871     | 34,395        | 0      | 0              | 0          | 73        | 39,339 |
| 2001 | SW     | 0         | 14,175        | 0      | 0              | 0          | 647       | 14,822 |
|      |        |           | 1.,1,3        |        |                | <b>U</b>   |           |        |

Page 4 of 16

### **NEWTON COUNTY**

### 100% (multiplier)

All values are in acre-feet

| Year             | Source | Municipal | Manufacturing | Mining | Steam Electric | Irrigation | Livestock | Total        |
|------------------|--------|-----------|---------------|--------|----------------|------------|-----------|--------------|
| 2019             | GW     | 1,583     | 0             | 0      | 0              | 42         | 31        | 1,656        |
|                  | SW     | 0         | 0             | 0      | 6,430          | 0          | 58        | 6,488        |
| 2018             | GW     | 1,597     | 0             | 0      | 0              | 42         | 31        | 1,670        |
|                  | SW     | 0         | 0             | 0      | 6,808          | 0          | 58        | 6,866        |
| 2017             | GW     | 1,553     | 0             | 0      | 0              | 42         | 30        | 1,625        |
|                  | SW     | 0         | 0             | 0      | 5,466          | 0          | 56        | 5,522        |
| 2016             | GW     | 1,593     | 0             | 0      | 0              | 42         | 40        | 1,675        |
|                  | SW     | 0         | 0             | 0      | 3,893          | 0          | 74        | 3,967        |
| 2015             | GW     | 1,552     | 0             | 0      | 0              | 42         | 39        | 1,633        |
|                  | SW     | 0         | 0             | 0      | 5,778          | 0          | 73        | 5,851        |
| 2014             | GW     | 1,682     | 0             | 0      | 0              | 50         | 51        | 1,783        |
|                  | SW     | 0         | 0             | 0      | 0              | 0          | 94        | 94           |
| 2013             | GW     | 1,814     | 0             | 3      | 0              | 83         | 45        | 1,945        |
|                  | SW     | 0         | 0             | 1      | 0              | 0          | 83        | 84           |
| 2012             | GW     | 1,887     | 0             | 0      | 0              | 83         | 30        | 2,000        |
|                  | SW     | 0         | 0             | 0      | 0              | 0          | 57        | 57           |
| 2011             | GW     | 2,185     | 0             | 1      | 0              | 50         | 83        | 2,319        |
|                  | SW     | 0         | 0             | 0      | 0              | 100        | 155       | 255          |
| 2010             | GW     | 2,098     | 52            | 77     | 0              | 137        | 84        | 2,448        |
|                  | SW     | 0         | 0             | 78     | 0              | 0          | 157       | 235          |
| 2009             | GW     | 2,020     | 52            | 73     | 0              | 0          | 37        | 2,182        |
|                  | SW     | 0         | 0             | 75     | 0              | 0          | 68        | 143          |
| 2008             | GW     | 2,116     | 52            | 69     | 0              | 0          | 37        | 2,274        |
|                  | SW     | 0         | 0             | 72     | 0              | 0          | 68        | 140          |
| 2007             | GW     | 2,197     | 52            | 0      | 0              | 50         | 49        | 2,348        |
|                  | SW     | 0         | 0             | 0      | 0              | 317        | 90        | 407          |
| 2006             | GW     | 2,341     | 32            | 0      | 0              | 264        | 49        | 2,686        |
| _500             | SW     | 0         | 0             | 0      | 0              | 111        | 90        | 201          |
| 2005             | GW     | 4,297     | 7             | 0      | 0              | 248        | 43        | 4,595        |
| 2003             | SW     | ۰,237     | 0             | 0      | 0              | 127        | 79        | 206          |
| 2004             | GW     | 2,110     |               | 0      | 0              | 292        | 51        |              |
| 200 <del>4</del> | SW     | 2,110     | 61<br>236     | 0      | 0              | 292        | 51<br>77  | 2,514<br>521 |
|                  |        | U         | 230           | U      | U              | 208        | //        | 521          |

| Year | Source | Municipal | Manufacturing | Mining | Steam Electric | Irrigation | Livestock | Total |
|------|--------|-----------|---------------|--------|----------------|------------|-----------|-------|
| 2019 | GW     | 3,788     | 106           | 27     | 0              | 267        | 54        | 4,242 |
|      | SW     | 0         | 0             | 7      | 0              | 0          | 214       | 221   |
| 2018 | GW     | 3,893     | 29            | 1      | 3              | 260        | 54        | 4,240 |
|      | SW     | 0         | 0             | 0      | 0              | 0          | 214       | 214   |
| 2017 | GW     | 3,753     | 0             | 32     | 0              | 256        | 52        | 4,093 |
|      | SW     | 0         | 0             | 8      | 0              | 0          | 208       | 216   |
| 2016 | GW     | 3,713     | 0             | 2      | 0              | 276        | 47        | 4,038 |
|      | SW     | 0         | 0             | 1      | 0              | 0          | 190       | 191   |
| 2015 | GW     | 3,793     | 0             | 0      | 0              | 293        | 47        | 4,133 |
|      | SW     | 0         | 0             | 0      | 0              | 0          | 187       | 187   |
| 2014 | GW     | 3,850     | 0             | 0      | 0              | 313        | 45        | 4,208 |
|      | SW     | 0         | 0             | 0      | 0              | 0          | 182       | 182   |
| 2013 | GW     | 4,255     | 0             | 0      | 0              | 258        | 43        | 4,556 |
|      | SW     | 0         | 0             | 0      | 0              | 92         | 172       | 264   |
| 2012 | GW     | 4,430     | 0             | 0      | 0              | 279        | 42        | 4,751 |
|      | SW     | 0         | 0             | 0      | 0              | 0          | 167       | 167   |
| 2011 | GW     | 4,851     | 0             | 0      | 0              | 437        | 60        | 5,348 |
|      | SW     | 0         | 0             | 0      | 0              | 0          | 239       | 239   |
| 2010 | GW     | 4,458     | 0             | 14     | 0              | 393        | 59        | 4,924 |
|      | SW     | 0         | 0             | 1      | 0              | 0          | 236       | 237   |
| 2009 | GW     | 4,012     | 2             | 18     | 0              | 0          | 80        | 4,112 |
|      | SW     | 0         | 0             | 2      | 0              | 675        | 320       | 997   |
| 2008 | GW     | 3,232     | 2             | 22     | 0              | 19         | <br>46    | 3,321 |
|      | SW     | 0         | 0             | 3      | 0              | 0          | 186       | 189   |
| 2007 | GW     | 3,834     | 1             | 0      | 0              | 175        | 60        | 4,070 |
|      | SW     | 0         | 0             | 0      | 0              | 0          | 239       | 239   |
| 2006 | GW     | 3,480     | 1             | 0      | 0              | 500        | 56        | 4,037 |
|      | SW     | 0         | 0             | 0      | 0              | 0          | 225       | 225   |
| 2005 | GW     | 3,337     | 4             | 0      | 0              | 500        | 46        | 3,887 |
|      | SW     | 0         | 0             | 0      | 0              | 0          | 185       | 185   |
| 2004 | GW     | 3,129     | 5             | 0      | 0              | 434        | 87        | 3,655 |
| 2001 | SW     | 0         | 0             | 0      | 0              | 0          | 130       | 130   |
|      |        |           |               |        | <u>_</u>       |            |           |       |

Page 6 of 16

### Projected Surface Water Supplies TWDB 2022 State Water Plan Data

| HARI | DIN COUNTY                   |                | 100% (m  | nultiplier) |        |        | All valu | ies are in a | acre-feet |
|------|------------------------------|----------------|--|-------------|--------|--------|----------|--------------|-----------|
| RWPG | WUG                          | WUG Basin      | Source Name  | 2020        | 2030   | 2040   | 2050     | 2060         | 2070      |
| I    | IRRIGATION, HARDIN           | NECHES         | NECHES RUN-OF-<br>RIVER                                | 57          | 57     | 57     | 57       | 57           | 57        |
| Ι    | LIVESTOCK, HARDIN            | NECHES         | NECHES LIVESTOCK<br>LOCAL SUPPLY                       | 155         | 155    | 155    | 155      | 155          | 155       |
|      | Sum of Projected             | d Surface Wate | er Supplies (acre-feet)                                | 212         | 212    | 212    | 212      | 212          | 212       |
| JASP | ER COUNTY                    |                | 100% (m  | nultiplier) |        |        | All valu | ues are in a | acre-feet |
| RWPG | WUG                          | WUG Basin      | Source Name  | 2020        | 2030   | 2040   | 2050     | 2060         | 2070      |
| I    | LIVESTOCK, JASPER            | NECHES         | NECHES LIVESTOCK<br>LOCAL SUPPLY                       | 332         | 332    | 332    | 332      | 332          | 332       |
| Ι    | LIVESTOCK, JASPER            | SABINE         | SABINE LIVESTOCK<br>LOCAL SUPPLY                       | 215         | 215    | 215    | 215      | 215          | 215       |
| Ι    | MANUFACTURING,<br>JASPER     | NECHES         | NECHES RUN-OF-<br>RIVER                                | 546         | 546    | 546    | 546      | 546          | 546       |
| Ι    | MANUFACTURING,<br>JASPER     | NECHES         | SAM RAYBURN-<br>STEINHAGEN<br>LAKE/RESERVOIR<br>SYSTEM | 45,841      | 57,200 | 57,200 | 57,200   | 57,200       | 57,200    |
| Ι    | MANUFACTURING,<br>JASPER     | SABINE         | NECHES RUN-OF-<br>RIVER                                | 2           | 2      | 2      | 2        | 2            | 2         |
| Ι    | MANUFACTURING,<br>JASPER     | SABINE         | SAM RAYBURN-<br>STEINHAGEN<br>LAKE/RESERVOIR<br>SYSTEM | 132         | 164    | 164    | 164      | 164          | 164       |
|      | Sum of Projected             | d Surface Wate | er Supplies (acre-feet)                                | 47,068      | 58,459 | 58,459 | 58,459   | 58,459       | 58,459    |
| NEW  | TON COUNTY                   |                | 100% (m  | nultiplier) |        |        | All valu | ues are in a | acre-feet |
| RWPG | WUG                          | WUG Basin      | Source Name  | 2020        | 2030   | 2040   | 2050     | 2060         | 2070      |
| I    | IRRIGATION, NEWTON           | SABINE         | SABINE RUN-OF-<br>RIVER                                | 50          | 50     | 50     | 50       | 50           | 50        |
| Ι    | LIVESTOCK, NEWTON            | SABINE         | SABINE LIVESTOCK<br>LOCAL SUPPLY                       | 155         | 155    | 155    | 155      | 155          | 155       |
| Ι    | MANUFACTURING,<br>NEWTON     | SABINE         | SABINE RUN-OF-<br>RIVER                                | 135         | 135    | 135    | 135      | 135          | 135       |
| I    | MINING, NEWTON               | SABINE         | SABINE OTHER<br>LOCAL SUPPLY                           | 158         | 158    | 158    | 158      | 158          | 158       |
| I    | STEAM ELECTRIC POWER, NEWTON | SABINE         | SABINE RUN-OF-<br>RIVER                                | 13,442      | 13,442 | 13,442 | 13,442   | 13,442       | 13,442    |

13,940

13,940

13,940

13,940

13,940

13,940

**Sum of Projected Surface Water Supplies (acre-feet)** 

| TYLE | R COUNTY                       |                 | 100% (m  | ultiplier) |       |       | All valu | es are in a | cre-feet |
|------|--------------------------------|-----------------|--|------------|-------|-------|----------|-------------|----------|
| RWPG | WUG                            | WUG Basin       | Source Name  | 2020       | 2030  | 2040  | 2050     | 2060        | 2070     |
| I    | IRRIGATION, TYLER              | NECHES          | NECHES RUN-OF-<br>RIVER                                | 88         | 88    | 88    | 88       | 88          | 88       |
| I    | LIVESTOCK, TYLER               | NECHES          | NECHES LIVESTOCK<br>LOCAL SUPPLY                       | 239        | 239   | 239   | 239      | 239         | 239      |
| I    | MINING, TYLER                  | NECHES          | NECHES OTHER<br>LOCAL SUPPLY                           | 8          | 8     | 8     | 8        | 8           | 8        |
| I    | STEAM ELECTRIC<br>POWER, TYLER | NECHES          | SAM RAYBURN-<br>STEINHAGEN<br>LAKE/RESERVOIR<br>SYSTEM | 838        | 838   | 838   | 838      | 838         | 838      |
| I    | WOODVILLE                      | NECHES          | SAM RAYBURN-<br>STEINHAGEN<br>LAKE/RESERVOIR<br>SYSTEM | 4,762      | 4,762 | 4,762 | 4,762    | 4,762       | 4,762    |
|      | Sum of Projecto                | ed Surface Wate | r Supplies (acre-feet)                                 | 5,935      | 5,935 | 5,935 | 5,935    | 5,935       | 5,935    |

# Projected Water Demands TWDB 2022 State Water Plan Data

Please note that the demand numbers presented here include the plumbing code savings found in the Regional and State Water Plans.

| HARI | DIN COUNTY   | 100% (multiplier) |       |       | All valu | 678 681  10 10  138 141  989 989  234 234  9 10  196 196  2 2  3,032 3,137  45 45  12 12  604 619  913 919 |       |       |
|------|--|-------------------|-------|-------|----------|--|-------|-------|
| RWPG | WUG  | WUG Basin         | 2020  | 2030  | 2040     | 2050   | 2060  | 2070  |
| I    | COUNTY-OTHER, HARDIN   | NECHES            | 699   | 686   | 674      | 678  | 681   | 687   |
| I    | COUNTY-OTHER, HARDIN   | TRINITY           | 11    | 10    | 10       | 10   | 10    | 10    |
| I    | HARDIN COUNTY WCID 1   | NECHES            | 131   | 134   | 136      | 138  | 141   | 143   |
| I    | IRRIGATION, HARDIN   | NECHES            | 989   | 989   | 989      | 989  | 989   | 989   |
| I    | KOUNTZE  | NECHES            | 255   | 246   | 238      | 234  | 234   | 234   |
| I    | LAKE LIVINGSTON WSC  | TRINITY           | 7     | 8     | 8        | 9  | 10    | 11    |
| I    | LIVESTOCK, HARDIN  | NECHES            | 196   | 196   | 196      | 196  | 196   | 196   |
| I    | LIVESTOCK, HARDIN  | TRINITY           | 2     | 2     | 2        | 2  | 2     | 2     |
| I    | LUMBERTON MUD  | NECHES            | 2,610 | 2,805 | 2,929    | 3,032  | 3,137 | 3,222 |
| I    | MANUFACTURING, HARDIN  | NECHES            | 40    | 45    | 45       | 45   | 45    | 45    |
| I    | MINING, HARDIN   | NECHES            | 12    | 12    | 12       | 12   | 12    | 12    |
| I    | NORTH HARDIN WSC   | NECHES            | 543   | 561   | 586      | 604  | 619   | 630   |
| I    | SILSBEE  | NECHES            | 944   | 931   | 918      | 913  | 919   | 925   |
| I    | SOUR LAKE  | NECHES            | 279   | 285   | 288      | 292  | 297   | 301   |
| I    | STEAM ELECTRIC POWER,<br>HARDIN  | NECHES            | 1     | 1     | 1        | 1  | 1     | 1     |
| I    | WEST HARDIN WSC  | NECHES            | 235   | 236   | 237      | 237  | 238   | 238   |
| I    | WEST HARDIN WSC  | TRINITY           | 3     | 3     | 3        | 3  | 3     | 3     |
| I    | WILDWOOD POA   | NECHES            | 156   | 160   | 162      | 164  | 166   | 168   |
|      | I MINING, HARDIN NECHES I NORTH HARDIN WSC NECHES I SILSBEE NECHES I SOUR LAKE NECHES I STEAM ELECTRIC POWER, NECHES HARDIN I WEST HARDIN WSC NECHES I WEST HARDIN WSC TRINITY |                   |       | 7,310 | 7,434    | 7,559  | 7,700 | 7,817 |

| <b>JASP</b> | JASPER COUNTY         |                  | 100% (multiplier) |        |        | All valu | es are in a | acre-feet |
|-------------|-----------------------|------------------|-------------------|--------|--------|----------|-------------|-----------|
| RWPG        | WUG                   | <b>WUG Basin</b> | 2020              | 2030   | 2040   | 2050     | 2060        | 2070      |
| I           | BROOKELAND FWSD       | NECHES           | 39                | 38     | 37     | 36       | 36          | 36        |
| I           | COUNTY-OTHER, JASPER  | NECHES           | 877               | 861    | 836    | 821      | 817         | 817       |
| I           | COUNTY-OTHER, JASPER  | SABINE           | 821               | 806    | 784    | 769      | 766         | 766       |
| I           | IRRIGATION, JASPER    | NECHES           | 94                | 94     | 94     | 94       | 94          | 94        |
| I           | IRRIGATION, JASPER    | SABINE           | 57                | 57     | 57     | 57       | 57          | 57        |
| I           | JASPER                | NECHES           | 1,963             | 1,963  | 1,937  | 1,918    | 1,915       | 1,915     |
| I           | JASPER COUNTY WCID 1  | SABINE           | 204               | 192    | 188    | 188      | 188         | 188       |
| I           | KIRBYVILLE            | SABINE           | 402               | 401    | 395    | 391      | 390         | 390       |
| I           | LIVESTOCK, JASPER     | NECHES           | 6,354             | 6,354  | 6,354  | 6,354    | 6,354       | 6,354     |
| I           | LIVESTOCK, JASPER     | SABINE           | 3,646             | 3,646  | 3,646  | 3,646    | 3,646       | 3,646     |
| I           | MANUFACTURING, JASPER | NECHES           | 45,841            | 57,200 | 57,200 | 57,200   | 57,200      | 57,200    |
|             |                       |                  |                   |        |        |          |             |           |

Estimated Historical Water Use and 2022 State Water Plan Dataset:

Southeast Texas Groundwater Conservation District

February 28, 2022

| I | MANUFACTURING, JASPER                  | SABINE                       | 132    | 164    | 164    | 164    | 164    | 164    |
|---|--|------------------------------|--------|--------|--------|--------|--------|--------|
| I | MAURICEVILLE SUD                       | SABINE                       | 30     | 30     | 30     | 30     | 30     | 30     |
| I | MINING, JASPER                         | NECHES                       | 70     | 56     | 42     | 27     | 13     | 7      |
| I | MINING, JASPER                         | SABINE                       | 78     | 62     | 46     | 31     | 15     | 7      |
| I | RAYBURN COUNTRY MUD                    | NECHES                       | 178    | 174    | 170    | 167    | 167    | 167    |
| I | RURAL WSC                              | NECHES                       | 107    | 105    | 102    | 101    | 100    | 100    |
| I | SOUTH JASPER COUNTY WSC                | NECHES                       | 31     | 30     | 28     | 28     | 28     | 28     |
| I | SOUTH JASPER COUNTY WSC                |                              | 88     | 84     | 82     | 82     | 82     | 82     |
| I | UPPER JASPER COUNTY<br>WATER AUTHORITY | NECHES                       | 145    | 143    | 140    | 139    | 139    | 139    |
| I | UPPER JASPER COUNTY<br>WATER AUTHORITY | SABINE                       | 55     | 55     | 54     | 53     | 53     | 53     |
|   | Sum of Projecte                        | ed Water Demands (acre-feet) | 61,212 | 72,515 | 72,386 | 72,296 | 72,254 | 72,240 |

| NEW  | TON COUNTY                                 | 100% (multip | 100% (multiplier) |       |       | All values are in acre-fee |       |       |
|------|--|--------------|-------------------|-------|-------|----------------------------|-------|-------|
| RWPG | WUG  | WUG Basin    | 2020              | 2030  | 2040  | 2050                       | 2060  | 2070  |
| I    | BROOKELAND FWSD                            | SABINE       | 104               | 101   | 99    | 97                         | 97    | 97    |
| I    | COUNTY-OTHER, NEWTON                       | SABINE       | 886               | 846   | 811   | 803                        | 800   | 800   |
| I    | IRRIGATION, NEWTON                         | SABINE       | 101               | 101   | 101   | 101                        | 101   | 101   |
| I    | LIVESTOCK, NEWTON                          | SABINE       | 168               | 168   | 168   | 168                        | 168   | 168   |
| I    | MANUFACTURING, NEWTON                      | SABINE       | 52                | 56    | 56    | 56                         | 56    | 56    |
| I    | MAURICEVILLE SUD                           | SABINE       | 27                | 26    | 26    | 26                         | 26    | 26    |
| I    | MINING, NEWTON                             | SABINE       | 429               | 373   | 279   | 209                        | 146   | 107   |
| I    | NEWTON                                     | SABINE       | 443               | 433   | 425   | 421                        | 420   | 420   |
| Ι    | SOUTH NEWTON WSC                           | SABINE       | 167               | 167   | 167   | 167                        | 167   | 167   |
| I    | STEAM ELECTRIC POWER,<br>NEWTON            | SABINE       | 5,778             | 5,778 | 5,778 | 5,778                      | 5,778 | 5,778 |
|      | Sum of Projected Water Demands (acre-feet) |              | 8,155             | 8,049 | 7,910 | 7,826                      | 7,759 | 7,720 |

| TYLER COUNTY |                                | 100% (multiplier) |      |      | All values are in acre-feet |      |      |      |  |
|--------------|--------------------------------|-------------------|------|------|-----------------------------|------|------|------|--|
| RWPG         | WUG                            | WUG Basin         | 2020 | 2030 | 2040                        | 2050 | 2060 | 2070 |  |
| I            | CHESTER WSC                    | NECHES            | 151  | 151  | 151                         | 152  | 154  | 155  |  |
| Ι            | COLMESNEIL                     | NECHES            | 252  | 247  | 243                         | 241  | 241  | 241  |  |
| Ι            | COUNTY-OTHER, TYLER            | NECHES            | 793  | 764  | 736                         | 719  | 714  | 711  |  |
| I            | CYPRESS CREEK WSC              | NECHES            | 117  | 115  | 113                         | 112  | 112  | 112  |  |
| Ι            | IRRIGATION, TYLER              | NECHES            | 354  | 354  | 354                         | 354  | 354  | 354  |  |
| I            | LAKE LIVINGSTON WSC            | NECHES            | 2    | 2    | 2                           | 3    | 3    | 3    |  |
| Ι            | LIVESTOCK, TYLER               | NECHES            | 249  | 249  | 249                         | 249  | 249  | 249  |  |
| I            | MINING, TYLER                  | NECHES            | 160  | 198  | 150                         | 103  | 55   | 29   |  |
| I            | MOSCOW WSC                     | NECHES            | 2    | 2    | 3                           | 3    | 3    | 3    |  |
| I            | STEAM ELECTRIC POWER,<br>TYLER | NECHES            | 200  | 200  | 200                         | 200  | 200  | 200  |  |
| Ι            | TYLER COUNTY WSC               | NECHES            | 660  | 638  | 617                         | 606  | 604  | 604  |  |
| I            | WARREN WSC                     | NECHES            | 185  | 180  | 175                         | 173  | 172  | 172  |  |
| I            | WILDWOOD POA                   | NECHES            | 116  | 119  | 120                         | 122  | 123  | 125  |  |

Estimated Historical Water Use and 2022 State Water Plan Dataset:

Southeast Texas Groundwater Conservation District

February 28, 2022

WOODVILLE Ι **NECHES** 1,241 1,218 1,196 1,184 1,182 1,182 4,140 **Sum of Projected Water Demands (acre-feet)** 4,482 4,437 4,309 4,221 4,166

### Projected Water Supply Needs TWDB 2022 State Water Plan Data

Negative values (in red) reflect a projected water supply need, positive values a surplus.

| HARI | DIN COUNTY                      |           |      |      |      | All value | es are in a | cre-feet |
|------|---------------------------------|-----------|------|------|------|-----------|-------------|----------|
| RWPG | WUG                             | WUG Basin | 2020 | 2030 | 2040 | 2050      | 2060        | 2070     |
| I    | COUNTY-OTHER, HARDIN            | NECHES    | 4    | 3    | 3    | 3         | 3           | 3        |
| Ι    | COUNTY-OTHER, HARDIN            | TRINITY   | 5    | 6    | 6    | 6         | 6           | 6        |
| Ι    | HARDIN COUNTY WCID 1            | NECHES    | 102  | 99   | 97   | 95        | 92          | 90       |
| Ι    | IRRIGATION, HARDIN              | NECHES    | 0    | 0    | 0    | 0         | 0           | 0        |
| Ι    | KOUNTZE                         | NECHES    | 0    | 0    | 0    | 0         | 0           | 0        |
| Ι    | LAKE LIVINGSTON WSC             | TRINITY   | 3    | 3    | 4    | 3         | 3           | 2        |
| Ι    | LIVESTOCK, HARDIN               | NECHES    | 18   | 18   | 18   | 18        | 18          | 18       |
| I    | LIVESTOCK, HARDIN               | TRINITY   | 0    | 0    | 0    | 0         | 0           | 0        |
| I    | LUMBERTON MUD                   | NECHES    | 0    | 0    | 0    | 0         | 0           | 0        |
| I    | MANUFACTURING, HARDIN           | NECHES    | 6    | 6    | 6    | 6         | 6           | 6        |
| I    | MINING, HARDIN                  | NECHES    | 0    | 0    | 0    | 0         | 0           | 0        |
| I    | NORTH HARDIN WSC                | NECHES    | 0    | 0    | 0    | 0         | 0           | 0        |
| I    | SILSBEE                         | NECHES    | 673  | 686  | 699  | 704       | 698         | 692      |
| I    | SOUR LAKE                       | NECHES    | 95   | 89   | 86   | 82        | 77          | 73       |
| I    | STEAM ELECTRIC POWER,<br>HARDIN | NECHES    | 0    | 0    | 0    | 0         | 0           | 0        |
| I    | WEST HARDIN WSC                 | NECHES    | 3    | 3    | 3    | 3         | 3           | 3        |
| I    | WEST HARDIN WSC                 | TRINITY   | 0    | 0    | 0    | 0         | 0           | 0        |
| Ι    | WILDWOOD POA                    | NECHES    | 0    | 0    | 0    | 0         | 0           | 0        |

| <b>JASP</b> | ER COUNTY             |           |        |        | All valu | es are in a | cre-feet |        |
|-------------|-----------------------|-----------|--------|--------|----------|-------------|----------|--------|
| RWPG        | WUG                   | WUG Basin | 2020   | 2030   | 2040     | 2050        | 2060     | 2070   |
| I           | BROOKELAND FWSD       | NECHES    | 0      | 0      | 0        | 0           | 0        | 0      |
| I           | COUNTY-OTHER, JASPER  | NECHES    | 319    | 307    | 291      | 280         | 278      | 278    |
| Ι           | COUNTY-OTHER, JASPER  | SABINE    | 187    | 163    | 113      | 87          | 81       | 81     |
| Ι           | IRRIGATION, JASPER    | NECHES    | 0      | 0      | 0        | 0           | 0        | 0      |
| I           | IRRIGATION, JASPER    | SABINE    | 0      | 0      | 0        | 0           | 0        | 0      |
| I           | JASPER                | NECHES    | 0      | 0      | 26       | 45          | 48       | 48     |
| I           | JASPER COUNTY WCID 1  | SABINE    | 0      | 0      | 0        | 0           | 0        | 0      |
| I           | KIRBYVILLE            | SABINE    | 0      | 0      | 0        | 0           | 0        | 0      |
| I           | LIVESTOCK, JASPER     | NECHES    | -5,577 | -5,577 | -5,577   | -5,577      | -5,577   | -5,577 |
| I           | LIVESTOCK, JASPER     | SABINE    | -3,355 | -3,355 | -3,355   | -3,355      | -3,355   | -3,355 |
| I           | MANUFACTURING, JASPER | NECHES    | 31,776 | 31,777 | 31,777   | 31,777      | 31,777   | 31,777 |
| I           | MANUFACTURING, JASPER | NECHES    | 31,776 | 31,777 | 31,777   | 31,777      | 31,777   | 31,77  |

Estimated Historical Water Use and 2022 State Water Plan Dataset: Southeast Texas Groundwater Conservation District February 28, 2022

**Sum of Projected Water Supply Needs (acre-feet)** 

|   | Sum of Projected W                     | ater Supply Needs (acre-feet) | -8.932 | -8.932 | -8.932 | -8.932 | -8.932 | -8.932 |
|---|--|-------------------------------|--------|--------|--------|--------|--------|--------|
| I | UPPER JASPER COUNTY<br>WATER AUTHORITY | SABINE                        | 0      | 0      | 0      | 0      | 0      | 0      |
| I | UPPER JASPER COUNTY<br>WATER AUTHORITY | NECHES                        | 0      | 0      | 0      | 0      | 0      | 0      |
| I | SOUTH JASPER COUNTY WSC                | SABINE                        | 0      | 0      | 0      | 0      | 0      | 0      |
| I | SOUTH JASPER COUNTY WSC                |                               | 0      | 0      | 0      | 0      | 0      | 0      |
| I | RURAL WSC                              | NECHES                        | 143    | 145    | 148    | 149    | 150    | 150    |
| I | RAYBURN COUNTRY MUD                    | NECHES                        | 333    | 337    | 341    | 344    | 344    | 344    |
| I | MINING, JASPER                         | SABINE                        | 0      | 0      | 0      | 0      | 0      | 1      |
| I | MINING, JASPER                         | NECHES                        | 0      | 0      | 0      | 0      | 0      | 1      |
| I | MAURICEVILLE SUD                       | SABINE                        | 43     | 43     | 41     | 40     | 38     | 38     |
| I | MANUFACTURING, JASPER                  | SABINE                        | 92     | 91     | 91     | 91     | 91     | 91     |
|   |  |                               |        |        |        |        |        |        |

### **NEWTON COUNTY**

All values are in acre-feet

| RWPG | WUG                             | WUG Basin                      | 2020  | 2030  | 2040  | 2050  | 2060  | 2070  |
|------|---------------------------------|--------------------------------|-------|-------|-------|-------|-------|-------|
| I    | BROOKELAND FWSD                 | SABINE                         | 0     | 0     | 0     | 0     | 0     | 0     |
| I    | COUNTY-OTHER, NEWTON            | SABINE                         | 0     | 0     | 0     | 0     | 0     | 0     |
| I    | IRRIGATION, NEWTON              | SABINE                         | 279   | 279   | 279   | 279   | 279   | 279   |
| I    | LIVESTOCK, NEWTON               | SABINE                         | 91    | 91    | 91    | 91    | 91    | 91    |
| I    | MANUFACTURING, NEWTON           | SABINE                         | 516   | 588   | 665   | 735   | 802   | 875   |
| I    | MAURICEVILLE SUD                | SABINE                         | 41    | 39    | 38    | 36    | 36    | 35    |
| I    | MINING, NEWTON                  | SABINE                         | -115  | -59   | 35    | 105   | 168   | 207   |
| I    | NEWTON                          | SABINE                         | 40    | 50    | 58    | 62    | 63    | 63    |
| I    | SOUTH NEWTON WSC                | SABINE                         | 175   | 175   | 175   | 175   | 175   | 175   |
| I    | STEAM ELECTRIC POWER,<br>NEWTON | SABINE                         | 7,664 | 7,664 | 7,664 | 7,664 | 7,664 | 7,664 |
|      | Sum of Projected W              | /ater Supply Needs (acre-feet) | -115  | -59   | 0     | 0     | 0     | 0     |

### **TYLER COUNTY**

All values are in acre-feet

| RWPG | WUG                            | WUG Basin | 2020 | 2030 | 2040 | 2050 | 2060 | 2070 |
|------|--------------------------------|-----------|------|------|------|------|------|------|
| I    | CHESTER WSC                    | NECHES    | 75   | 75   | 75   | 74   | 72   | 71   |
| I    | COLMESNEIL                     | NECHES    | 103  | 108  | 112  | 114  | 114  | 114  |
| I    | COUNTY-OTHER, TYLER            | NECHES    | 0    | 0    | 0    | 0    | 0    | 0    |
| I    | CYPRESS CREEK WSC              | NECHES    | 0    | 0    | 0    | 0    | 0    | 0    |
| I    | IRRIGATION, TYLER              | NECHES    | 293  | 293  | 293  | 293  | 293  | 293  |
| I    | LAKE LIVINGSTON WSC            | NECHES    | 3    | 3    | 3    | 2    | 2    | 2    |
| I    | LIVESTOCK, TYLER               | NECHES    | 65   | 65   | 65   | 65   | 65   | 65   |
| I    | MINING, TYLER                  | NECHES    | 0    | 0    | 0    | 0    | 0    | 0    |
| I    | MOSCOW WSC                     | NECHES    | 0    | 0    | 0    | 0    | 0    | 0    |
| I    | STEAM ELECTRIC POWER,<br>TYLER | NECHES    | 829  | 829  | 829  | 829  | 829  | 829  |
| I    | TYLER COUNTY WSC               | NECHES    | 0    | 0    | 0    | 0    | 0    | 0    |
| I    | WARREN WSC                     | NECHES    | 410  | 415  | 420  | 422  | 423  | 423  |
| I    | WILDWOOD POA                   | NECHES    | 0    | 0    | 0    | 0    | 0    | 0    |

Estimated Historical Water Use and 2022 State Water Plan Dataset:

Southeast Texas Groundwater Conservation District

February 28, 2022

Page 13 of 16

 I
 WOODVILLE
 NECHES
 4,680
 4,703
 4,725
 4,737
 4,739
 4,739

 Sum of Projected Water Supply Needs (acre-feet)
 0
 0
 0
 0
 0
 0
 0
 0

## Projected Water Management Strategies TWDB 2022 State Water Plan Data

| $\mathbf{H}$     | D  |    | ГNI | CO | IIN | ITV |
|------------------|----|----|-----|----|-----|-----|
| $\mathbf{n}_{F}$ | ١ĸ | L) | LIV | LU | UN  |     |

| WUG, Basin (RWPG)  |  |       |       |       | All valu | es are in a            | cre-feet |
|--|--|-------|-------|-------|----------|------------------------|----------|
| Water Management Strategy  | Source Name [Origin]   | 2020  | 2030  | 2040  | 2050     | 2060                   | 2070     |
| WILDWOOD POA, NECHES (I)   |  |       |       |       |          |                        |          |
| WILDWOOD POA - MUNICIPAL<br>CONSERVATION                                 | DEMAND REDUCTION<br>[HARDIN]                                       | 2     | 3     | 4     | 4        | 5                      | 5        |
|  |  | 2     | 3     | 4     | 4        | 5                      | 5        |
| Sum of Projected Water Manage  | nent Strategies (acre-feet)  | 2     | 3     | 4     | 4        | 5                      | 5        |
| JASPER COUNTY  |  |       |       |       |          |                        |          |
| WUG, Basin (RWPG)  |  |       |       |       | All valu | es are in a            | cre-feet |
| Water Management Strategy  | Source Name [Origin]   | 2020  | 2030  | 2040  | 2050     | 2060                   | 2070     |
| JASPER, NECHES (I)   |  |       |       |       |          |                        |          |
| WUG-CONS-MUNICIPAL<br>CONSERVATION-JASPER                                | DEMAND REDUCTION<br>[JASPER]                                       | 75    | 124   | 141   | 158      | 178                    | 196      |
| KIRBYVILLE, SABINE (I)   |  | 75    | 124   | 141   | 158      | 178                    | 196      |
|  | DEMAND DEDUCTION   |       | 0     | 10    |          |                        | 12       |
| KIRBYVILLE - MUNICIPAL<br>CONSERVATION                                   | DEMAND REDUCTION [JASPER]  | 6     | 9     | 10    | 11       | 11                     | 12       |
| LIVESTOCK, JASPER, NECHES (I)  |  | 6     | 9     | 10    | 11       | 11                     | 12       |
| JASP-LTK-PURCHASE FROM LOWER   | SAM RAYBURN-   | 5,577 | 5,577 | 5,577 | 5,577    | 5 577                  | 5,577    |
| NECHES VALLEY AUTHORITY (SAM<br>RAYBURN)                                 | STEINHAGEN<br>LAKE/RESERVOIR SYSTEM<br>[RESERVOIR]                 | 3,377 | 3,377 | 3,377 | 3,377    | 3,377                  | 3,377    |
|  |  | 5,577 | 5,577 | 5,577 | 5,577    | 2060  5  5  5  178  11 | 5,577    |
| LIVESTOCK, JASPER, SABINE (I)  |  |       |       |       |          |                        |          |
| JASP-LTK-PURCHASE FROM LOWER<br>NECHES VALLEY AUTHORITY (SAM<br>RAYBURN) | SAM RAYBURN-<br>STEINHAGEN<br>LAKE/RESERVOIR SYSTEM<br>[RESERVOIR] | 3,355 | 3,355 | 3,355 | 3,355    | 3,355                  | 3,355    |
|  |  | 3,355 | 3,355 | 3,355 | 3,355    | •                      | 3,355    |
| Sum of Projected Water Manage  | ment Strategies (acre-feet)  | 9,013 | 9,065 | 9,083 | 9,101    | 9,121                  | 9,140    |
| NEWTON COUNTY  |  |       |       |       |          |                        |          |
| WUG, Basin (RWPG)  |  |       |       |       | All valu | es are in a            | cre-feet |
| Water Management Strategy  | Source Name [Origin]   | 2020  | 2030  | 2040  | 2050     | 2060                   | 2070     |

MINING, NEWTON, SABINE (I)

Estimated Historical Water Use and 2022 State Water Plan Dataset: Southeast Texas Groundwater Conservation District February 28, 2022 Page 15 of 16

| NEWTON MINING - TRANSFER FROM SRA |                            | 115 | 59 | 0  | 0  | 0  | 0  |
|-----------------------------------|----------------------------|-----|----|----|----|----|----|
| NEWTON CARTNE (T)                 |                            | 115 | 59 | 0  | 0  | 0  | 0  |
| NEWTON, SABINE (I)                |                            |     |    |    |    |    |    |
| NEWTON - MUNICIPAL CONSERVATION   | DEMAND REDUCTION [NEWTON]  | 6   | 10 | 10 | 11 | 12 | 12 |
|                                   |                            | 6   | 10 | 10 | 11 | 12 | 12 |
| Sum of Projected Water Managem    | ent Strategies (acre-feet) | 121 | 69 | 10 | 11 | 12 | 12 |

#### **TYLER COUNTY**

| WUG, Basin (RWPG)                             |                             |      |      |      | All values are in ac |                | cre-feet |
|---|-----------------------------|------|------|------|----------------------|----------------|----------|
| Water Management Strategy                     | Source Name [Origin]        | 2020 | 2030 | 2040 | 2050                 | 2060           | 2070     |
| CHESTER WSC, NECHES (I)                       |                             |      |      |      |                      |                |          |
| CHESTER WSC - MUNICIPAL<br>CONSERVATION       | DEMAND REDUCTION<br>[TYLER] | 2    | 4    | 4    | 4                    | 5              | 5        |
|   |                             | 2    | 4    | 4    | 4                    | 5              | 5        |
| COLMESNEIL, NECHES (I)                        |                             |      |      |      |                      |                |          |
| COLMESNEIL - MUNICIPAL<br>CONSERVATION        | DEMAND REDUCTION<br>[TYLER] | 4    | 6    | 6    | 7                    | 7              | 8        |
|   |                             | 4    | 6    | 6    | 7                    |                | 8        |
| CYPRESS CREEK WSC, NECHES (I)                 |                             |      |      |      |                      |                |          |
| CYPRESS CREEK WSC - MUNICIPAL<br>CONSERVATION | DEMAND REDUCTION<br>[TYLER] | 2    | 3    | 3    | 3                    | 3              | 4        |
|   |                             | 2    | 3    | 3    | 3                    |                | 4        |
| WILDWOOD POA, NECHES (I)                      |                             |      |      |      |                      |                |          |
| WILDWOOD POA - MUNICIPAL<br>CONSERVATION      | DEMAND REDUCTION<br>[TYLER] | 2    | 3    | 3    | 3                    | <b>5 7 7 3</b> | 3        |
|   |                             | 2    | 3    | 3    | 3                    | 3              | 3        |
| WOODVILLE, NECHES (I)                         |                             |      |      |      |                      |                |          |
| WOODVILLE - MUNICIPAL<br>CONSERVATION         | DEMAND REDUCTION<br>[TYLER] | 17   | 28   | 30   | 32                   | 34             | 36       |
|   |                             | 17   | 28   | 30   | 32                   | 34             | 36       |
| Sum of Projected Water Managem                | ent Strategies (acre-feet)  | 27   | 44   | 46   | 49                   | 52             | 56       |

#### **APPENDIX B**


GAM Run 22-002: Southeast Texas Groundwater Conservation District Management Plan:

Texas Water Development Board Groundwater Division Groundwater Availability Modeling Section (512) 936-0883

## GAM Run 22-002: Southeast Texas Groundwater Conservation District Groundwater Management Plan

Radu Boghici, P.G.
Texas Water Development Board
Groundwater Division
Groundwater Availability Modeling Department
512-463-5808
March 10, 2022





### GAM Run 22-002: Southeast Texas Groundwater Conservation District Management Plan

Radu Boghici, P.G.
Texas Water Development Board
Groundwater Division
Groundwater Modeling Department
(512) 463-5808
March 10, 2022

#### **EXECUTIVE SUMMARY:**

Texas State Water Code, Section 36.1071, Subsection (h) (Texas Water Code, 2015), states that, in developing its groundwater management plan, a groundwater conservation district shall use groundwater availability modeling information provided by the Executive Administrator of the Texas Water Development Board (TWDB) in conjunction with any available site-specific information provided by the district for review and comment to the Executive Administrator.

The TWDB provides data and information to the Southeast Texas Groundwater Conservation District in two parts. Part 1 is the Estimated Historical Water Use/State Water Plan dataset report, which will be provided to you separately by the TWDB Groundwater Technical Assistance Section. Please direct questions about the water data report to Mr. Stephen Allen at (512) 463-7317 or <a href="mailto:stephen.allen@twdb.texas.gov">stephen.allen@twdb.texas.gov</a>. Part 2 is the required groundwater availability modeling information and this information includes:

- 1. the annual amount of recharge from precipitation, if any, to the groundwater resources within the district;
- 2. for each aquifer within the district, the annual volume of water that discharges from the aquifer to springs and any surface-water bodies, including lakes, streams, and rivers; and
- 3. the annual volume of flow into and out of the district within each aquifer and between aquifers in the district.

The groundwater management plan for the Southeast Texas Groundwater Conservation District should be adopted by the district on or before May 5, 2022 and submitted to the Executive Administrator of the TWDB on or before June 4, 2022.

GAM Run 22-002: Southeast Texas Groundwater Conservation District Management Plan March 10, 2022 Page 4 of 14

The current management plan for the Southeast Texas Groundwater Conservation District expires on August 3, 2022.

We used two groundwater availability models to estimate the management plan information for the aquifers within the Southeast Texas Groundwater Conservation District. Information for the Yegua-Jackson Aquifer is from version 1.01 of the groundwater availability model for the Yegua-Jackson Aquifer (Deeds and others, 2010). Information for the Gulf Coast Aquifer System is from version 3.01 of the groundwater availability model for the northern portion of Gulf Coast Aquifer System (Kasmarek, 2013).

This report discusses the methods, assumptions, and results from the model runs described above. This report replaces the results of GAM Run 16-012 (Wade, 2016). Values may differ from the previous report resulting from routine updates to the spatial grid file used to define county, groundwater conservation district, and aquifer boundaries, which impact the calculated water budget values. This report also includes a new figure to help groundwater conservation districts better visualize water budget components that was not included in the previous report. Tables 1 and 2 summarize the groundwater availability model data required by statute. Figures 1 and 3 show the area of the models from which the values in the tables were extracted. Figures 2 and 4 provide generalized diagrams of the groundwater flow components provided in Tables 1 and 2. If after review of the figures, the Southeast Texas Groundwater Conservation District determines that the district boundaries used in the assessment do not reflect current conditions, please notify the TWDB at your earliest convenience.

#### **METHODS:**

In accordance with the provisions of the Texas State Water Code, Section 36.1071, Subsection (h), the groundwater availability models for the Yegua-Jackson Aquifer and the northern portion of the Gulf Coast Aquifer System were used to estimate information for the Southeast Texas Groundwater Conservation District management plan. Water budgets were extracted for the historical model periods (1980 through 1997 for the Yegua-Jackson Aquifer and 1980 through 2009 for the Gulf Coast Aquifer System) using ZONEBUDGET Version 3.01 (Harbaugh, 2009). The average annual water budget values for recharge, surface-water outflow, inflow to the district, and outflow from the district for the aquifers within the district are summarized in this report.

#### PARAMETERS AND ASSUMPTIONS:

#### Yegua-Jackson Aquifer

- We used version 1.01 of the groundwater availability model for the Yegua-Jackson Aquifer. See Deeds and others (2010) for assumptions and limitations of the groundwater availability model.
- This groundwater availability model includes five layers which all represent the Yegua-Jackson Aquifer in the outcrop. Outside the footprint of the Yegua-Jackson Aquifer the model layers represent the Catahoula Formation and other younger overlying units (Layer 1), the upper portion of the Jackson Group (Layer 2), the lower portion of the Jackson Group (Layer 3), the upper portion of the Yegua Group (Layer 4), and the lower portion of the Yegua Group (Layer 5).
- An overall water budget for the district was determined for the Yegua-Jackson Aquifer (Layer 1 through Layer 5, collectively, for the portions of the model that represent the Yegua-Jackson Aquifer). In separate water budget calculations we calculated groundwater flow between the Catahoula Formation and the Yegua-Jackson Aquifer.
- The model was run with MODFLOW-2000 (Harbaugh and others, 2000).

#### **Gulf Coast Aquifer System**

- We used version 3.01 of the groundwater availability model for the northern portion of the Gulf Coast Aquifer System for this analysis. See Kasmarek (2013) for assumptions and limitations of the model.
- The model has four layers which represent the Chicot Aquifer (Layer 1), the Evangeline Aquifer (Layer 2), the Burkeville Confining Unit (Layer 3), and the Jasper Aquifer and parts of the Catahoula Formation in direct hydrologic communication with the Jasper Aquifer (Layer 4).
- Water budgets for the district were determined for the Gulf Coast Aquifer System (Layers 1 through 4 collectively).
- The model was run with MODFLOW-2000 (Harbaugh and others, 2000).
- Because this model assumes a no-flow boundary condition at the base we also used version 1.01 of the groundwater availability model for the Yegua-Jackson Aquifer to investigate groundwater flows between the Catahoula Formation and the Yegua-Jackson Aquifer and between the Catahoula Formation and the base of

GAM Run 22-002: Southeast Texas Groundwater Conservation District Management Plan March 10, 2022 Page 6 of 14

the Gulf Coast Aquifer System. See Deeds and others (2010) for assumptions and limitations of the groundwater availability model.

#### **RESULTS:**

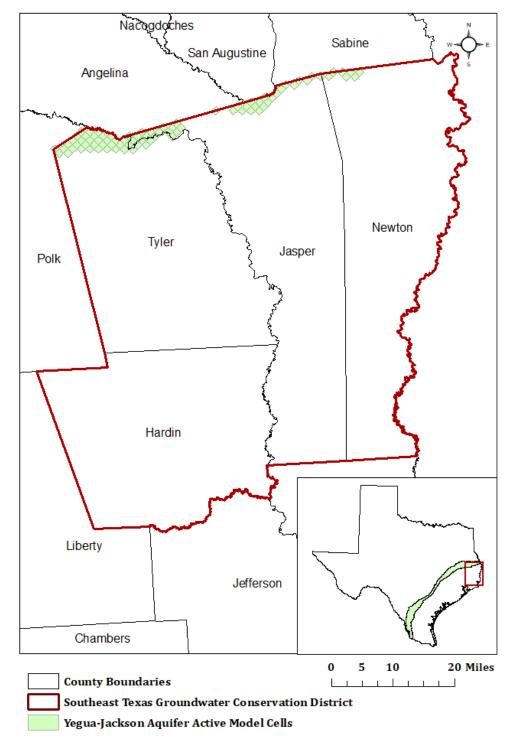
A groundwater budget summarizes the amount of water entering and leaving the aquifer according to the groundwater availability model. Selected groundwater budget components listed below were extracted from the groundwater availability models for the Yegua-Jackson Aquifer and the northern portion of the Gulf Coast Aquifer System within Southeast Texas Groundwater Conservation District and averaged over the historical calibration periods, as shown in Table 1 and 2.

- 1. Precipitation recharge—the areally distributed recharge sourced from precipitation falling on the outcrop areas of the aquifers (where the aquifer is exposed at land surface) within the district.
- 2. Surface-water outflow—the total water discharging from the aquifer (outflow) to surface-water features such as streams, reservoirs, and springs.
- 3. Flow into and out of district—the lateral flow within the aquifer between the district and adjacent counties.
- 4. Flow between aquifers—the net vertical flow between the aquifer and adjacent aquifers or confining units. This flow is controlled by the relative water levels in each aquifer and aquifer properties of each aquifer or confining unit that define the amount of leakage that occurs.

The information needed for the district's management plan is summarized in Tables 1 and 2. It is important to note that sub-regional water budgets are not exact. This is due to the size of the model cells and the approach used to extract data from the model. To avoid double accounting, a model cell that straddles a political boundary, such as a district or county boundary, is assigned to one side of the boundary based on the location of the centroid of the model cell. For example, if a cell contains two counties, the cell is assigned to the county where the centroid of the cell is located.

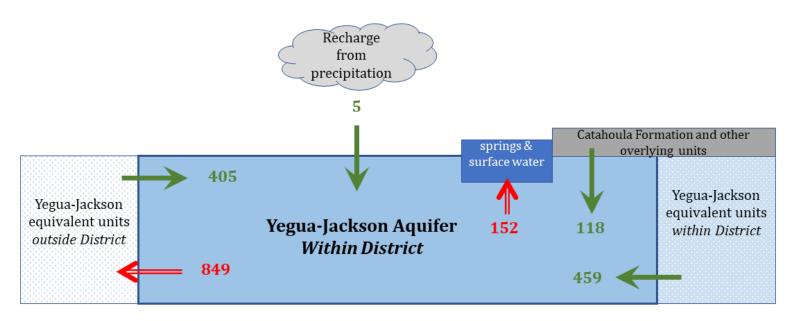
TABLE 1: SUMMARIZED INFORMATION FOR THE YEGUA-JACKSON AQUIFER FOR THE SOUTHEAST TEXAS GROUNDWATER CONSERVATION DISTRICT'S GROUNDWATER MANAGEMENT PLAN. ALL VALUES ARE REPORTED IN ACRE-FEET PER YEAR AND ROUNDED TO THE NEAREST ONE ACRE-FOOT.

| Management Plan requirement  | Aquifer or confining unit   | Results |
|--|---|---------|
| Estimated annual amount of recharge from precipitation to the district   | Yegua-Jackson Aquifer   | 5       |
| Estimated annual volume of water that discharges from the aquifer to springs and any surface-water body including lakes, streams, and rivers | Yegua-Jackson Aquifer   | 152     |
| Estimated annual volume of flow into the district within each aquifer in the district  | Yegua-Jackson Aquifer   | 405     |
| Estimated annual volume of flow out of the district within each aquifer in the district  | Yegua-Jackson Aquifer   | 849     |
| Estimated net annual volume of flow between  | From the Yegua-Jackson<br>subcrop into the Yegua-Jackson<br>Aquifer (outcrop)               | 459     |
| each aquifer in the district   | From the Catahoula Formation<br>and other overlying units into<br>the Yegua-Jackson Aquifer | 118     |



gcd boundary date: 06.26.20; county boundary date: 07.03.19; ygjk model grid date: 01.12.22.

FIGURE 1: AREA OF THE GROUNDWATER AVAILABILITY MODEL FOR THE YEGUA-JACKSON AQUIFER FROM WHICH THE INFORMATION IN TABLE 1 WAS EXTRACTED (THE AQUIFER EXTENT WITHIN THE DISTRICT BOUNDARY).



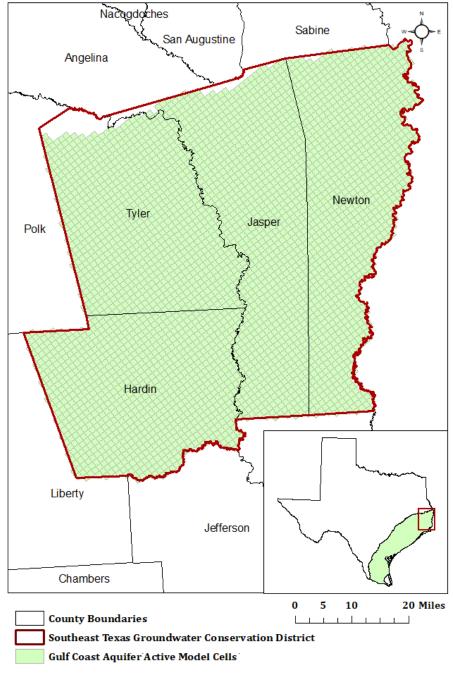
Note: This diagram only includes the water budget items provided in Table 1. If the District requires values for additional water budget items, please contact TWDB.

GAM Run 22-002: Southeast Texas Groundwater Conservation District Management Plan March 10, 2022 Page 10 of 14

TABLE 2: SUMMARIZED INFORMATION FOR THE GULF COAST AQUIFER SYSTEM FOR THE SOUTHEAST TEXAS GROUNDWATER CONSERVATION DISTRICT'S GROUNDWATER MANAGEMENT PLAN. ALL VALUES ARE REPORTED IN ACRE-FEET PER YEAR AND ROUNDED TO THE NEAREST ONE ACRE-FOOT.

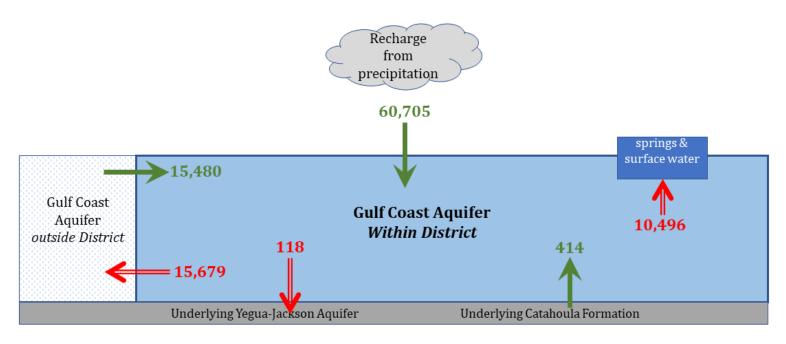
| Management Plan requirement  | Aquifer or confining unit   | Results |
|--|---|---------|
| Estimated annual amount of recharge from precipitation to the district   | Gulf Coast Aquifer System   | 60,705  |
| Estimated annual volume of water that discharges from the aquifer to springs and any surface-water body including lakes, streams, and rivers | Gulf Coast Aquifer System   | 10,496  |
| Estimated annual volume of flow into the district within each aquifer in the district  | Gulf Coast Aquifer System   | 15,480  |
| Estimated annual volume of flow out of the district within each aquifer in the district  | Gulf Coast Aquifer System   | 15,679  |
| Estimated net annual volume of flow between  | From the Catahoula Formation into the Gulf Coast Aquifer                                  | 414     |
| each aquifer in the district <sup>1</sup>  | From the Catahoula portion of<br>the Gulf Coast Aquifer into the<br>Yegua-Jackson Aquifer | 118     |

<sup>&</sup>lt;sup>1</sup> This information was obtained from the Yegua-Jackson groundwater availability model.



gcd boundary date: 06.26.20; county boundary date: 07.03.19; glfc\_n model grid date: 01.20.20

FIGURE 3: AREA OF THE GROUNDWATER AVAILABILITY MODEL FOR THE GULF COAST AQUIFER SYSTEM FROM WHICH THE INFORMATION IN TABLE 2 WAS EXTRACTED (THE AQUIFER SYSTEM EXTENT WITHIN THE DISTRICT BOUNDARY).



Note: This diagram only includes the water budget items provided in Table 2. If the District requires values for additional water budget items, please contact TWDB.

FIGURE 4: GENERALIZED DIAGRAM OF THE SUMMARIZED BUDGET INFORMATION FROM TABLE 2, REPRESENTING DIRECTIONS OF FLOW FOR THE GULF COAST AQUIFER WITHIN SOUTHEAST TEXAS GROUNDWATER CONSERVATION DISTRICT. FLOW VALUES EXPRESSED IN ACRE-FEET PER YEAR.

#### **LIMITATIONS:**

The groundwater models used in completing this analysis are the best available scientific tools that can be used to meet the stated objectives. To the extent that this analysis will be used for planning purposes and/or regulatory purposes related to pumping in the past and into the future, it is important to recognize the assumptions and limitations associated with the use of the results. In reviewing the use of models in environmental regulatory decision making, the National Research Council (2007) noted:

"Models will always be constrained by computational limitations, assumptions, and knowledge gaps. They can best be viewed as tools to help inform decisions rather than as machines to generate truth or make decisions. Scientific advances will never make it possible to build a perfect model that accounts for every aspect of reality or to prove that a given model is correct in all respects for a particular regulatory application. These characteristics make evaluation of a regulatory model more complex than solely a comparison of measurement data with model results."

A key aspect of using the groundwater model to evaluate historic groundwater flow conditions includes the assumptions about the location in the aquifer where historic pumping was placed. Understanding the amount and location of historic pumping is as important as evaluating the volume of groundwater flow into and out of the district, between aquifers within the district (as applicable), interactions with surface water (as applicable), recharge to the Aquifer System (as applicable), and other metrics that describe the impacts of that pumping. In addition, assumptions regarding precipitation, recharge, and interaction with streams are specific to particular historic time periods.

Because the application of the groundwater models was designed to address regional-scale questions, the results are most effective on a regional scale. The TWDB makes no warranties or representations related to the actual conditions of any aquifer at a particular location or at a particular time.

It is important for groundwater conservation districts to monitor groundwater pumping and overall conditions of the aquifer. Because of the limitations of the groundwater model and the assumptions in this analysis, it is important that the groundwater conservation districts work with the TWDB to refine this analysis in the future given the reality of how the aquifer responds to the actual amount and location of pumping now and in the future. Historic precipitation patterns also need to be placed in context as future climatic conditions, such as dry and wet year precipitation patterns, may differ and affect groundwater flow conditions.

#### **REFERENCES:**


- Deeds, N. E., Yan, T., Singh, A., Jones, T. L., Kelley, V. A., Knox, P. R., Young, S. C., 2010, Groundwater availability model for the Yegua-Jackson Aquifer: Final report prepared for the Texas Water Development Board by INTERA, Inc., 582 p., <a href="http://www.twdb.texas.gov/groundwater/models/gam/ygjk/YGJK Model Report.p">http://www.twdb.texas.gov/groundwater/models/gam/ygjk/YGJK Model Report.p</a> df.
- Harbaugh, A. W., 2009, Zonebudget Version 3.01, A computer program for computing subregional water budgets for MODFLOW ground-water flow models: U.S. Geological Survey Groundwater Software.
- Harbaugh, A. W., Banta, E. R., Hill, M. C., and McDonald, M. G., 2000, MODFLOW-2000, the U.S. Geological Survey modular ground-water model -- User guide to modularization concepts and the Ground-Water Flow Process: U.S. Geological Survey Open-File Report 00-92, 121 p.
- Kasmarek, M. C., 2013, Hydrogeology and simulation of groundwater flow and land-surface subsidence in the northern part of the Gulf Coast Aquifer System, Texas, 1891-2009: United States Geological Survey Scientific investigations Report 2012-5154, 55 p. <a href="http://www.twdb.texas.gov/groundwater/models/gam/glfc n/HAGM.SIR.Version1.1.November2013.pdf">http://www.twdb.texas.gov/groundwater/models/gam/glfc n/HAGM.SIR.Version1.1.November2013.pdf</a>
- National Research Council, 2007, Models in Environmental Regulatory Decision Making Committee on Models in the Regulatory Decision Process, National Academies Press, Washington D.C., 287 p., <a href="http://www.nap.edu/catalog.php?record\_id=11972">http://www.nap.edu/catalog.php?record\_id=11972</a>.
- Texas Water Code, 2015, <a href="http://www.statutes.legis.state.tx.us/docs/WA/pdf/WA.36.pdf">http://www.statutes.legis.state.tx.us/docs/WA/pdf/WA.36.pdf</a>.
- Wade, S. 2016, GAM Run 16-012: Texas Water Development Board, GAM Run 16-012
  Report, 11 p., <a href="http://www.twdb.texas.gov/groundwater/docs/GAMruns/GR16-012.pdf">http://www.twdb.texas.gov/groundwater/docs/GAMruns/GR16-012.pdf</a>

#### **APPENDIX C**

GAM Run 16-024 MAG: Modeled Available Groundwater For The Gulf Coast Aquifer System in Groundwater Management Area 14 By Shirley Wade, PH.D., P.G.

Texas Water Development Board Groundwater Division Groundwater Availability Modeling Section (512) 936-0883 December 15, 2016

Shirley C. Wade, Ph.D., P.G. Texas Water Development Board Groundwater Division Groundwater Availability Modeling Section (512) 936-0883 December 15, 2016



5 Llg C. Wale 12/15/16 This page is intentionally left blank.

#### **GAM RUN 16-024 MAG:**

# MODELED AVAILABLE GROUNDWATER FOR THE GULF COAST AQUIFER SYSTEM IN GROUNDWATER MANAGEMENT AREA 14

Shirley C. Wade, Ph.D., P.G.
Texas Water Development Board
Groundwater Division
Groundwater Availability Modeling Section
(512) 936-0883
December 15, 2016

#### **EXECUTIVE SUMMARY:**

The modeled available groundwater for Groundwater Management Area 14 and the projected groundwater pumpage in subsidence districts for the Gulf Coast Aquifer System ranges from approximately 1,020,000 acre-feet per year in 2010 to 950,000 acre-feet per year in 2070. Table 1 presents the modeled available groundwater summarized by the decades 2010 to 2070 for groundwater conservation districts. Table 2 presents the projected groundwater pumpage in regulatory plans adopted by subsidence districts and factored into the development of desired future conditions adopted by groundwater conservation districts. Table 3 summarizes the modeled available groundwater for groundwater conservation districts and non-district counties, and the projected groundwater pumpage for subsidence districts by the decades 2020 to 2070 for use in the regional water planning process. The estimates are based on the desired future conditions for the Gulf Coast Aquifer System adopted by groundwater conservation districts in Groundwater Management Area 14 on April 29, 2016. The explanatory report and other materials submitted to the Texas Water Development Board (TWDB) were determined to be administratively complete on July 12, 2016.

#### REQUESTOR:

Ms. Kathy Turner Jones, chair of Groundwater Management Area 14.

#### **DESCRIPTION OF REQUEST:**

In a letter dated May 5, 2016, Ms. Kathy Turner Jones provided the TWDB with the desired future conditions of the Gulf Coast Aquifer System adopted by the groundwater

December 15, 2016

Page 4 of 30

conservation districts in Groundwater Management Area 14. The desired future conditions for the Gulf Coast Aquifer System, as described in Resolution No. 2016-01-01 and adopted April 29, 2016 by the groundwater conservation districts within Groundwater Management Area 14, are described below:

#### **Groundwater Management Area 14 [all counties]**

- From estimated year 2009 conditions, the average drawdown of the Chicot Aquifer should not exceed approximately 28.3 feet after 61 years.
- From estimated year 2009 conditions, the average drawdown of the Evangeline Aquifer should not exceed approximately 23.6 feet after 61 years.
- From estimated year 2009 conditions, the average drawdown of the Burkeville confining unit should not exceed approximately 18.5 feet after 61 years.
- From estimated year 2009 conditions, the average drawdown of the Jasper Aquifer should not exceed approximately 66.2 feet after 61 years.

#### **Austin County [Bluebonnet Groundwater Conservation District]**

- From estimated year 2009 conditions, the average drawdown of the Chicot Aquifer should not exceed approximately 39 feet after 61 years.
- From estimated year 2009 conditions, the average drawdown of the Evangeline Aquifer should not exceed approximately 23 feet after 61 years.
- From estimated year 2009 conditions, the average drawdown of the Burkeville confining unit should not exceed approximately 23 feet after 61 years.
- From estimated year 2009 conditions, the average drawdown of the Jasper Aquifer should not exceed approximately 76 feet after 61 years.
- From estimated year 1890 conditions, the maximum subsidence in Austin County should not exceed approximately 2.83 feet by the year 2070.

#### **Brazoria County [Brazoria County Groundwater Conservation District]**

- From estimated year 2009 conditions, the average drawdown of the Chicot Aquifer should not exceed approximately 23 feet after 61 years.
- From estimated year 2009 conditions, the average drawdown of the Evangeline Aquifer should not exceed approximately 27 feet after 61 years.

December 15, 2016

Page 5 of 30

#### **Chambers County**

- From estimated year 2009 conditions, the average drawdown of the Chicot Aquifer should not exceed approximately 32 feet after 61 years.
- From estimated year 2009 conditions, the average drawdown of the Evangeline Aquifer should not exceed approximately 30 feet after 61 years.

#### **Grimes County [Bluebonnet Groundwater Conservation District]**

- From estimated year 2009 conditions, the average drawdown of the Chicot Aquifer should not exceed approximately 5 feet after 61 years.
- From estimated year 2009 conditions, the average drawdown of the Evangeline Aquifer should not exceed approximately 5 feet after 61 years.
- From estimated year 2009 conditions, the average drawdown of the Burkeville confining unit should not exceed approximately 6 feet after 61 years.
- From estimated year 2009 conditions, the average drawdown of the Jasper Aquifer should not exceed approximately 52 feet after 61 years.
- From estimated year 1890 conditions, the maximum subsidence in Grimes County should not exceed approximately 0.12 feet by the year 2070.

#### **Hardin County [Southeast Texas Groundwater Conservation District]**

- From estimated year 2009 conditions, the average drawdown of the Chicot Aquifer should not exceed approximately 21 feet after 61 years.
- From estimated year 2009 conditions, the average drawdown of the Evangeline Aquifer should not exceed approximately 27 feet after 61 years.
- From estimated year 2009 conditions, the average drawdown of the Burkeville confining unit should not exceed approximately 29 feet after 61 years.
- From estimated year 2009 conditions, the average drawdown of the Jasper Aquifer should not exceed approximately 89 feet after 61 years.

#### **Jasper County [Southeast Texas Groundwater Conservation District]**

- From estimated year 2009 conditions, the average drawdown of the Chicot Aquifer should not exceed approximately 23 feet after 61 years.
- From estimated year 2009 conditions, the average drawdown of the Evangeline Aquifer should not exceed approximately 41 feet after 61 years.

December 15, 2016

Page 6 of 30

- From estimated year 2009 conditions, the average drawdown of the Burkeville confining unit should not exceed approximately 46 feet after 61 years.
- From estimated year 2009 conditions, the average drawdown of the Jasper Aquifer should not exceed approximately 40 feet after 61 years.

#### **Jefferson County**

- From estimated year 2009 conditions, the average drawdown of the Chicot Aquifer should not exceed approximately 15 feet after 61 years.
- From estimated year 2009 conditions, the average drawdown of the Evangeline Aquifer should not exceed approximately 17 feet after 61 years.

#### **Liberty County**

- From estimated year 2009 conditions, the average drawdown of the Chicot Aquifer should not exceed approximately 27 feet after 61 years.
- From estimated year 2009 conditions, the average drawdown of the Evangeline Aquifer should not exceed approximately 29 feet after 61 years.
- From estimated year 2009 conditions, the average drawdown of the Burkeville confining unit should not exceed approximately 25 feet after 61 years.
- From estimated year 2009 conditions, the average drawdown of the Jasper Aquifer should not exceed approximately 120 feet after 61 years.

#### **Montgomery County [Lone Star Groundwater Conservation District]**

- From estimated year 2009 conditions, the average drawdown of the Chicot Aquifer should not exceed approximately 26 feet after 61 years.
- From estimated year 2009 conditions, the average drawdown of the Evangeline Aquifer should not exceed approximately -4 feet after 61 years.
- From estimated year 2009 conditions, the average drawdown of the Burkeville confining unit should not exceed approximately -4 feet after 61 years.
- From estimated year 2009 conditions, the average drawdown of the Jasper Aquifer should not exceed approximately 34 feet after 61 years.

#### **Newton County [Southeast Texas Groundwater Conservation District]**

- From estimated year 2009 conditions, the average drawdown of the Chicot Aquifer should not exceed approximately 35 feet after 61 years.
- From estimated year 2009 conditions, the average drawdown of the Evangeline Aquifer should not exceed approximately 45 feet after 61 years.

December 15, 2016

*Page 7 of 30* 

- From estimated year 2009 conditions, the average drawdown of the Burkeville confining unit should not exceed approximately 44 feet after 61 years.
- From estimated year 2009 conditions, the average drawdown of the Jasper Aquifer should not exceed approximately 37 feet after 61 years.

#### **Orange County**

- From estimated year 2009 conditions, the average drawdown of the Chicot Aquifer should not exceed approximately 14 feet after 61 years.
- From estimated year 2009 conditions, the average drawdown of the Evangeline Aquifer should not exceed approximately 16 feet after 61 years.

#### **Polk County [Lower Trinity Groundwater Conservation District]**

- From estimated year 2009 conditions, the average drawdown of the Chicot Aquifer should not exceed approximately 26 feet after 61 years.
- From estimated year 2009 conditions, the average drawdown of the Evangeline Aquifer should not exceed approximately 10 feet after 61 years.
- From estimated year 2009 conditions, the average drawdown of the Burkeville confining unit should not exceed approximately 15 feet after 61 years.
- From estimated year 2009 conditions, the average drawdown of the Jasper Aquifer should not exceed approximately 73 feet after 61 years.

#### San Jacinto County [Lower Trinity Groundwater Conservation District]

- From estimated year 2009 conditions, the average drawdown of the Chicot Aquifer should not exceed approximately 22 feet after 61 years.
- From estimated year 2009 conditions, the average drawdown of the Evangeline Aquifer should not exceed approximately 19 feet after 61 years.
- From estimated year 2009 conditions, the average drawdown of the Burkeville confining unit should not exceed approximately 19 feet after 61 years.
- From estimated year 2009 conditions, the average drawdown of the Jasper Aquifer should not exceed approximately 108 feet after 61 years.

#### Tyler County [Southeast Texas Groundwater Conservation District]

• From estimated year 2009 conditions, the average drawdown of the Chicot Aquifer should not exceed approximately 42 feet after 61 years.

December 15, 2016

Page 8 of 30

- From estimated year 2009 conditions, the average drawdown of the Evangeline Aquifer should not exceed approximately 35 feet after 61 years.
- From estimated year 2009 conditions, the average drawdown of the Burkeville confining unit should not exceed approximately 30 feet after 61 years.
- From estimated year 2009 conditions, the average drawdown of the Jasper Aquifer should not exceed approximately 62 feet after 61 years.

#### Walker County [Bluebonnet Groundwater Conservation District]

- From estimated year 2009 conditions, the average drawdown of the Evangeline Aquifer should not exceed approximately 9 feet after 61 years.
- From estimated year 2009 conditions, the average drawdown of the Burkeville confining unit should not exceed approximately 4 feet after 61 years.
- From estimated year 2009 conditions, the average drawdown of the Jasper Aquifer should not exceed approximately 42 feet after 61 years.
- From estimated year 1890 conditions, the maximum subsidence in Walker County should not exceed approximately 0.04 feet by the year 2070.

#### Waller County [Bluebonnet Groundwater Conservation District]

- From estimated year 2009 conditions, the average drawdown of the Chicot Aquifer should not exceed approximately 39 feet after 61 years.
- From estimated year 2009 conditions, the average drawdown of the Evangeline Aquifer should not exceed approximately 39 feet after 61 years.
- From estimated year 2009 conditions, the average drawdown of the Burkeville confining unit should not exceed approximately 40 feet after 61 years.
- From estimated year 2009 conditions, the average drawdown of the Jasper Aquifer should not exceed approximately 101 feet after 61 years.
- From estimated year 1890 conditions, the maximum subsidence in Waller County should not exceed approximately 4.73 feet by the year 2070.

#### **Washington County**

- From estimated year 2009 conditions, the average drawdown of the Evangeline Aquifer should not exceed approximately 1 foot after 61 years.
- From estimated year 2009 conditions, the average drawdown of the Burkeville confining unit should not exceed approximately 16 feet after 61 years.

December 15, 2016

Page 9 of 30

• From estimated year 2009 conditions, the average drawdown of the Jasper Aquifer should not exceed approximately 48 feet after 61 years.

#### Harris, Galveston, and Fort Bend Counties (Subsidence Districts)

Harris-Galveston Subsidence District and Fort Bend Subsidence District are not subject to the provisions of Section 36.108 of the Texas Water Code and therefore have not specified desired future conditions. Because desired future conditions were not adopted for the counties in the subsidence districts, modeled available groundwater values were not determined for those counties. The districts in Groundwater Management Area 14 incorporated the groundwater pumpage projections made by the subsidence districts in their regulatory plans so that all known regional groundwater pumping was factored into the joint planning process. The subsidence district groundwater pumpage projections are provided in Table 2 and are incorporated into the information relevant to regional water planning (Table 3).

#### **METHODS:**

The TWDB ran the groundwater availability model (version 3.01) for the northern part of the Gulf Coast Aquifer System (Figure 1) using the model files submitted with the explanatory report (GMA 14 and others, 2016; Appendix F) and an updated pumping file provided by the Groundwater Management Area 14 consultants on October 26, 2016. The modeled available groundwater values were determined by extracting pumping rates by decade from the model results using ZONEBUDGET Version 3.01 (Harbaugh, 2009). Annual pumping rates were divided by county, river basin, regional water planning area, and groundwater conservation district within Groundwater Management Area 14 (Figure 2 and Tables 1 through 3).

As part of the process to calculate modeled available groundwater, the TWDB checked the model files submitted by Groundwater Management Area 14 to determine if the groundwater pumping scenarios were compatible with the adopted desired future conditions. The TWDB used these model files to extract model-calculated water levels for 2009 and 2070, and drawdown was calculated as the difference between water levels in 2009 and water levels in 2070. The results of this evaluation are provided in the Appendix. Drawdown averages were calculated for each county by aquifer and for the entire groundwater management area by aquifer. As specified in the explanatory report (GMA 14 and others, 2016; Appendix F), drawdown for cells which became dry during the simulation (water level dropped below the base of the cell) were excluded from the averaging. The calculated drawdown averages compared well with the desired future conditions and verified that the pumping scenarios defined by the districts achieved the desired future conditions. The subsidence values were also extracted from the model

December 15, 2016

Page 10 of 30

results and those were also compared to subsidence-based desired future conditions for the four counties where they were specified.

#### **Modeled Available Groundwater and Permitting**

As defined in Chapter 36 of the Texas Water Code, "modeled available groundwater" is the estimated average amount of water that may be produced annually to achieve a desired future condition. Groundwater conservation districts are required to consider modeled available groundwater, along with several other factors, when issuing permits in order to manage groundwater production to achieve the desired future condition(s). The other factors districts must consider include annual precipitation and production patterns, the estimated amount of pumping exempt from permitting, existing permits, and a reasonable estimate of actual groundwater production under existing permits.

#### **PARAMETERS AND ASSUMPTIONS:**

The parameters and assumptions for the groundwater availability are described below:

- Version 3.01 of the groundwater availability model for the northern portion of the Gulf Coast Aquifer System was used for this analysis. See Kasmarek (2013) for assumptions and limitations of the model.
- The model has four layers which represent the Chicot Aquifer (Layer 1), the Evangeline Aquifer (Layer 2), the Burkeville Confining Unit (Layer 3), and the Jasper Aquifer and parts of the Catahoula Formation in direct hydrologic communication with the Jasper Aquifer (Layer 4).
- The model was run with MODFLOW-2000 (Harbaugh and others, 2000).
- Drawdown averages and modeled available groundwater values are based on the extent of the model area rather than official aquifer boundaries (Figures 1 and 2).
- Drawdown for cells with water levels below the base elevation of the cell ("dry" cells) were excluded from the averaging per Appendix F of the explanatory report.
- Cells with water levels below the base are "dry" in terms of water level. However, the transmissivity of those cells remains constant and pumping from those cells continues.
- For those cells where water levels have dropped below the base we include pumping in the modeled available groundwater values.
- Estimates of modeled available groundwater from the model simulation were rounded to whole numbers.

December 15, 2016

Page 11 of 30

- Starting conditions were assumed reasonable since 2009 was the final year of the calibrated model.
- A model tolerance of up to one foot was assumed when comparing desired future condition average drawdown values per county to model results (Appendix).
- A model tolerance of 0.1 foot was assumed when comparing desired future condition maximum subsidence values per county to model results (Appendix).
- Average drawdown per county may include some model cells that represent portions of surface water such as bays, reservoirs, and the Gulf of Mexico.

#### **RESULTS:**

The modeled available groundwater for the Gulf Coast Aquifer System that achieves the desired future conditions adopted by Groundwater Management Area 14 decreases from 571,007 to 544,220 acre-feet per year between 2010 and 2070 (Table 1). Projected groundwater pumpage from the three counties in the Harris Galveston Subsidence District and Fort Bend Subsidence District range between 325,226 and 545,246 acre-feet per year during the period 2010 to 2070 (Table 2). The combination of modeled available groundwater and projected groundwater pumpage has been summarized by county, river basin, and regional water planning area for use in the regional water planning process (Table 3). The modeled available groundwater is also summarized by groundwater conservation district and county (Table 1).

December 15, 2016

Page 12 of 30

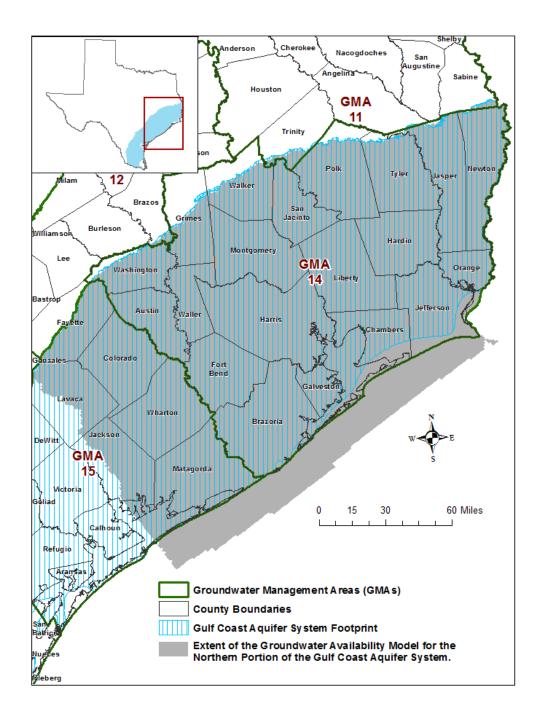


FIGURE 1. MAP SHOWING THE AREAS COVERED BY THE GROUNDWATER AVAILABILITY MODEL FOR THE NORTHERN PART OF THE GULF COAST AQUIFER SYSTEM.

December 15, 2016

Page 13 of 30

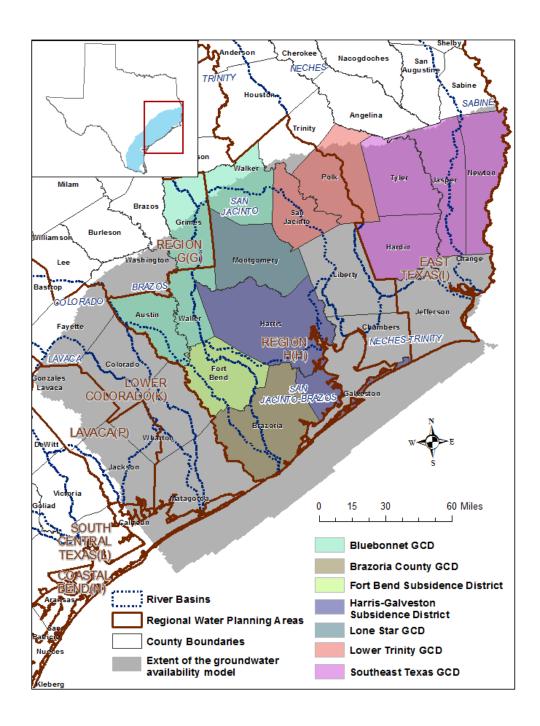


FIGURE 2. MAP SHOWING REGIONAL WATER PLANNING AREAS, GROUNDWATER CONSERVATION DISTRICTS (GCDS), SUBSIDENCE DISTRICTS, COUNTIES, AND RIVER BASINS IN GROUNDWATER MANAGEMENT AREA 14.

Page 14 of 30

TABLE 1. MODELED AVAILABLE GROUNDWATER FOR THE GULF COAST AQUIFER SYSTEM IN GROUNDWATER MANAGEMENT AREA 14 SUMMARIZED BY GROUNDWATER CONSERVATION DISTRICT (GCD) AND COUNTY FOR EACH DECADE BETWEEN 2010 AND 2070. VALUES ARE IN ACRE-FEET PER YEAR.

| Groundwater                  |            |                              |        |        |        |        |        |        |        |
|------------------------------|------------|------------------------------|--------|--------|--------|--------|--------|--------|--------|
| Conservation<br>District     | County     | Aquifer                      | 2010   | 2020   | 2030   | 2040   | 2050   | 2060   | 2070   |
| Bluebonnet GCD               | Austin     | Chicot Aquifer               | 1,300  | 1,300  | 1,300  | 1,300  | 1,300  | 1,300  | 1,300  |
| Bluebonnet GCD               | Austin     | Evangeline Aquifer           | 19,998 | 19,998 | 19,998 | 19,998 | 19,998 | 19,998 | 19,998 |
| Bluebonnet GCD               | Austin     | Burkeville confining         | 0      | 0      | 0      | 0      | 0      | 0      | 0      |
| Bluebonnet GCD               | Austin     | Jasper Aquifer               | 1,000  | 1,000  | 1,000  | 1,000  | 1,000  | 1,000  | 1,000  |
| Bluebonnet GCD               | Grimes     | Chicot Aquifer               | 0      | 0      | 0      | 0      | 0      | 0      | 0      |
| Bluebonnet GCD               | Grimes     | Evangeline Aquifer           | 2,999  | 2,999  | 2,999  | 2,999  | 2,999  | 2,999  | 2,999  |
| Bluebonnet GCD               | Grimes     | Burkeville confining         | 0      | 0      | 0      | 0      | 0      | 0      | 0      |
| Bluebonnet GCD               | Grimes     | Jasper Aquifer               | 10,998 | 10,998 | 10,998 | 10,998 | 10,998 | 10,998 | 10,998 |
| Bluebonnet GCD               | Walker     | Chicot Aquifer               | 0      | 0      | 0      | 0      | 0      | 0      | 0      |
| Bluebonnet GCD               | Walker     | Evangeline Aquifer           | 2,000  | 2,000  | 2,000  | 2,000  | 2,000  | 2,000  | 2,000  |
| Bluebonnet GCD               | Walker     | Burkeville confining         | 0      | 0      | 0      | 0      | 0      | 0      | 0      |
| Bluebonnet GCD               | Walker     | Jasper Aquifer               | 15,972 | 15,972 | 15,972 | 15,972 | 15,972 | 15,972 | 15,972 |
| Bluebonnet GCD               | Waller     | Chicot Aquifer               | 300    | 300    | 300    | 300    | 300    | 300    | 300    |
| Bluebonnet GCD               | Waller     | Evangeline Aquifer           | 40,994 | 40,994 | 40,994 | 40,994 | 40,994 | 40,994 | 40,994 |
| Bluebonnet GCD               | Waller     | Burkeville confining         | 0      | 0      | 0      | 0      | 0      | 0      | 0      |
| Bluebonnet GCD               | Waller     | Jasper Aquifer               | 300    | 300    | 300    | 300    | 300    | 300    | 300    |
| Bluebonnet GCD<br>Total      |            | Gulf Coast Aquifer<br>System | 95,859 | 95,859 | 95,859 | 95,859 | 95,859 | 95,859 | 95,859 |
| Brazoria County              | Brazoria   | Chicot Aquifer               | 38,994 | 39,042 | 39,164 | 39,208 | 39,251 | 39,295 | 39,345 |
| Brazoria County              | Brazoria   | Evangeline Aquifer           | 11,376 | 11,376 | 11,376 | 11,376 | 11,376 | 11,375 | 11,376 |
| Brazoria County<br>GCD Total |            | Gulf Coast Aquifer<br>System | 50,369 | 50,418 | 50,540 | 50,583 | 50,626 | 50,670 | 50,721 |
| Lone Star GCD                | Montgomery | Chicot Aquifer               | 11,922 | 12,600 | 13,870 | 13,944 | 15,026 | 14,717 | 14,175 |
| Lone Star GCD                | Montgomery | Evangeline Aquifer           | 37,734 | 27,525 | 27,553 | 27,773 | 26,575 | 26,615 | 26,529 |

GAM Run 16-024 MAG: Modeled Available Groundwater for the Gulf Coast Aquifer System in Groundwater Management Area 14 December 15, 2016

Page 15 of 30

| Groundwater<br>Conservation<br>District | County      | Aquifer                      | 2010   | 2020   | 2030   | 2040   | 2050   | 2060   | 2070   |
|---|-------------|------------------------------|--------|--------|--------|--------|--------|--------|--------|
| Lone Star GCD                           | Montgomery  | Burkeville confining         | 0      | 0      | 0      | 0      | 0      | 0      | 0      |
| Lone Star GCD                           | Montgomery  | Jasper Aquifer               | 41,491 | 23,880 | 22,582 | 22,288 | 22,404 | 22,673 | 23,301 |
| Lone Star GCD<br>Total                  |             | Gulf Coast Aquifer<br>System | 91,146 | 64,004 | 64,004 | 64,004 | 64,004 | 64,004 | 64,004 |
| Lower Trinity GCD                       | Polk        | Chicot Aquifer               | 0      | 0      | 0      | 0      | 0      | 0      | 0      |
| Lower Trinity GCD                       | Polk        | Evangeline Aquifer           | 8,302  | 8,302  | 8,302  | 8,302  | 8,302  | 8,302  | 8,302  |
| Lower Trinity GCD                       | Polk        | Burkeville confining         | 743    | 743    | 743    | 743    | 743    | 743    | 743    |
| Lower Trinity GCD                       | Polk        | Jasper Aquifer               | 27,663 | 27,663 | 27,663 | 27,663 | 27,663 | 27,663 | 27,663 |
| Lower Trinity GCD                       | San Jacinto | Chicot Aquifer               | 0      | 0      | 0      | 0      | 0      | 0      | 0      |
| Lower Trinity GCD                       | San Jacinto | Evangeline Aquifer           | 8,170  | 8,170  | 8,170  | 8,170  | 8,170  | 8,170  | 8,170  |
| Lower Trinity GCD                       | San Jacinto | Burkeville confining         | 2,697  | 2,697  | 2,697  | 2,697  | 2,697  | 2,697  | 2,697  |
| Lower Trinity GCD                       | San Jacinto | Jasper Aquifer               | 10,116 | 10,116 | 10,116 | 10,116 | 10,116 | 10,116 | 10,116 |
| Lower Trinity<br>GCD Total              |             | Gulf Coast Aquifer<br>System | 57,691 | 57,691 | 57,691 | 57,691 | 57,691 | 57,691 | 57,691 |
| Southeast Texas                         | Hardin      | Chicot Aquifer               | 1,262  | 1,262  | 1,262  | 1,262  | 1,262  | 1,262  | 1,262  |
| Southeast Texas                         | Hardin      | Evangeline Aquifer           | 33,665 | 33,665 | 33,665 | 33,665 | 33,665 | 33,665 | 33,665 |
| Southeast Texas                         | Hardin      | Burkeville confining         | 0      | 0      | 0      | 0      | 0      | 0      | 0      |
| Southeast Texas                         | Hardin      | Jasper Aquifer               | 0      | 0      | 0      | 0      | 0      | 0      | 0      |
| Southeast Texas                         | Jasper      | Chicot Aquifer               | 10,827 | 10,827 | 10,827 | 10,827 | 10,827 | 10,827 | 10,827 |
| Southeast Texas                         | Jasper      | Evangeline Aquifer           | 40,648 | 40,648 | 40,648 | 40,648 | 40,648 | 40,648 | 40,648 |
| Southeast Texas                         | Jasper      | Burkeville confining         | 1      | 1      | 1      | 1      | 1      | 1      | 1      |
| Southeast Texas                         | Jasper      | Jasper Aquifer               | 16,008 | 16,008 | 16,008 | 16,008 | 16,008 | 16,008 | 16,008 |
| Southeast Texas                         | Newton      | Chicot Aquifer               | 500    | 500    | 500    | 500    | 500    | 500    | 500    |
| Southeast Texas                         | Newton      | Evangeline Aquifer           | 21,343 | 21,343 | 21,343 | 21,343 | 21,343 | 21,343 | 21,343 |
| Southeast Texas                         | Newton      | Burkeville confining         | 0      | 0      | 0      | 0      | 0      | 0      | 0      |
| Southeast Texas                         | Newton      | Jasper Aquifer               | 12,376 | 12,376 | 12,376 | 12,376 | 12,376 | 12,376 | 12,376 |
| Southeast Texas                         | Tyler       | Chicot Aquifer               | 0      | 0      | 0      | 0      | 0      | 0      | 0      |

GAM Run 16-024 MAG: Modeled Available Groundwater for the Gulf Coast Aquifer System in Groundwater Management Area 14 December 15, 2016

Page 16 of 30

| Groundwater                                |            |                              |         |         |         |         |         |         |         |
|--|------------|------------------------------|---------|---------|---------|---------|---------|---------|---------|
| Conservation                               | Committee  | A:                           | 2010    | 2020    | 2020    | 2040    | 2050    | 2060    | 2070    |
| District                                   | County     | Aquifer                      | 2010    | 2020    | 2030    | 2040    | 2050    | 2060    | 2070    |
| Southeast Texas                            | Tyler      | Evangeline Aquifer           | 20,576  | 20,576  | 20,576  | 20,576  | 20,576  | 20,576  | 20,576  |
| Southeast Texas                            | Tyler      | Burkeville confining         | 1       | 1       | 1       | 1       | 1       | 1       | 1       |
| Southeast Texas                            | Tyler      | Jasper Aquifer               | 17,634  | 17,634  | 17,634  | 17,634  | 17,634  | 17,634  | 17,634  |
| Southeast Texas<br>GCD Total               |            | Gulf Coast Aquifer<br>System | 174,841 | 174,841 | 174,841 | 174,841 | 174,841 | 174,841 | 174,841 |
| Total (groundwater conservation districts) |            | Gulf Coast Aquifer<br>System | 469,907 | 442,813 | 442936  | 442,979 | 443,022 | 443,066 | 443,117 |
| No District-County                         | Chambers   | Chicot Aquifer               | 22,573  | 22,573  | 22,573  | 22,573  | 22,573  | 22,573  | 22,573  |
| No District-County                         | Chambers   | Evangeline Aquifer           | 378     | 378     | 378     | 378     | 378     | 378     | 378     |
| No District-County                         | Jefferson  | Chicot Aquifer               | 2,426   | 2,426   | 2,426   | 2,426   | 2,426   | 2,426   | 2,426   |
| No District-County                         | Jefferson  | Evangeline Aquifer           | 100     | 100     | 100     | 100     | 100     | 100     | 100     |
| No District-County                         | Liberty    | Chicot Aquifer               | 14,571  | 14,571  | 14,572  | 14,572  | 14,572  | 14,572  | 14,572  |
| No District-County                         | Liberty    | Evangeline Aquifer           | 27,654  | 27,654  | 27,656  | 27,655  | 27,656  | 27,656  | 27,656  |
| No District-County                         | Liberty    | Burkeville confining         | 215     | 215     | 215     | 215     | 215     | 215     | 215     |
| No District-County                         | Liberty    | Jasper Aquifer               | 787     | 787     | 787     | 787     | 787     | 787     | 787     |
| No District-County                         | Orange     | Chicot Aquifer               | 18,162  | 18,162  | 18,162  | 18,162  | 18,162  | 18,162  | 18,162  |
| No District-County                         | Orange     | Evangeline Aquifer           | 1,202   | 1,202   | 1,202   | 1,202   | 1,202   | 1,202   | 1,202   |
| No District-County                         | Washington | Evangeline Aquifer           | 3,236   | 3,236   | 3,236   | 3,236   | 3,236   | 3,236   | 3,236   |
| No District-County                         | Washington | Burkeville confining         | 367     | 367     | 367     | 367     | 367     | 367     | 367     |
| No District-County                         | Washington | Jasper Aquifer               | 9,428   | 9,428   | 9,428   | 9,428   | 9,428   | 9,428   | 9,428   |
| No District-<br>County Total               |            | Gulf Coast Aquifer<br>System | 101,100 | 101,100 | 101,103 | 101,101 | 101,102 | 101,103 | 101,103 |

Page 17 of 30

| Groundwater<br>Conservation<br>District | County  | Aquifer                      | 2010    | 2020    | 2030    | 2040    | 2050    | 2060    | 2070    |
|---|---|------------------------------|---------|---------|---------|---------|---------|---------|---------|
| GMA 14                                  | Total (all areas except subsidence districts) | Gulf Coast Aquifer<br>System | 571,007 | 543,913 | 544,039 | 544,080 | 544,124 | 544,169 | 544,020 |

Page 18 of 30

TABLE 2. GROUNDWATER PUMPAGE PROJECTIONS FOR THE GULF COAST AQUIFER SYSTEM IN GROUNDWATER MANAGEMENT AREA 14 FOR SUBSIDENCE DISTRICT COUNTIES FOR EACH DECADE BETWEEN 2010 AND 2070. VALUES ARE IN ACRE-FEET PER YEAR.

| Subsidence                                       |                                    |                              |         |         |         |         |         |         |         |
|--|------------------------------------|------------------------------|---------|---------|---------|---------|---------|---------|---------|
| District   | County                             | Aquifer                      | 2010    | 2020    | 2030    | 2040    | 2050    | 2060    | 2070    |
| Fort Bend  | Fort Bend                          | Chicot Aquifer               | 46,789  | 58,200  | 52,663  | 62,635  | 72,957  | 84,002  | 95,430  |
| Fort Bend  | Fort Bend                          | Evangeline Aquifer           | 75,249  | 71,572  | 51,072  | 56,656  | 61,875  | 66,942  | 71,651  |
| Fort Bend  | Fort Bend                          | Burkeville confining         | 0       | 0       | 0       | 0       | 0       | 0       | 0       |
| Fort Bend  | Fort Bend                          | Jasper Aquifer               | 0       | 0       | 0       | 0       | 0       | 0       | 0       |
| Fort Bend  |                                    | Gulf Coast Aquifer           |         |         |         |         |         |         |         |
| Subsidence                                       |                                    | System                       | 122,038 | 129,772 | 103,735 | 119,291 | 134,832 | 150,944 | 167,081 |
| District Total                                   |                                    | System                       | 122,030 | 129,772 | 103,733 | 119,291 | 134,032 | 130,744 | 107,001 |
| Harris-Galveston                                 | Galveston                          | Chicot Aquifer               | 4,850   | 5,819   | 6,537   | 7,153   | 7,748   | 8,303   | 8,759   |
| Harris-Galveston                                 | Galveston                          | Evangeline Aquifer           | 167     | 215     | 254     | 284     | 314     | 346     | 371     |
| Harris-Galveston                                 | Harris                             | Chicot Aquifer               | 92,348  | 136,640 | 108,694 | 80,512  | 86,842  | 90,290  | 93,457  |
| Harris-Galveston                                 | Harris                             | Evangeline Aquifer           | 224,465 | 264,588 | 176,427 | 114,821 | 121,148 | 126,231 | 130,840 |
| Harris-Galveston                                 | Harris                             | Burkeville confining         | 0       | 0       | 0       | 0       | 0       | 0       | 0       |
| Harris-Galveston                                 | Harris                             | Jasper Aquifer               | 6,067   | 8,212   | 5,432   | 3,164   | 3,368   | 3,519   | 3,644   |
| Harris-Galveston<br>Subsidence<br>District Total |                                    | Gulf Coast Aquifer<br>System | 327,897 | 415,474 | 297,343 | 205,935 | 219,420 | 228,688 | 237,071 |
| GMA 14   | Total<br>(subsidence<br>districts) | Gulf Coast Aquifer<br>System | 449,935 | 545,246 | 401,078 | 325,226 | 354,252 | 379,632 | 404,152 |

GAM Run 16-024 MAG: Modeled Available Groundwater for the Gulf Coast Aquifer System in Groundwater Management Area 14 December 15, 2016

Page 19 of 30

TABLE 3. MODELED AVAILABLE GROUNDWATER AND PROJECTED GROUNDWATER PUMPAGE VALUES (IN ITALICS) BY DECADE FOR THE GULF COAST AQUIFER SYSTEM IN GROUNDWATER MANAGEMENT AREA 14. RESULTS ARE IN ACRE-FEET PER YEAR AND ARE SUMMARIZED BY COUNTY, REGIONAL WATER PLANNING AREA (RWPA), RIVER BASIN, AND AQUIFER.

| County    | RWPA | River Basin         | Gulf Coast Aquifer System | 2020   | 2030   | 2040   | 2050   | 2060   | 2070   |
|-----------|------|---------------------|---------------------------|--------|--------|--------|--------|--------|--------|
| Austin    | Н    | Brazos-Colorado     | Chicot Aquifer            | 1,005  | 1,005  | 1,005  | 1,005  | 1,005  | 1,005  |
| Austin    | Н    | Brazos-Colorado     | Evangeline Aquifer        | 14,517 | 14,517 | 14,517 | 14,517 | 14,517 | 14,517 |
| Austin    | Н    | Brazos-Colorado     | Burkeville confining unit | 0      | 0      | 0      | 0      | 0      | 0      |
| Austin    | Н    | Brazos-Colorado     | Jasper Aquifer            | 76     | 76     | 76     | 76     | 76     | 76     |
| Austin    | Н    | Brazos              | Chicot Aquifer            | 295    | 295    | 295    | 295    | 295    | 295    |
| Austin    | Н    | Brazos              | Evangeline Aquifer        | 5,458  | 5,458  | 5,458  | 5,458  | 5,458  | 5,458  |
| Austin    | Н    | Brazos              | Burkeville confining unit | 0      | 0      | 0      | 0      | 0      | 0      |
| Austin    | Н    | Brazos              | Jasper Aquifer            | 826    | 826    | 826    | 826    | 826    | 826    |
| Austin    | Н    | Colorado            | Chicot Aquifer            | 0      | 0      | 0      | 0      | 0      | 0      |
| Austin    | Н    | Colorado            | Evangeline Aquifer        | 23     | 23     | 23     | 23     | 23     | 23     |
| Austin    | Н    | Colorado            | Burkeville confining unit | 0      | 0      | 0      | 0      | 0      | 0      |
| Austin    | Н    | Colorado            | Jasper Aquifer            | 98     | 98     | 98     | 98     | 98     | 98     |
| Brazoria  | Н    | Brazos-Colorado     | Chicot Aquifer            | 9,134  | 8,929  | 8,735  | 8,474  | 8,217  | 7,986  |
| Brazoria  | Н    | Brazos-Colorado     | Evangeline Aquifer        | 1      | 1      | 2      | 2      | 2      | 2      |
| Brazoria  | Н    | Brazos              | Chicot Aquifer            | 3,223  | 3,057  | 2,992  | 2,923  | 2,865  | 2,821  |
| Brazoria  | Н    | Brazos              | Evangeline Aquifer        | 0      | 0      | 0      | 0      | 0      | 0      |
| Brazoria  | Н    | San Jacinto-Brazos  | Chicot Aquifer            | 26,684 | 27,178 | 27,481 | 27,854 | 28,213 | 28,537 |
| Brazoria  | Н    | San Jacinto-Brazos  | Evangeline Aquifer        | 11,375 | 11,374 | 11,374 | 11,374 | 11,374 | 11,374 |
| Chambers  | Н    | Neches-Trinity      | Chicot Aquifer            | 10,798 | 10,798 | 10,798 | 10,798 | 10,798 | 10,798 |
| Chambers  | Н    | Neches-Trinity      | Evangeline Aquifer        | 0      | 0      | 0      | 0      | 0      | 0      |
| Chambers  | Н    | Trinity-San Jacinto | Chicot Aquifer            | 1,671  | 1,671  | 1,671  | 1,671  | 1,671  | 1,671  |
| Chambers  | Н    | Trinity-San Jacinto | Evangeline Aquifer        | 378    | 378    | 378    | 378    | 378    | 378    |
| Chambers  | Н    | Trinity             | Chicot Aquifer            | 10,104 | 10,104 | 10,104 | 10,104 | 10,104 | 10,104 |
| Chambers  | Н    | Trinity             | Evangeline Aquifer        | 0      | 0      | 0      | 0      | 0      | 0      |
| Fort Bend | Н    | Brazos-Colorado     | Chicot Aquifer            | 6,338  | 7,157  | 8,493  | 10,447 | 13,307 | 17,077 |
| Fort Bend | Н    | Brazos-Colorado     | Evangeline Aquifer        | 563    | 728    | 1,079  | 1,584  | 2,310  | 3,256  |

GAM Run 16-024 MAG: Modeled Available Groundwater for the Gulf Coast Aquifer System in Groundwater Management Area 14 December 15, 2016

Page 20 of 30

| County    | RWPA | River Basin        | Gulf Coast Aquifer System | 2020   | 2030   | 2040   | 2050   | 2060   | 2070         |
|-----------|------|--------------------|---------------------------|--------|--------|--------|--------|--------|--------------|
| Fort Bend | Н    | Brazos-Colorado    | Burkeville confining unit | 0      | 0      | 0      | 0      | 0      | 0            |
| Fort Bend | Н    | Brazos-Colorado    | Jasper Aquifer            | 0      | 0      | 0      | 0      | 0      | 0            |
| Fort Bend | Н    | Brazos             | Chicot Aquifer            | 25,117 | 24,308 | 30,446 | 36,552 | 42,837 | 49,006       |
| Fort Bend | Н    | Brazos             | Evangeline Aquifer        | 17,216 | 13,537 | 16,080 | 18,582 | 21,174 | 23,754       |
| Fort Bend | Н    | Brazos             | Burkeville confining unit | 0      | 0      | 0      | 0      | 0      | 0            |
| Fort Bend | Н    | Brazos             | Jasper Aquifer            | 0      | 0      | 0      | 0      | 0      | 0            |
| Fort Bend | Н    | San Jacinto-Brazos | Chicot Aquifer            | 17,810 | 15,117 | 17,542 | 19,801 | 21,707 | 23,191       |
| Fort Bend | Н    | San Jacinto-Brazos | Evangeline Aquifer        | 35,680 | 25,524 | 28,118 | 30,370 | 32,165 | 33,366       |
| Fort Bend | Н    | San Jacinto-Brazos | Burkeville confining unit | 0      | 0      | 0      | 0      | 0      | 0            |
| Fort Bend | Н    | San Jacinto-Brazos | Jasper Aquifer            | 0      | 0      | 0      | 0      | 0      | 0            |
| Fort Bend | Н    | San Jacinto        | Chicot Aquifer            | 8,936  | 6,081  | 6,153  | 6,157  | 6,151  | 6,156        |
| Fort Bend | Н    | San Jacinto        | Evangeline Aquifer        | 18,113 | 11,282 | 11,379 | 11,340 | 11,293 | 11,275       |
| Fort Bend | Н    | San Jacinto        | Burkeville confining unit | 0      | 0      | 0      | 0      | 0      | 0            |
| Fort Bend | Н    | San Jacinto        | Jasper Aquifer            | 0      | 0      | 0      | 0      | 0      | 0            |
| Galveston | Н    | Neches-Trinity     | Chicot Aquifer            | 0      | 0      | 0      | 0      | 0      | 1            |
| Galveston | Н    | San Jacinto-Brazos | Chicot Aquifer            | 5,819  | 6,537  | 7,153  | 7,748  | 8,303  | <i>8,759</i> |
| Galveston | Н    | San Jacinto-Brazos | Evangeline Aquifer        | 215    | 254    | 284    | 314    | 346    | 371          |
| Grimes    | G    | Brazos             | Chicot Aquifer            | 0      | 0      | 0      | 0      | 0      | 0            |
| Grimes    | G    | Brazos             | Evangeline Aquifer        | 2,256  | 2,256  | 2,256  | 2,256  | 2,256  | 2,256        |
| Grimes    | G    | Brazos             | Burkeville confining unit | 0      | 0      | 0      | 0      | 0      | 0            |
| Grimes    | G    | Brazos             | Jasper Aquifer            | 8,624  | 8,624  | 8,624  | 8,624  | 8,624  | 8,624        |
| Grimes    | G    | San Jacinto        | Chicot Aquifer            | 0      | 0      | 0      | 0      | 0      | 0            |
| Grimes    | G    | San Jacinto        | Evangeline Aquifer        | 743    | 743    | 743    | 743    | 743    | 743          |
| Grimes    | G    | San Jacinto        | Burkeville confining unit | 0      | 0      | 0      | 0      | 0      | 0            |
| Grimes    | G    | San Jacinto        | Jasper Aquifer            | 1,451  | 1,451  | 1,451  | 1,451  | 1,451  | 1,451        |
| Grimes    | G    | Trinity            | Jasper Aquifer            | 922    | 922    | 922    | 922    | 922    | 922          |
| Hardin    | I    | Neches             | Chicot Aquifer            | 1,262  | 1,262  | 1,262  | 1,262  | 1,262  | 1,262        |
| Hardin    | I    | Neches             | Evangeline Aquifer        | 33,527 | 33,527 | 33,527 | 33,527 | 33,527 | 33,527       |
| Hardin    | I    | Neches             | Burkeville confining unit | 0      | 0      | 0      | 0      | 0      | 0            |

GAM Run 16-024 MAG: Modeled Available Groundwater for the Gulf Coast Aquifer System in Groundwater Management Area 14 December 15, 2016

Page 21 of 30

| County    | RWPA | River Basin         | Gulf Coast Aquifer System   | 2020    | 2030    | 2040    | 2050    | 2060    | 2070    |
|-----------|------|---------------------|-----------------------------|---------|---------|---------|---------|---------|---------|
| Hardin    | I    | Neches              | Jasper Aquifer              | 0       | 0       | 0       | 0       | 0       | 0       |
| Hardin    | I    | Trinity             | Chicot Aquifer              | 0       | 0       | 0       | 0       | 0       | 0       |
| Hardin    | I    | Trinity             | Evangeline Aquifer          | 138     | 138     | 138     | 138     | 138     | 138     |
| Hardin    | I    | Trinity             | Burkeville confining unit   | 0       | 0       | 0       | 0       | 0       | 0       |
| Hardin    | I    | Trinity             | Jasper Aquifer              | 0       | 0       | 0       | 0       | 0       | 0       |
| Harris    | Н    | San Jacinto-Brazos  | Chicot Aquifer              | 4,331   | 4,858   | 5,405   | 5,959   | 6,383   | 6,853   |
| Harris    | Н    | San Jacinto-Brazos  | Evangeline Aquifer          | 1,975   | 2,096   | 2,211   | 2,323   | 2,435   | 2,544   |
| Harris    | Н    | San Jacinto         | Chicot Aquifer              | 129,749 | 101,232 | 72,499  | 78,104  | 81,042  | 83,662  |
| Harris    | Н    | San Jacinto         | Evangeline Aquifer          | 262,218 | 173,938 | 112,257 | 118,444 | 123,397 | 127,883 |
| Harris    | Н    | San Jacinto         | Burkeville confining unit   | 0       | 0       | 0       | 0       | 0       | 0       |
| Harris    | Н    | San Jacinto         | Jasper Aquifer              | 8,212   | 5,432   | 3,164   | 3,368   | 3,519   | 3,644   |
| Harris    | Н    | Trinity-San Jacinto | Chicot Aquifer              | 2,560   | 2,604   | 2,609   | 2,779   | 2,865   | 2,942   |
| Harris    | Н    | Trinity-San Jacinto | Evangeline Aquifer          | 395     | 393     | 353     | 382     | 398     | 412     |
| Harris    | Н    | Trinity-San Jacinto | B Burkeville confining unit | 0       | 0       | 0       | 0       | 0       | 0       |
| Harris    | Н    | Trinity-San Jacinto | Jasper Aquifer              | 0       | 0       | 0       | 0       | 0       | 0       |
| Jasper    | I    | Neches              | Chicot Aquifer              | 7,717   | 7,717   | 7,717   | 7,717   | 7,717   | 7,717   |
| Jasper    | I    | Neches              | Evangeline Aquifer          | 17,407  | 17,407  | 17,407  | 17,407  | 17,407  | 17,407  |
| Jasper    | I    | Neches              | Burkeville confining unit   | 0       | 0       | 0       | 0       | 0       | 0       |
| Jasper    | I    | Neches              | Jasper Aquifer              | 12,506  | 12,506  | 12,506  | 12,506  | 12,506  | 12,506  |
| Jasper    | I    | Sabine              | Chicot Aquifer              | 3,110   | 3,110   | 3,110   | 3,110   | 3,110   | 3,110   |
| Jasper    | I    | Sabine              | Evangeline Aquifer          | 23,241  | 23,241  | 23,241  | 23,241  | 23,241  | 23,241  |
| Jasper    | I    | Sabine              | Burkeville confining unit   | 1       | 1       | 1       | 1       | 1       | 1       |
| Jasper    | I    | Sabine              | Jasper Aquifer              | 3,502   | 3,502   | 3,502   | 3,502   | 3,502   | 3,502   |
| Jefferson | I    | Neches-Trinity      | Chicot Aquifer              | 1,722   | 1,722   | 1,722   | 1,722   | 1,722   | 1,722   |
| Jefferson | I    | Neches-Trinity      | Evangeline Aquifer          | 0       | 0       | 0       | 0       | 0       | 0       |
| Jefferson | I    | Neches              | Chicot Aquifer              | 703     | 703     | 703     | 703     | 703     | 703     |
| Jefferson | I    | Neches              | Evangeline Aquifer          | 100     | 100     | 100     | 100     | 100     | 100     |
| Liberty   | Н    | Neches-Trinity      | Chicot Aquifer              | 327     | 327     | 327     | 327     | 327     | 327     |
| Liberty   | Н    | Neches-Trinity      | Evangeline Aquifer          | 37      | 37      | 37      | 37      | 37      | 37      |

GAM Run 16-024 MAG: Modeled Available Groundwater for the Gulf Coast Aquifer System in Groundwater Management Area 14 December 15, 2016

Page 22 of 30

| County     | RWPA | River Basin         | Gulf Coast Aquifer System | 2020   | 2030   | 2040   | 2050   | 2060   | 2070   |
|------------|------|---------------------|---------------------------|--------|--------|--------|--------|--------|--------|
| Liberty    | Н    | Neches              | Chicot Aquifer            | 2,804  | 2,804  | 2,804  | 2,804  | 2,804  | 2,804  |
| Liberty    | Н    | Neches              | Evangeline Aquifer        | 2,267  | 2,267  | 2,267  | 2,267  | 2,267  | 2,267  |
| Liberty    | Н    | Neches              | Burkeville confining unit | 0      | 0      | 0      | 0      | 0      | 0      |
| Liberty    | Н    | Neches              | Jasper Aquifer            | 0      | 0      | 0      | 0      | 0      | 0      |
| Liberty    | Н    | San Jacinto         | Chicot Aquifer            | 753    | 754    | 753    | 754    | 754    | 754    |
| Liberty    | Н    | San Jacinto         | Evangeline Aquifer        | 4,322  | 4,323  | 4,322  | 4,323  | 4,323  | 4,323  |
| Liberty    | Н    | San Jacinto         | Burkeville confining unit | 215    | 215    | 215    | 215    | 215    | 215    |
| Liberty    | Н    | San Jacinto         | Jasper Aquifer            | 787    | 787    | 787    | 787    | 787    | 787    |
| Liberty    | Н    | Trinity-San Jacinto | Chicot Aquifer            | 3,160  | 3,160  | 3,160  | 3,160  | 3,160  | 3,160  |
| Liberty    | Н    | Trinity-San Jacinto | Evangeline Aquifer        | 5,690  | 5,690  | 5,690  | 5,690  | 5,690  | 5,690  |
| Liberty    | Н    | Trinity-San Jacinto | Burkeville confining unit | 0      | 0      | 0      | 0      | 0      | 0      |
| Liberty    | Н    | Trinity-San Jacinto | Jasper Aquifer            | 0      | 0      | 0      | 0      | 0      | 0      |
| Liberty    | Н    | Trinity             | Chicot Aquifer            | 7,528  | 7,528  | 7,528  | 7,528  | 7,528  | 7,528  |
| Liberty    | Н    | Trinity             | Evangeline Aquifer        | 15,339 | 15,339 | 15,339 | 15,339 | 15,339 | 15,339 |
| Liberty    | Н    | Trinity             | Burkeville confining unit | 0      | 0      | 0      | 0      | 0      | 0      |
| Liberty    | Н    | Trinity             | Jasper Aquifer            | 0      | 0      | 0      | 0      | 0      | 0      |
| Montgomery | Н    | San Jacinto         | Chicot Aquifer            | 12,600 | 13,870 | 13,944 | 15,026 | 14,717 | 14,175 |
| Montgomery | Н    | San Jacinto         | Evangeline Aquifer        | 27,525 | 27,553 | 27,773 | 26,575 | 26,615 | 26,529 |
| Montgomery | Н    | San Jacinto         | Burkeville confining unit | 0      | 0      | 0      | 0      | 0      | 0      |
| Montgomery | Н    | San Jacinto         | Jasper Aquifer            | 23,880 | 22,582 | 22,288 | 22,404 | 22,673 | 23,301 |
| Newton     | I    | Neches              | Jasper Aquifer            | 176    | 176    | 176    | 176    | 176    | 176    |
| Newton     | I    | Sabine              | Chicot Aquifer            | 500    | 500    | 500    | 500    | 500    | 500    |
| Newton     | I    | Sabine              | Evangeline Aquifer        | 21,343 | 21,343 | 21,343 | 21,343 | 21,343 | 21,343 |
| Newton     | I    | Sabine              | Burkeville confining unit | 0      | 0      | 0      | 0      | 0      | 0      |
| Newton     | I    | Sabine              | Jasper Aquifer            | 12,200 | 12,200 | 12,200 | 12,200 | 12,200 | 12,200 |
| Orange     | I    | Neches-Trinity      | Chicot Aquifer            | 256    | 256    | 256    | 256    | 256    | 256    |
| Orange     | I    | Neches-Trinity      | Evangeline Aquifer        | 0      | 0      | 0      | 0      | 0      | 0      |
| Orange     | I    | Neches              | Chicot Aquifer            | 2,162  | 2,162  | 2,162  | 2,162  | 2,162  | 2,162  |
| Orange     | I    | Neches              | Evangeline Aquifer        | 1,125  | 1,125  | 1,125  | 1,125  | 1,125  | 1,125  |

GAM Run 16-024 MAG: Modeled Available Groundwater for the Gulf Coast Aquifer System in Groundwater Management Area 14 December 15, 2016

Page 23 of 30

| County      | RWPA | River Basin | Gulf Coast Aquifer System | 2020   | 2030   | 2040   | 2050   | 2060   | 2070   |
|-------------|------|-------------|---------------------------|--------|--------|--------|--------|--------|--------|
| Orange      | I    | Sabine      | Chicot Aquifer            | 15,744 | 15,744 | 15,744 | 15,744 | 15,744 | 15,744 |
| Orange      | I    | Sabine      | Evangeline Aquifer        | 77     | 77     | 77     | 77     | 77     | 77     |
| Polk        | I    | Neches      | Chicot Aquifer            | 0      | 0      | 0      | 0      | 0      | 0      |
| Polk        | I    | Neches      | Evangeline Aquifer        | 3,582  | 3,582  | 3,582  | 3,582  | 3,582  | 3,582  |
| Polk        | I    | Neches      | Burkeville confining unit | 118    | 118    | 118    | 118    | 118    | 118    |
| Polk        | I    | Neches      | Jasper Aquifer            | 11,197 | 11,197 | 11,197 | 11,197 | 11,197 | 11,197 |
| Polk        | Н    | Trinity     | Chicot Aquifer            | 0      | 0      | 0      | 0      | 0      | 0      |
| Polk        | Н    | Trinity     | Evangeline Aquifer        | 4,720  | 4,720  | 4,720  | 4,720  | 4,720  | 4,720  |
| Polk        | Н    | Trinity     | Burkeville confining unit | 625    | 625    | 625    | 625    | 625    | 625    |
| Polk        | Н    | Trinity     | Jasper Aquifer            | 16,465 | 16,465 | 16,465 | 16,465 | 16,465 | 16,465 |
| San Jacinto | Н    | San Jacinto | Chicot Aquifer            | 0      | 0      | 0      | 0      | 0      | 0      |
| San Jacinto | Н    | San Jacinto | Evangeline Aquifer        | 5,744  | 5,744  | 5,744  | 5,744  | 5,744  | 5,744  |
| San Jacinto | Н    | San Jacinto | Burkeville confining unit | 0      | 0      | 0      | 0      | 0      | 0      |
| San Jacinto | Н    | San Jacinto | Jasper Aquifer            | 4,636  | 4,636  | 4,636  | 4,636  | 4,636  | 4,636  |
| San Jacinto | Н    | Trinity     | Chicot Aquifer            | 0      | 0      | 0      | 0      | 0      | 0      |
| San Jacinto | Н    | Trinity     | Evangeline Aquifer        | 2,426  | 2,426  | 2,426  | 2,426  | 2,426  | 2,426  |
| San Jacinto | Н    | Trinity     | Burkeville confining unit | 2,697  | 2,697  | 2,697  | 2,697  | 2,697  | 2,697  |
| San Jacinto | Н    | Trinity     | Jasper Aquifer            | 5,480  | 5,480  | 5,480  | 5,480  | 5,480  | 5,480  |
| Tyler       | I    | Neches      | Chicot Aquifer            | 0      | 0      | 0      | 0      | 0      | 0      |
| Tyler       | I    | Neches      | Evangeline Aquifer        | 20,576 | 20,576 | 20,576 | 20,576 | 20,576 | 20,576 |
| Tyler       | I    | Neches      | Burkeville confining unit | 1      | 1      | 1      | 1      | 1      | 1      |
| Tyler       | I    | Neches      | Jasper Aquifer            | 17,634 | 17,634 | 17,634 | 17,634 | 17,634 | 17,634 |
| Walker      | Н    | San Jacinto | Chicot Aquifer            | 0      | 0      | 0      | 0      | 0      | 0      |
| Walker      | Н    | San Jacinto | Evangeline Aquifer        | 2,000  | 2,000  | 2,000  | 2,000  | 2,000  | 2,000  |
| Walker      | Н    | San Jacinto | Burkeville confining unit | 0      | 0      | 0      | 0      | 0      | 0      |
| Walker      | Н    | San Jacinto | Jasper Aquifer            | 7,107  | 7,107  | 7,107  | 7,107  | 7,107  | 7,107  |
| Walker      | Н    | Trinity     | Jasper Aquifer            | 8,866  | 8,866  | 8,866  | 8,866  | 8,866  | 8,866  |
| Waller      | Н    | Brazos      | Chicot Aquifer            | 256    | 256    | 256    | 256    | 256    | 256    |
| Waller      | Н    | Brazos      | Evangeline Aquifer        | 14,363 | 14,363 | 14,363 | 14,363 | 14,363 | 14,363 |

GAM Run 16-024 MAG: Modeled Available Groundwater for the Gulf Coast Aquifer System in Groundwater Management Area 14 December 15, 2016

Page 24 of 30

| County     | RWPA | River Basin | Gulf Coast Aquifer System  | 2020      | 2030    | 2040    | 2050      | 2060    | 2070    |
|------------|------|-------------|--|-----------|---------|---------|-----------|---------|---------|
|            |      |             |  |           |         |         |           |         |         |
| Waller     | Н    | Brazos      | Burkeville confining unit  | 0         | 0       | 0       | 0         | 0       | 0       |
| Waller     | Н    | Brazos      | Jasper Aquifer   | 300       | 300     | 300     | 300       | 300     | 300     |
| Waller     | Н    | San Jacinto | Chicot Aquifer   | 44        | 44      | 44      | 44        | 44      | 44      |
| Waller     | Н    | San Jacinto | Evangeline Aquifer   | 26,630    | 26,630  | 26,630  | 26,630    | 26,630  | 26,630  |
| Waller     | Н    | San Jacinto | Burkeville confining unit  | 0         | 0       | 0       | 0         | 0       | 0       |
| Waller     | Н    | San Jacinto | Jasper Aquifer   | 0         | 0       | 0       | 0         | 0       | 0       |
| Washington | G    | Brazos      | Evangeline Aquifer   | 3,236     | 3,236   | 3,236   | 3,236     | 3,236   | 3,236   |
| Washington | G    | Brazos      | Burkeville confining unit  | 367       | 367     | 367     | 367       | 367     | 367     |
| Washington | G    | Brazos      | Jasper Aquifer   | 9,356     | 9,356   | 9,356   | 9,356     | 9,356   | 9,356   |
| Washington | G    | Colorado    | Jasper Aquifer   | 72        | 72      | 72      | 72        | 72      | 72      |
| GMA 14     |      |             | Gulf Coast Aquifer System  | 1,089,160 | 945,116 | 869,306 | 898,377   | 923,801 | 948,373 |
| Total      |      |             | , and a special specia | ,::0,200  | ,===    | ,       | <b>/-</b> | /       | ,       |

GAM Run 16-024 MAG: Modeled Available Groundwater for the Gulf Coast Aquifer System in Groundwater Management Area 14

December 15, 2016

Page 25 of 30

#### LIMITATIONS:

The groundwater model used in completing this analysis is the best available scientific tool that can be used to meet the stated objectives. To the extent that this analysis will be used for planning purposes and/or regulatory purposes related to pumping in the past and into the future, it is important to recognize the assumptions and limitations associated with the use of the results. In reviewing the use of models in environmental regulatory decision making, the National Research Council (2007) noted:

"Models will always be constrained by computational limitations, assumptions, and knowledge gaps. They can best be viewed as tools to help inform decisions rather than as machines to generate truth or make decisions. Scientific advances will never make it possible to build a perfect model that accounts for every aspect of reality or to prove that a given model is correct in all respects for a particular regulatory application. These characteristics make evaluation of a regulatory model more complex than solely a comparison of measurement data with model results."

A key aspect of using the groundwater model to evaluate historic groundwater flow conditions includes the assumptions about the location in the aquifer where historic pumping was placed. Understanding the amount and location of historic pumping is as important as evaluating the volume of groundwater flow into and out of the district, between aquifers within the district (as applicable), interactions with surface water (as applicable), recharge to the aquifer system (as applicable), and other metrics that describe the impacts of that pumping. In addition, assumptions regarding precipitation, recharge, and streamflow are specific to a particular historic time period.

Because the application of the groundwater model was designed to address regional scale questions, the results are most effective on a regional scale. The TWDB makes no warranties or representations relating to the actual conditions of any aquifer at a particular location or at a particular time.

It is important for groundwater conservation districts to monitor groundwater pumping and groundwater levels in the aquifer. Because of the limitations of the groundwater model and the assumptions in this analysis, it is important that the groundwater conservation districts work with the TWDB to refine this analysis in the future given the reality of how the aquifer responds to the actual amount and location of pumping now and in the future. Historic precipitation patterns also need to be placed in context as future climatic conditions, such as dry and wet year precipitation patterns, may differ and affect groundwater flow conditions.

GAM Run 16-024 MAG: Modeled Available Groundwater for the Gulf Coast Aquifer System in Groundwater Management Area 14

December 15, 2016

Page 26 of 30

#### Model "Dry" Cells

The predictive model run for this analysis results in water levels in some model cells dropping below the base elevation of the cell during the simulation. In terms of water level the cells have gone dry. However, as noted in the model assumptions the transmissivity of the cell remains constant and will produce water.

A total of 591cells out of 10,968 cells (five percent) go "dry" in the Chicot Aquifer (Layer 1) along the thinnest part of the outcrop. There are 19 dry cells out of 8,184 total cells (0.02 percent) in the thinnest part of the Burkeville confining unit (Layer 3), and 18 dry cells out of 10,815 total cells (0.02 percent) in the thinnest part of the Jasper Aquifer (Layer 4) outcrop. As noted in the model assumptions pumping from dry cells is included in the modeled available groundwater values. Total pumping from dry cells in the Chicot Aquifer in model year 2070 is 77 acre-feet in Montgomery County. There are no dry cells for the model run in the Evangeline Aquifer. Total pumping from dry cells in the Burkeville Confining unit in model year 2070 is 2,697 acre-feet in San Jacinto County. The total pumping from dry cells in the Jasper Aquifer in model year 2070 is 5,084 acre-feet in Grimes, Jasper, Newton, Polk, Trinity, Tyler, and Walker counties.

GAM Run 16-024 MAG: Modeled Available Groundwater for the Gulf Coast Aquifer System in Groundwater Management Area 14

December 15, 2016

Page 27 of 30

#### **REFERENCES:**

- Groundwater Management Area 14 (GMA 14), Mullican and Associates, and Freese and Nichols, Inc, 2016, Desired Future Conditions Explanatory Report (Groundwater Management Area 14), April 2016, 1186 p.
- Harbaugh, A. W., 2009, Zonebudget Version 3.01, A computer program for computing subregional water budgets for MODFLOW ground-water flow models, U.S. Geological Survey Groundwater Software.
- Harbaugh, A.W., Banta, E.R., Hill, M.C., and McDonald, M.G., 2000, MODFLOW-2000, The U.S. Geological Survey modular ground-water model-User guide to modularization concepts and the ground-water flow process: U.S. Geological Survey, Open-File Report 00-92.
- Kasmarek, M.C., 2013, Hydrogeology and simulation of groundwater flow and land-surface subsidence in the northern part of the Gulf Coast Aquifer System, Texas, 1891-2009: United States Geological Survey Scientific investigations Report 2012-5154, 55 p. http://www.twdb.texas.gov/groundwater/models/gam/glfc\_n/HAGM.SIR.Version1 .1.November2013.pdf.
- National Research Council, 2007, Models in Environmental Regulatory Decision Making Committee on Models in the Regulatory Decision Process, National Academies Press, Washington D.C., 287 p., <a href="http://www.nap.edu/catalog.php?record\_id=11972">http://www.nap.edu/catalog.php?record\_id=11972</a>.

Texas Water Code, 2011, <a href="http://www.statutes.legis.state.tx.us/docs/WA/pdf/WA.36.pdf">http://www.statutes.legis.state.tx.us/docs/WA/pdf/WA.36.pdf</a>.

 ${\it GAM~Run~16-024~MAG:}\ Modeled\ Available\ Groundwater\ for\ the\ Gulf\ Coast\ Aquifer\ System\ in\ Groundwater\ Management\ Area\ 14$ 

December 15, 2016

Page 28 of 30

### **APPENDIX**

GAM Run 16-024 MAG: Modeled Available Groundwater for the Gulf Coast Aquifer System in Groundwater Management Area 14 December 15, 2016

Page 29 of 30

TABLE A.1 MODEL-CALCULATED AVERAGE DRAWDOWN VALUES (DDN) AND MODELED MAXIMUM SUBSIDENCE COMPARED WITH DESIRED FUTURE CONDITIONS (DFCS) BY COUNTY FOR THE NORTHERN PORTION OF THE GULF COAST AQUIFER SYSTEM IN GROUNDWATER MANAGEMENT AREA 14. ALL VALUES ARE IN FEET.

| County     | Chicot<br>Aquifer<br>DDN | Evangeline<br>Aquifer<br>DDN | Burkeville<br>Confining<br>Unit DDN | Jasper<br>Aquifer<br>DDN | Maximum Subsidence (model estimate) | Chicot<br>Aquifer<br>DFC | Evangeline<br>Aquifer<br>DFC | Burkeville<br>Unit DFC | Jasper<br>Aquifer<br>DFC | Maximum<br>Subsidence<br>DFC |
|------------|--------------------------|------------------------------|-------------------------------------|--------------------------|-------------------------------------|--------------------------|------------------------------|------------------------|--------------------------|------------------------------|
| Austin     | 40                       | 23                           | 23                                  | 76                       | 2.82                                | 39                       | 23                           | 23                     | 76                       | 2.83                         |
| Brazoria   | 23                       | 28                           | na                                  | na                       | na                                  | 23                       | 27                           | na                     | na                       | ns                           |
| Chambers   | 33                       | 30                           | na                                  | na                       | na                                  | 32                       | 30                           | na                     | na                       | ns                           |
| Fort Bend* | 54                       | 56                           | 60                                  | 108                      | na                                  | ns                       | ns                           | ns                     | ns                       | ns                           |
| Galveston* | 34                       | 31                           | na                                  | na                       | na                                  | ns                       | ns                           | ns                     | ns                       | ns                           |
| Grimes     | 5                        | 5                            | 6                                   | 53                       | 0.10                                | 5                        | 5                            | 6                      | 52                       | 0.12                         |
| Hardin     | 21                       | 27                           | 29                                  | 90                       | na                                  | 21                       | 27                           | 29                     | 89                       | ns                           |
| Harris*    | 30                       | 5                            | -15                                 | 63                       | na                                  | ns                       | ns                           | ns                     | ns                       | ns                           |
| Jasper     | 24                       | 42                           | 46                                  | 40                       | na                                  | 23                       | 41                           | 46                     | 40                       | ns                           |
| Jefferson  | 16                       | 17                           | na                                  | na                       | na                                  | 15                       | 17                           | na                     | na                       | ns                           |
| Liberty    | 28                       | 29                           | 25                                  | 121                      | na                                  | 27                       | 29                           | 25                     | 120                      | ns                           |
| Montgomery | 26                       | -4                           | -4                                  | 35                       | na                                  | 26                       | -4                           | -4                     | 34                       | ns                           |
| Newton     | 35                       | 45                           | 45                                  | 37                       | na                                  | 35                       | 45                           | 44                     | 37                       | ns                           |

GAM Run 16-024 MAG: Modeled Available Groundwater for the Gulf Coast Aquifer System in Groundwater Management Area 14 December 15, 2016

Page 30 of 30

| County         | Chicot<br>Aquifer<br>DDN | Evangeline<br>Aquifer<br>DDN | Burkeville<br>Confining<br>Unit DDN | Jasper<br>Aquifer<br>DDN | Maximum Subsidence (model estimate) | Chicot<br>Aquifer<br>DFC | Evangeline<br>Aquifer<br>DFC | Burkeville<br>Unit DFC | Jasper<br>Aquifer<br>DFC | Maximum<br>Subsidence<br>DFC |
|----------------|--------------------------|------------------------------|-------------------------------------|--------------------------|-------------------------------------|--------------------------|------------------------------|------------------------|--------------------------|------------------------------|
| Orange         | 14                       | 16                           | na                                  | na                       | na                                  | 14                       | 16                           | na                     | na                       | ns                           |
| Polk           | 26                       | 10                           | 16                                  | 73                       | na                                  | 26                       | 10                           | 15                     | 73                       | ns                           |
| San Jacinto    | 22                       | 19                           | 20                                  | 109                      | na                                  | 22                       | 19                           | 19                     | 108                      | ns                           |
| Tyler          | 42                       | 36                           | 30                                  | 62                       | na                                  | 42                       | 35                           | 30                     | 62                       | ns                           |
| Walker         | 0                        | 9                            | 4                                   | 42                       | 0.10                                | na                       | 9                            | 4                      | 42                       | 0.04                         |
| Waller         | 39                       | 40                           | 40                                  | 102                      | 4.71                                | 39                       | 39                           | 40                     | 101                      | 4.73                         |
| Washington     | na                       | 1                            | 16                                  | 48                       | na                                  | na                       | 1                            | 16                     | 48                       | ns                           |
| GMA<br>average | 28.7                     | 23.9                         | 18.7                                | 66.7                     | na                                  | 28.3                     | 23.6                         | 18.5                   | 66.2                     | ns                           |

<sup>\*</sup>Desired Future Conditions were not specified for counties located in the subsidence districts

na = not applicable

ns = not specified

DFC = adopted desired future condition

DDN = average model calculated drawdown based on pumping scenario provided by districts in GMA 14

# **APPENDIX D**

DISTRICT RULES: Southeast Texas Groundwater Conservation District District Rules District Rules Adopted November 12, 2020

# SOUTHEAST TEXAS GROUND WATER CONSERVATION DISTRICT

## **DISTRICT RULES**



Effective July1, 2005 as Amended October 9, 2014 November 12, 2020

# SOUTHEAST TEXAS GROUNDWATER CONSERVATION DISTRICT

| TABLE OF CONTENTS:  | PAGE |
|---|------|
| RULE 1 - Definitions and Concepts                           | 1    |
| RULE 2 - Waste  | 6    |
| RULE 3 - Permit and Registration Required                   | 7    |
| RULE 4 - Fees and Reports                                   | 9    |
| RULE 5 - Issuance of Permits                                | 10   |
| RULE 6 – Well Driller License and Completion Standards      | 15   |
| RULE 7 – Requirement of Driller's Log, Casing and Pump Data | 16   |
| RULE 8 - Exception to Spacing Rule - No Longer Applicable   | 16   |
| RULE 9 - Place of Drilling Well                             | 16   |
| RULE 10 - Right to Inspect and Test Wells                   | 16   |
| RULE 11 - Open Wells to be Capped                           | 17   |
| RULE 12 - General Rules of Procedure for Hearing            | 17   |
| RULE 13 - Well Validation                                   | 17   |
| RULE 14 - Transfer of Groundwater Out of the District       | 17   |
| RULE 15 - Enforcement                                       | 21   |
| RULE 16 - Conditional Exemption                             | 21   |

# RULES OF THE SOUTHEAST TEXAS GROUNDWATER CONSERVATION DISTRICT

In accordance with Section 59 of Article 16 of the Texas Constitution and with the Acts of the 78<sup>th</sup> Legislature (2003), S.B. 1888 (the "District Act") and Chapter 36 of the Texas Water Code, Southeast Texas Groundwater Conservation District adopts the following rules as the Rules of the District. Each Rule as set out below has been in effect since the date of adoption and as may be amended.

The Rules, regulations, and modes of procedure contained below are and have been adopted for the purposes of achieving the goals of the District Act and the Management Plan, to prevent waste, and to protect rights of owners of interest in Groundwater while simplifying procedure, avoiding delays, saving expense, and facilitating the administration of the Groundwater laws of the State and the Rules of this District. To the end that these objectives be attained, these Rules shall be so construed.

These Rules may be used as guides in the exercise of discretion, where discretion is vested. However, under no circumstances and in no particular case shall they, or any of them, be construed as a limitation or restriction upon the exercise of any discretion of the Board, where such exists; nor shall they in any event be construed to deprive the Board of an exercise of powers, duties and jurisdiction conferred by law, nor to limit or restrict the amount and character of data or information which may be required for the proper administration of the law. Any reference to the Texas Water Code includes the section referenced and any subsequent amendments.

#### **RULE 1 - DEFINITIONS AND CONCEPTS**

- 1.1 Unless the context indicates a contrary meaning, the words defined below shall have the following meaning in these Rules:
  - (a) "Agriculture" means any of the following activities:
    - (i) cultivating the soil to produce crops for human food, animal feed, or planting seed or for the production of fibers;
    - (ii) the practice of floriculture, viticulture, silviculture, and horticulture, including the cultivation of plants in containers or non-soil media, by a nursery grower;
    - (iii) raising, feeding, or keeping animals for breeding purposes or for the production of food or fiber, leather, pelts, or other tangible products having a commercial value;
    - (iv) planting cover crops, including cover crops cultivated for transplantation, or leaving land idle for the purpose of participating in any governmental program or normal crop or livestock rotation procedure:
    - (v) wildlife management; and
    - (vi) raising or keeping equine animals.
  - (b) "Artesian Well" shall mean an artificial water well in which the water, when properly cased, will rise by natural pressure above the first impervious stratum below the surface of the ground. It is considered a flowing artesian well if the natural pressure is great enough to cause the water to rise to the surface without being pumped.

- (c) "Beneficial use" means:
  - (i) agricultural, gardening, domestic, stock raising, municipal, mining, manufacturing, industrial, commercial, recreational, or pleasure purposes;
  - (ii) exploring for, producing, handling, or treating oil, gas, sulfur, or other minerals; or
  - (iii) any other purposes that is useful and beneficial to the user and approved by the Board.
- (d) The "Board" shall mean the Board of Directors of the Southeast Texas Groundwater Conservation District, consisting of thirteen (13) members.
- (e) "Church" means the land, building, buildings, or other facilities used exclusively for religious purposes and which are exempt from ad valorem taxes.
- (f) "Dewatering Well" shall mean a well used to remove groundwater from a construction site or temporary excavation, or to relieve the hydrostatic uplift on Toledo Bend Dam. The Dewatering well shall not exceed 75 feet in depth unless approved by the District prior to drilling.
- (g) "District" shall mean Southeast Texas Groundwater Conservation District.
- (h) "District Office or Offices" shall mean the location or locations as may be established by resolution of the Board.
- (i) "Domestic Use" means the use of water at a single-family or duplex household to support domestic activities including drinking, washing, and sanitation. Domestic use does not include use for any commercial purpose or at any commercial establishment. Domestic use does not include a use at any commercial establishment with a single-family household.
- (j) "Drilling" includes drilling, equipping, or completing wells or modifying the size of wells or well pumps to change pumpage volume.
- (k) "Drilling Permit" means a permit issued by the District allowing a water well to be drilled.
- (I) "Exempt Well" shall mean any well for which the District is prohibited to require a permit under the District Act, Texas Water Code §36.117 or these District Rules including a well conditionally exempt under Rule 16. Exempt wells include wells used solely for domestic use, agriculture use or for providing water for livestock or poultry, or to provide Groundwater to a Church, or a well utilized by a local emergency management agency (these uses constitute "Exempt Purposes") that is either drilled, completed, or equipped so that it is incapable of producing more than 100,000 gallons per day, and certain wells for hydrocarbon production.

Wells to supply water for a subdivision of land for which plat approval is required by law or regulation are not exempt. For all purposes, an Exempt Well shall be exempt from permitting requirements and production fees but shall not be exempt from registration requirements.

Aquifer Storage and Recovery (ASR) wells shall be exempt unless the recovery well produces more groundwater than authorized by the Texas Commission on Environmental Quality (TCEQ). A permit for additional groundwater from the District will be required.

Any well, excluding a well utilized by a local emergency management agency or hydrocarbon exploration wells as defined in Chapter 36.117 of the Texas Water Code, that is capable of producing more than 100,000 gallons per day, shall be considered Non-Exempt and be required to be permitted as such.

- (m) "Fee or Fees" means the amount required to be paid as established by the Board of Directors.
- (n) "Groundwater" means water percolating below the surface of the earth.
- (o) "Hearing Body" means the Board, any committee of the Board, or a hearing examiner at any hearing held under the authority of the District Act.
- (p) "Hearing Examiner" means a person appointed by the Board pursuant to the District Rules for Hearing to conduct a hearing or other proceeding.
- (q) "Management Plan" means the plan for managing the Groundwater in the District, as it may be amended from time to time, adopted by the Board under Texas Water Code Section 36.1071, et seq.
- (r) "Monitor Well", means any well used for the sampling or measurement of any chemical or physical property of subsurface strata or their contained fluids.
- (s) "Nursery Grower" means a person who grows more than 50 percent of the products that the person either sells or leases, regardless of the variety sold, leased, or grown. For the purpose of this definition, "grow" means the actual cultivation or propagation of the product beyond the mere holding or maintaining of the item prior to sale or lease and typically includes activities associated with the production or multiplying of stock such as the development of new plants from cuttings, grafts, plugs, or seedlings.
- (t) "Operating Permit" means a permit issued by the District for a water well, allowing Groundwater to be withdrawn from a water well for a designated period.
- (u) "Operator" shall mean the person who operates a well.
- (v) "Owner" shall mean and include any person that has the right to produce water from the land either by ownership, contract, lease or easement.
- (w) "Permit" shall mean the written authorization issued by the District to drill or operate a Well or to transfer Groundwater out of the District.
- (x) "Permittee" shall mean the person named in a Permit.
- (y) "Person" shall mean any individual, partnership, firm, or corporation, limited liability company, or other legal entity.
- (z) "Production Fee" shall mean the fee established on the withdrawal of Groundwater as provided in Section 7(e) of the District Act and Texas Water Code Section 36.205(c) and as set in Rule 4 below.
- (aa) "Register, Registering, and Registration" means, as the use may indicate, a well registered in compliance with Rule 3 and 13 and as otherwise provided in these Rules.

- (bb) "Remediation Well" means any well used to produce contaminated water from a subsurface strata pursuant to a plan approved by the Texas Commission on Environmental Quality or other agency with applicable jurisdiction.
- (cc) "Rules" shall mean these Rules of the District and the Hearing Rules and Procedures as they may be supplemented or amended from time to time.
- (dd) "Rules for Hearings" means the "Rules for Hearings" setting out the rules and procedures for hearings and other matters of the District, as the may be supplemented or amended from time to time.
- (ee) "TDLR Rules" means the administrative rules, as may be amended from time to time, by the Texas Department of Licensing and Regulation for water well drillers and pump installers found at 16 Texas Administrative Code Chapter 76:

  (www.license.state.tx.us/wwd/wwdrules.utm)
- (ff) "Test Well" means a well that is drilled to determine subsurface conditions.
- (gg) "Waste" means any one or more of the following:
  - (i) withdrawal of Groundwater at a rate and in an amount that causes or threatens to cause intrusion into a reservoir of water unsuitable for agricultural, gardening, domestic, or stock raising purposes;
  - (ii) the flowing or producing of Groundwater from a well if the water produced is not used for a Beneficial Purpose;
  - (iii) escape of Groundwater from a Groundwater reservoir to any other reservoir or geologic strata not containing Groundwater;
  - (iv) pollution or harmful alteration of Groundwater by saltwater or by other deleterious matter from another stratum or from the surface of the ground;
  - (v) willfully or negligently causing, suffering, or allowing Groundwater to escape into any river, creek, natural watercourse, depression, lake, reservoir, drain, sewer, street, highway, road, or road ditch, or onto any land unless such discharge is authorized by permit, rule, or order issued by the Commission under Chapter 26, Texas Water Code; Groundwater released on well startup or well development in order to improve water quality shall not constitute waste as defined above;
  - (vi) Groundwater pumped for irrigation that escapes as irrigation tailwater onto land other than that of the owner of the well unless permission has been granted by the occupant of the land receiving the discharge; or
  - (vii) for water produced from an artesian well, "waste" has the meaning assigned by Section 11.205, Texas Water Code.
- (hh) "Well" or "Water Well" shall mean and include any artificial excavation constructed for the purpose of exploring for or producing Groundwater.
- (ii) "Well Field" shall mean:
  - (a) two or more wells connected to a common piping or gathering system that are operated by one or more persons or entities for delivery to an end point.

- (b) two or more wells used on the same tract of land for the same purpose that are capable of a combined total of more than 100,000 gallons per day and that are less than 330 feet apart.
- 1.2 Definitions. The definitions contained in Texas Water Code Section 36.001 shall also be included to the extent that they are used in these Rules.
- 1.3 Purpose of Rules. The Rules are the foundation for achieving the goals of the District Act and Management Plan.
- 1.4 Use and Effect of Rules. The District uses these Rules as guides in the exercise of the powers conferred by law and in the accomplishment of the purposes of the District Act and Management Plan.
- 1.5 Amendment of Rules. The Board may amend these Rules or adopt new Rules from time to time in accordance with Texas Water Code Section 36.101. Any such amendment must be approved by a majority of the duly appointed and qualified members of the Board.
- 1.6 Headings and Captions. The section and other headings and captions contained in these Rules are for reference purposes only. They do not affect the meaning or interpretation of these Rules in any way.
- 1.7 Construction. A reference to a title, chapter or section without further identification is a reference to a title, chapter, or section of the Water Code. Construction of words and phrases are governed by the Code Construction Act, Subchapter B, Chapter 311, Texas Government Code.
- 1.8 Method of Service under these Rules.
  - (a) Except as otherwise expressly provided in these Rules, any notice or documents required by these Rules to be served or delivered may be delivered to the recipient or the recipient's authorized representative by First Class U.S. Mail. Service may also be completed by electronic transfer, if the recipient has filed their electronic data address with the District in the form of a facsimile ("fax") number or email address.
  - (b) Service by mail is deemed complete three days after deposit in a post office or other official depository of the United States Postal Service. Service by electronic document transfer is complete upon transfer, except that any transfer occurring after 5:00 p.m. will be deemed complete on the following business day.
  - (c) If the District prepares a newspaper notice that is required by these Rules and the applicant does not cause the notice to be published within 30 days of receipt of the notice from the District, the District may cause the notice to be published and the applicant shall reimburse the District for the cost of publication within 30 days of publication.
  - (d) When these Rules require an applicant to publish notice, the applicant must file a publisher's affidavit with the District certifying the facts that constitute compliance with the requirement. The deadline to file the affidavit is the day of the public meeting for notice of public meeting, two days before a public hearing for notice of a public hearing, and 30 days after the last publication for other published notices. For notice of a public meeting, the applicant must also submit the publisher's affidavit to the General Manager no later than the day of the public meeting. Filing an affidavit certifying facts that constitute compliance with notice requirements creates a rebuttable presumption of compliance with the requirement to publish notice.

- (e) When these Rules require notice to be published according to this subsection, the applicant shall publish notice in a newspaper of the largest general circulation that is published in the county in which the facility is located or proposed to be located.
- (f) When notice by publication or by mail is required by these Rules, the text of the notice must include:
  - (i) the name and address of the District;
  - (ii) the name and address of the applicant and, if different, the location of the facility or activity to be regulated by the permit;
  - (iii) a brief description of the business conducted at the facility or activity described in the application or the draft permit;
  - (iv) for notices of public meetings or hearings, the date, time, and place of the meeting or hearing, and a brief description of the nature and purpose of the meeting or hearing, including the applicable rules and procedures; and
  - (v) the application or permit number.
- (g) When these Rules require mailed notice under this section, the District shall mail notice to:
  - (i) the landowners or well owners named on the application map or supplemental map, or the sheet attached to the application map or supplemental map;
  - (ii) any other person the District may elect to include; and
  - (iii) persons who filed public comment or hearing requests on or before the deadline for filing public comment or hearing requests.
- (h) The applicant shall pay the costs of mailing and publishing all notices.
- 1.9 Severability. If any one or more of the provisions contained in these Rules are for any reason held to be invalid, illegal, or unenforceable in any respect, the invalidity, illegality, or unenforceability may not affect any other Rules or provisions of these Rules, and these Rules must be construed as if such invalid, illegal or unenforceable Rule(s) or provision had never been contained in these Rules.
- 1.10 Burden of Proof. In all matters regarding applications for permits, exceptions, and other matters for which District approval is required, the burden shall be upon the applicant or other persons seeking a permit, exception, or other authority to establish that all conditions, criteria, standards, or prerequisites have been met.

#### **RULE 2 - WASTE**

- 2.1 Groundwater shall not be produced within, or used within or without the District, in such a manner or under such conditions as to constitute waste as defined in Rule 1.1 (gg).
- Any person producing or using Groundwater shall use every possible precaution, in accordance with the most approved methods, to stop and prevent waste of such water.

- 2.3 No person shall pollute or harmfully alter the character of Groundwater of the District by means of salt water or other deleterious matter admitted from other stratum or strata or from the surface of the ground.
- 2.4 No person shall commit waste as that term is defined by Rule 1.1 (gg).

#### **RULE 3 - PERMIT AND REGISTRATION REQUIRED**

- 3.1 No person shall drill, modify, complete, change type of use, plug, abandon, or alter the size of a well within the District without first Registering the well with the District, or making application for a new well even though the well may be exempt from the requirement of a permit under Texas Water Code Section 36.117 or Rule 1.1 (I).
- 3.2 The District staff will review the application for Registration Permitting and make a preliminary determination on whether the well meets the requirements, exclusions, or exemptions.
- 3.3 No permit shall be required for a well incapable of producing more than 25,000 gallon of groundwater a day (17.36 gallons per minute) if the well owner or operator complies with Rule 16 below and submits the following information:
  - (a) Maximum capability of the well as equipped;
  - (b) A statement of acknowledgement by the well owner that the well's capability cannot be altered so that it is capable of more than 25,000 gallons of groundwater a day (17.36 gallons per minute) without first applying to the District for an Operating Permit; and
  - (c) a statement that the well owner will adhere to the District Management Plan, District Rules and Plugging guidelines as established by the District and State of Texas.
- No permit shall be required for the drilling of wells exempt by Texas Water Code §36.117 or Rule 1.1(I).
- 3.5 Exempted Wells shall be registered with the District before drilling. All exempt wells shall be equipped and maintained so as to conform to the District's Rules requiring installation of casing, pipe and fittings to prevent the escape of Groundwater from a Groundwater reservoir to any reservoir not containing Groundwater and to prevent the pollution or harmful alteration of the character of the water in any Groundwater reservoir. Forms for Registrations and applications for permits shall be provided by the District.
- 3.6 Non-exempt well grandfathering into district. *No longer applicable*.
- 3.7 A water well used solely to supply water for a rig that is actively engaged in drilling or exploration operations for an oil or gas well permitted by the Railroad Commission of Texas is exempt from District Fees provided (1) the person holding the Railroad Commission permit is responsible for drilling and operating the water well and (2) the well is located on the same lease with the drilling rig.
- 3.8 A well exempted under provision of Rule 1.1(I) above must either be plugged or be permitted and comply with all Rules within 30 days of the change in well status if:
  - (a) the purpose of the well is no longer solely to supply water for a rig that is actively engaged in drilling or exploration operations for an oil or gas well permitted by the Railroad Commission of Texas;

- (b) the withdrawals are no longer necessary for mining activities or are greater than the amount necessary for mining activities specified in the permit issued by the Railroad Commission of Texas under Chapter 134, Natural Resources Code;
- (c) the water from the well is no longer solely used for an Exempt use;
- (d) the drilling or completion rig is removed from the lease; or
- (e) the exempt well is part of a "Well Field" as defined in Rule 1.1(ii).
- 3.9 All Permits are granted subject to these Rules, Orders of the Board, and the laws of the State of Texas. In addition to any special provisions or other requirements incorporated into the Permit, each Permit is issued subject to the following standard Permit provisions:
  - (a) The acceptance of the Permit constitutes an acknowledgment and agreement that the Permittee will comply with the Rules, Orders of the Board, and the laws of the State of Texas.
  - (b) The Permit confers only the right to operate and its terms may be modified or amended. To protect the Permittee from the illegal use by a new landowner, within 30 days after the date of sale, transfer, lease, assignment or other change in the use or possession of the Permitted Well, the Operating Permit holder must notify the District in writing with the name of the new owner or operator of a Permitted Well. Any person who becomes the owner or operator of a Permitted Well must, within 45 calendar days from the date of the change in ownership or operation, file an application for a permit amendment to effect a transfer of the Permit. Until the District has issued a new Permit, the Permittee remains responsible for compliance with all applicable Rules and laws.
  - (c) The application pursuant to which the Permit has been issued is incorporated in the Permit, and the Permit is granted on the basis of, and contingent upon, the accuracy of the information supplied in that application. A finding that false information has been supplied is grounds for immediate revocation of the Permit.
  - (d) Violation of a Permit's terms, conditions, requirements, or special provisions is punishable by civil penalties as provided by the District Rules and by law.
  - (e) The Permit may also contain provisions relating to the means and methods of transportation of water produced within the District.
- 3.10 Except as provided below, a Permit is not required for a Monitor Well or a Remediation Well. A copy of the Driller's Report must be filed with the District within thirty (30) days. If the use of Monitor Well or Remediation Well is changed to produce non-contaminated water, it then becomes subject to the permitting or registration requirements of these Rules depending upon use and volume.
- 3.11 The General Manager may, without notice or board action, issue a permit to drill a Test Well after an application for it has been submitted and all fees, if any, paid. If the General Manager denies a permit for a test well, then the matter shall be processed as otherwise provided in these rules.

A test well shall be plugged within 60 days from the commencement of drilling unless the permittee has applied for an "Operating Permit". The authorization of a "Test Well" does not constitute a Drilling or Operating Permit nor does it guarantee that an Operating Permit will be granted when applied for.

3.12 Temporary Dewatering wells used for construction or excavation shall not be required to be registered if the well is less than 75 feet in depth. Any temporary Dewatering well shall be closed no less than 30 days after the completion of the construction or excavation project unless approved by the District.

Any permanent Dewatering well, as defined in 1.1(f), shall be exempt from permitting requirements and production fees but shall not be exempt from registration requirements. The owner of permanent Dewatering well shall report to the District annually the total amount of water produced from the well.

#### **RULE 4 - FEES AND REPORTS**

4.1 The Board adopts the following Production Fees:

Recreational Use: \$0.01 per 1,000 gallons

All other Non-Exempt uses: \$0.007 per 1,000 gallons

Permit overage \$0.01 per 1,000 gallons

The Production Fee is payable on water produced on or after January 1, 2005, except the increase in fees for Recreational Use is payable for Groundwater produced after December 31, 2008. Operators of non-exempt wells shall provide payment to the District each quarter. Payment shall be due within ninety (90) days of the last day of March, June, September, and December with their quarterly reports. Operators shall provide monthly production records to document payment amount. The payment shall be accompanied by the report form specified by the District.

If the total amount of water pumped for a non-exempt well exceeds the permitted amount, the fee for the amount that exceeds the permitted annual production rate shall be charged at the District's maximum production fee. The District may also assess penalties for non-compliance with District Rules for failure to comply with the conditions of the permit issued by the District.

- 4.2 Owners of wells subject to the production fees as described above are not required to pay the production fee if the annual amount of groundwater produced from the well is less than 1,500,000 gallons per year. Owners of wells not required to pay the production fees under this provision are required to comply with the reporting requirement and must provide the District monthly production records after the end of each calendar quarter.
- 4.3 In accordance with Section 36.122 of the Texas Water Code, the District adopts a transfer fee of \$0.005 per 1,000 gallons for all water transported out of the District in addition to the Production Fee for water transported out of the District.
- 4.4 Each application for a Permit to drill a well shall be accompanied by the fee or fees as established herein or by resolution of the Board.
- 4.5 Each day that a payment remains unpaid after it is due shall constitute a separate violation of these Rules. The violator shall be subject to a civil penalty as provided in Rule 15, calculated in the District's Penalty Matrix, with a \$50 base penalty.
- An entity holding a permit issued by the Railroad Commission of Texas under Chapter 134, Natural Resources Code, that authorized the drilling of a water well shall report monthly to the District:
  - (a) the total amount of water withdrawn during the month;
  - (b) the quantity of water necessary for mining activities; and
  - (c) the quantity of water withdrawn for other purposes.

4.7 Pursuant to Texas Water Code Section 36.205, the District has set fees for its administrative acts such as filing applications. The schedule of the administrative fees shall be posted on the District's website. The schedule of fees may be changed at any time by the Board of Directors if it determines that such fee or fees are not equal to the cost to the District for performing the administrative function for which the fee is charged.

#### **RULE 5 - ISSUANCE OF PERMITS**

- 5.1 Every person who drills a water well after the effective date of these Rules, other than an Exempt Well, must file an Application for Permit on a form approved by the District. Each permit application must be accompanied by the fee. An Exempt Well must be registered with the District prior to it being drilled.
- 5.2 Drilling Permit Requirement. The well owner, well operator, or any other person acting on behalf of the well owner including, but not limited to, the water well driller, must obtain a drilling permit from the District prior to drilling a new water well other than an exempt well., developing a well field or perforating an existing well.
- 5.3 Operating Permit Requirement. The well owner, well operator, or any other person acting on behalf of the well owner including, but not limited to, the water well driller, must obtain a operating permit from the District prior to drilling a new water well other than an exempt well.
- Permit Applications. Each original application for a water well drilling permit, operating permit, transport permit, and permit amendment requires a separate application and payment of the associated fee. Application forms will be provided by the District and furnished to the applicant upon request.

The application for a Permit shall be in writing and sworn to, and shall include the following:

- (a) the name and mailing address of the applicant and the owner of the land on which the well will be located;
- (b) if the applicant is other than the owner of the property, documentation establishing the applicable authority to construct and operate a well for the proposed use;
- (c) the location of each well and the estimated rate at which water will be withdrawn;
- (d) a statement of the nature and purpose of the proposed use and the amount of water to be used for each purpose;
- (e) a map showing the location of all existing wells within a one quarter (1/4) mile radius of the proposed well or the existing well to be modified if requested by the District;
- (f) a map from the county appraisal District indicating the location of the proposed well or the existing well to be modified, the subject property, and the physical addresses and mailing addresses of any person owning property within a one quarter (1/4) mile radius of the well or wells for which the application is filed;
- (g) notice of any application to the Texas Commission on Environmental Quality to obtain or modify a Certificate of Convenience and Necessity to provide water or wastewater service with water obtained pursuant to the requested permit;

- (h) a declaration that the applicant will comply with the District's Rules and all Groundwater use permits and plans promulgated pursuant to the District's Rules:
- (i) a water conservation plan or a declaration that the applicant will comply with the Management Plan;
- (j) a water well closure plan or a declaration that the applicant will comply with all Rules and/or TDLR Rules for well plugging and capping guidelines and report closure to the District;
- (k) a hydrogeological report addressing the area of influence, draw down, recovery time, and other pertinent information required by the District (see Appendix A "Guidelines for Hydrogeologic Report") shall be required for the following:
  - (i) Requests to drill a well(s) or well field with a daily maximum capacity of more than 250,000 gallons; and
- (I) additional information or documentation that may be requested by the District.
- 5.5 Transfer Permit Requirement. The well owner, well operator, or any other person acting on behalf of the well owner must obtain a transfer permit to transfer Groundwater produced from within the District outside the District's boundaries as provided in Rule 14. A Groundwater transfer permit is not required for transferring Groundwater that is part of a product manufactured in the District, or if the Groundwater is to be used on property that straddles the District boundary line. Water that is bottled, canned, or similarly packaged is not considered to be a product manufactured for this exclusion.
- 5.6 Action on Application.
  - (a) To the extent possible, the District shall issue permits to achieve applicable desired future conditions. In issuing permits, the District shall manage total groundwater production on a long-term basis to achieve an applicable desired future condition and consider:
    - (i). The modeled available groundwater determined by the executive administrator as defined by Texas Water Code Sec. 36.001(25);
    - (ii). The executive administrator's estimate of the current and projected amount of groundwater produced under exemptions granted by District Rules and Section 36.117;
    - (iii). The amount of groundwater authorized under permits previously issued by the District;
    - (iv). A reasonable estimate of the amount of groundwater that is actually produced under permits issued by the District; and,
    - (v). Yearly precipitation.
  - (b) Once the District has received a completed original application for a water well drilling permit, operating permit, a transport permit, or a permit amendment which the General Manager determines to be administratively complete as provided in subsection (c) below, and all associated fees including the costs of giving notice have been paid, the General Manager will issue written notice indicating a date and time for a hearing on the application in accordance with these Rules. The District may schedule as many applications at one hearing as deemed necessary. At least ten (10) days prior to the hearing, written notice will be given

- to any person who, according to the application or the District's records, owns a well within one quarter (1/4) mile of the well that is the subject of the application.
- (c) If the application is for a well that is not capable of producing more than 250,000 gallons of water per day or if the annual permitted amount does not exceed 91,250,000 gallons per year, the General Manager may issue the permit without Board action if:
  - (i) there is no one who is entitled to the notice required under Rule 5.6(b) or if a "waiver of right to hearing" is obtained from all persons entitled to notice. The District shall promulgate the form and content of the waiver to be used; and,
  - (ii) the well will comply with all District Rules including but not limited to those concerning spacing and waste; and,
  - (iii) the General Manager makes an inspection of the proposed well location and verifies that the well complies with all District Rules, the information in the application is correct, and there is no evidence that there is a well within one quarter (1/4) mile of the proposed location; and,
  - (iv) the General Manager signs a written report stating the details of the inspection and all other criteria to document the findings under this subsection.
- (d) If the General Manager determines that an application is not complete, that the information in it is incorrect, or that the proper fees have not been paid, the application will not be considered administratively complete. Within ten (10) days of determining that an application is not administratively complete, the General Manager shall advise the applicant in writing of the deficiencies. If the applicant does not cure the deficiencies within twenty (20) days, the application will be returned to the applicant. Any fees paid will be retained by the District.
- (e) The Board shall also consider the requirements set out in Texas Water Code Section 36.113.

#### 5.7 Permit Preferences.

- (a) The Board shall give preference to applications in the order declared in Section 5.7(b).
- (b) In order to conserve and properly utilize Groundwater in the District, the public welfare requires not only recognition of beneficial uses but also a constructive public policy regarding the preferences between these uses, and it is therefore declared to be the public policy of the District that in granting permits, water preference shall be given to the following uses in the order named:
  - (i) domestic and municipal uses, including water for sustaining human life and the life of domestic animals, it being the public policy of the District and for the benefit of the greatest number of people that in granting permits for Groundwater, the allocation of water for domestic and municipal uses shall be and remain superior to all other purposes;
  - (ii) agricultural uses and industrial uses, which means processes designed to convert materials of a lower order of value into forms having greater usability and commercial value, including the development of power by means other than hydroelectric;
  - (iii) mining and recovery of minerals;

- (iv) recreation and pleasure; and
- (v) other Beneficial Uses.
- 5.8 Drilling Permits. Unless specified otherwise by the Board or these Rules, drilling permits are effective for a term ending one (1) year after the date of issuance.
- 5.9 Transfer Permits. Unless specified otherwise by the Board or these Rules, transfer permits are effective for five (5) years from the date of issuance. Notwithstanding the period specified above, the District may periodically review the amount of water that may be transferred under the permit and may limit the amount.
- 5.10 Operating Permits. Unless specified otherwise by the Board or these Rules, operating permits are effective for five (5) years from the date of issuance. Notwithstanding the period specified above, the District may periodically review the amount of water that may be pumped under the permit and may limit the amount.
- 5.11 Effect of Acceptance of Permit. Acceptance of the permit by the person to whom it is issued constitutes acknowledgment of and agreement to comply with all of the terms, provisions, conditions, limitations, and restrictions thereof.
- 5.12 Reworking and Replacing a Well.
  - (a) An existing well may be reworked or re-equipped in a manner that will not change the permitted well status. A change in the permitted well status will require an operating permit amendment.
  - (b) A permit must be applied for if a party wishes to replace an existing well with a replacement well. An application for a new well to replace an existing permitted well, must be made on the Non-Exempt Permit Application form except for the information required by Rule 5.4(e), (f), and (k).
  - (c) A replacement well must be drilled within 100 feet of the existing well.
  - (d) The location of the well being replaced shall be protected in accordance with the spacing Rules of the District until the replacement well is drilled and tested. The landowner or his/her agent must within 120 days of the issuance of the Drilling Permit declare in writing to the District which one of these two wells will be used. If the landowner does not notify the District of his/her choice within 120 days, then it will be conclusively presumed that the new well is the well to be retained. Immediately after determining which well is retained for production, the other well shall be:
    - (i) properly equipped in such a manner that it cannot produce water; or
    - (ii) closed in accordance with applicable state law and regulations, Section 756.002, Texas Health and Safety Code; or
    - (iii) retained to be used as a backup and operated in the event of an emergency.

A permit to rework, re-equip, re-drill or replace an existing well may be granted by the General Manager without notice or hearing so long as the new well produces groundwater from the same production zone(s) as the existing well and the amount produced is equal to or less than the maximum annual amount provided in the Operating Permit for the existing well.

5.13 Emergency Authorization. An existing retail water utility, as defined in Texas Water Code Chapter 13, the owner of a well used for Agriculture, or the owner of a non-exempt well which has a Permit or Certificate of Registration from the District to operate the well, may apply to the District for emergency authorization to drill and operate a replacement well as set forth below. The authorization does not constitute a Permit as required above and does not relieve the person from applying for and obtaining one. The emergency authorization can be made by the General Manager and any Board officer.

The "emergency" must present an imminent threat to the public health and safety or to an agricultural activity and must be explained to the satisfaction of the District and include any documentation requested by the District.

The owner must submit a completed application within seven (7) days of the emergency authorization. Application must include all applicable fees and comply with provisions of a replacement well as specified in Rule 5.12.

- 5.14 Permit Amendments. From time to time an amendment to an existing permit may be needed. The amendment request is considered minor if it meets the following condition(s):
  - (a) Transfer of ownership without any changes in use;
  - (b) Reductions in use or changing use of a well from non-exempt to exempt;
  - (c) Increases to the gallon per minute rate without an increase to the annual production; and,
  - (d) Increases to the annual permitted amount, not to exceed the greater of: 1) 10% of the current operating permit, or 2) 36,500,000 million gallons annually.

All other amendments are considered major amendments.

The General Manager may grant minor amendments without public notice or hearing. If two or more minor amendment requests are made for the same permitted well within a three year period, the General Manager will place the amendment request on the next available agenda for consideration by the Board (unless the request is for a reduction in permitted capacities).

Major amendments must be placed on the next available agenda for consideration by the Board. In the event that the requested amendment is in excess of an additional 250,000 gallons per day or 175 gallons per minute, the board may at its discretion require a hydrogeologic report be provided.

- 5.15 Involuntary Amendment or Revocation. In accordance with the District's Rules for Hearing, after notice to the permit holder, the District may amend or revoke an operating permit if there is evidence of any one or more of the following:
  - (a) violation of the permit, District Rules, or Chapter 36 of the Texas Water Code;
  - (b) a change in the permit to prevent waste and achieve water conservation, minimize as far as practicable the drawdown of the water table or reduction of artesian pressure, lessen interference between wells. or control and prevent subsidence:
  - (c) failure to pay water use production fees; or
  - (e) other actions that the Board determines to be detrimental to the groundwater resources within the District.

- 5.16 Automatic Renewal. A permit subject to automatic renewal as defined in Section 36.1145 of the Texas Water Code will be issued upon receipt of a completed permit renewal application form. The General Manager will not approve a permit renewal if the applicant:
  - (a) is delinquent in paying fees required by the District;
  - (b) has failed to file quarterly reports;
  - (c) is the subject to a pending enforcement action for a substantive violation of a permit, order, or rule that has not been settled by agreement with the District or a final adjudication;
  - (d) has not paid a civil penalty or has otherwise failed to comply with an order resulting from a final adjudication of a violation of a district permit, order, or rule.

If a permit is not renewed or the permit term expires, a new permit application and applicable fees may be required prior to renewing a previously issued permit.

#### **RULE 6 - WELL DRILLER LICENSE AND COMPLETION STANDARDS**

6.1 License and Completion Requirements:

Any person drilling, modifying, completing, changing type of use, plugging, or alter the size of a well within the District shall comply with all standards and requirements in 16 Texas Administrative Code, Chapter 76 including, but not limited to:

- (a) must be a licensed water well driller except for drilling a water well on property owned by the person operating the equipment;
- (b) meet all requirements related to spacing of the well with regards to property lines and sources of potential contamination;
- (c) meet all requirements pertaining to the proper sealing of annular space(s); and,
- (d) meet all requirements pertaining to the surface completion of the well, including the surface slab or protective sleeve, to assure the safety of the well;
- 6.2 License and Completion Requirements for Landowners Drilling Their Own Water Well:

A landowner may drill, modify, complete, plug or alter the size of a well located on their own property without being a licensed water well driller or pump installer only if the landowner complies with the Rules of the District. Any landowner drilling, modifying, completing, changing type of use, plugging, or alter the size of a well within the District shall comply with all well completion standards in 16 Texas Administrative Code Section 76.100 – 76.104, including but not limited to:

- (a) meet all requirements related to spacing of the well with regards to property lines and sources of potential contamination;
- (b) meet all requirements pertaining to the proper sealing of annular space(s); and,
- (c) meet all requirements pertaining to the surface completion of the well, including the surface slab or protective sleeve, to assure the safety of the well;

- In the interest of protecting life and for the purpose of preventing waste, preventing overlapping cones of depression resulting from production rates, and preventing confiscation of property, the Board reserves the right to limit the number of wells on a tract of land or require a greater minimum distance between wells.
- In the event an artesian flowing water well is drilled, as defined in Rule 1.1(b), the water well driller must, within 10 days of completion of the well, notify the District of the well. Additionally, the well driller must include on the State Well Report an accurate gallon per minute flow rate of the well.
  - Per Section 11.205 of the Texas Water Code, "Unless the water from an artesian well is used for a purpose and in a manner in which it may be lawfully used on the owner's land, it is waste and unlawful to willfully cause or knowingly permit the water to run off the owners land or to percolate through the stratum above which the water is found" and will be considered a violation of these rules.
- 6.5 Change in Use of Well Any well existing at the date of enactment of this Rule must comply with the provisions of this Rule if, after the date of enactment of this Rule, the ultimate use of the water produced from the well is changed in whole or in part, such that the water produced from the well annually is increased. Ultimate use of the water shall be defined as domestic, municipal, industrial, agricultural, or irrigation use.

#### RULE 7 - REQUIREMENT OF DRILLERS LOG, CASING AND PUMP DATA

- 7.1 Complete records shall be kept and reports thereof made to the District concerning the drilling, maximum production potential, equipping and completion of all wells drilled whether an Exempt Well or non-exempt. Such records shall include an accurate driller's log, any electric log which shall have been made, and such additional data concerning the description of the well, its potential, hereinafter referred to as "maximum rate of production" and its actual equipment and rate of discharge permitted by said equipment as may be required by the Board. Such records shall be filed with the District within 60 days after completion of the well.
- 7.2 The well driller shall deliver either in person, by fax, email, or by first-class mail, a photocopy of the State Well Report or Plugging Report to the District within 60 days from the completion or cessation of drilling, deepening, or otherwise altering a well.
- 7.3 No person shall produce water from any well drilled and equipped within the District after the effective date of these Rules without first providing the District a completed registration form for any exempt well, or having an Operating Permit for a non-exempt well.

#### RULE 8 - EXCEPTION TO SPACING RULE - No longer applicable

#### **RULE 9 - PLACE OF DRILLING WELL**

After an application for a well permit has been granted or a Registration filed, the well, if drilled, must be drilled within fifty (50) feet of the location specified in the permit so long as that location does not violate any spacing requirements in these Rules. If the well should be commenced or drilled at a different location, the drilling or operation of such well may be enjoined by the Board pursuant to Chapter 36, Texas Water Code, as amended. The District shall have the right to confirm reported distances and inspect the wells or well locations.

#### **RULE 10 - RIGHT TO INSPECT AND TEST WELLS**

10.1 The District, directors, engineers, attorneys, agents, operators, and employees of the District may go on any land to inspect, make surveys, or perform tests to determine the condition, value, and usability

- of the property, with reference to the proposed location of works, improvements, plants, facilities, equipment, or appliances. The cost of restoration shall be borne by the District.
- The District shall have the right to install or to require the installation of necessary metering equipment in order to determine well production capacity and monthly production rates.
- 10.3 The District employees and agents are entitled to enter any public or private property within the boundaries of the District or adjacent to any property owned by the District at any reasonable time for the purpose of inspecting and investigating conditions relating to the quality of water in the state or the compliance with any rule, regulation, permit, or other order of the District. District employees or agents acting under this authority who enter private property shall observe the establishment's rules and regulations concerning safety, internal security, and fire protection and shall notify any occupant or management of their presence and shall exhibit proper credentials.

#### **RULE 11 - OPEN WELLS TO BE CAPPED**

11.1 In accordance with sections 1901.255 and 1901.256 of the Texas Occupations Code and 16 Texas Administrative Code Section 104, every owner or operator of any land within the District upon which is located any open, uncovered, abandoned, or deteriorated well is, and shall be, required to plug or cap the same permanently with a covering capable of sustaining weight of not less than four hundred (400) pounds, except when said well is in actual use by the owner or operator thereof; and no such owner or operator shall permit or allow any open or uncovered well to exist in violation of this requirement.

Officers, agents and employees of the District are authorized to serve or cause to be served written notice upon any owner or operator of a well in violation of this Rule, thereby requesting such owner and/or operator to close or cap such well permanently with a covering in compliance herewith. In the event any owner or operator fails to comply with this Rule, all expenditures thereby incurred shall constitute a lien upon the land where such well is located, provided, however, no such lien shall exceed the actual cost for any single closing. Any officer, agent, or employee of the District is authorized to perfect said lien by the filing of the affidavit authorized by Section 36.118 of the Texas Water Code. All of the powers and authority granted in such section are hereby adopted by the District, and its officers, agents, and employees are hereby bestowed with all of such powers and authority.

11.2 An artesian flowing well, as defined in Rule 1.1(b), utilized in hydrocarbon exploration shall be plugged within 30 days of the completion of the oil or gas well.

#### **RULE 12 - GENERAL RULES OF PROCEDURE FOR HEARING**

All hearings whether conducted by the Board or before a Hearings Examiner shall be conducted in accordance with the Hearing Rules and Procedures as adopted by the Board and as they may be amended from time to time.

RULE 13 – WELL VALIDATION– No Longer Applicable.

#### **RULE 14 - TRANSFER OF GROUNDWATER OUT OF THE DISTRICT**

14.1 Purpose. In recognition of the fact that the transfer of Groundwater resources from the District for use outside of the District impacts residents and property owners of the District differently than use within the District, and in order to manage and conserve Groundwater resources within the District and provide reasonable protection of the public health and welfare of residents and property owners

- of the District, a ground water transfer permit is required to produce Groundwater from within the District's boundaries and to transfer such Groundwater for use outside the District.
- 14.2 Scope. A Groundwater transfer permit is required for production of any water from a well within the District, all or part of which is regularly transported for use outside the District. A Groundwater transfer permit shall be obtained prior to commencing construction of wells or other facilities utilized to transfer Groundwater from the District. Water wells to be used for the transfer of water outside of the District shall be subject to all other requirements of the District.
- 14.3 Exceptions. A Groundwater transfer permit is not required for transfers of Groundwater from the District in the following cases:
  - (a) Transfers of Groundwater from the District that were occurring on or before the effective date of these Rules to the extent the well or wells used to produce or transfer Groundwater from the District are some that were existing or permitted by the District on or before said date.
  - (b) Transfers of Groundwater from the District which are incidental to beneficial use within the District.
- 14.4 Application. An application for Groundwater transfer permit shall be filed in the District office by the owner of the Groundwater rights or owner or operator of the production facilities. The following information shall be provided:
  - (a) the name and mailing address of the applicant and the owner of the land on which the well is or will be located;
  - (b) if the applicant is other than the owner of the property, documentation establishing the applicable authority to construct and operate a well for the proposed use;
  - (c) the location of each well and the estimated rate at which water will be withdrawn;
  - (d) a statement of the nature and purpose of the proposed use, the amount of water to be used for each purpose, the place of use, and the purposes of use in the proposed receiving area for which water is intended;
  - (e) a map showing the location of all existing wells within a one-half (1/2) mile radius of the proposed well or the existing well to be modified if requested by the District;
  - (f) a map from the county appraisal District indicating the location of the proposed well or the existing well to be modified, the subject property, and the physical addresses and mailing addresses of any person owning property within a one-half (1/2) mile radius of the well or wells for which the application is filed;
  - (g) notice of any application to the Texas Commission on Environmental Quality to obtain or modify a Certificate of Convenience and Necessity to provide water or wastewater service with water obtained pursuant to the requested permit;
  - (h) a declaration that the applicant will comply with the District's Rules and all Groundwater use permits and plans promulgated pursuant to the District's Rules;
  - (i) a water conservation plan;
  - (j) a water well closure plan or a declaration that the applicant will comply with all Rules and/or TDLR Rules for well plugging and capping guidelines and report closure to the District;

- (k) a hydrogeological report addressing the area of influence, draw down, recovery time, and other pertinent information required by the District shall be required for the following:
  - (i) Requests to drill a well(s) or well field with a daily maximum capacity of more than 250,000 gallons; and
  - (ii) requests to modify to increase production or production capacity of a Public Water Supply, Municipal, Commercial, Industrial, Agricultural or Irrigation well with an outside casing diameter greater than 6 5/8 inches.

The well must be equipped (or tested at a rate equal to or greater than the rate necessary) for its ultimate planned use and the hydrogeologic report must address the impacts of that use. The report must include hydrogeologic information addressing and specifically related to the proposed water pumpage levels at the proposed pumpage site intended for the proposed well or for the proposed transporting of water outside the District. Applicants may not rely solely on reports previously filed with or prepared by the District.

- (I) a declaration that the applicant will comply with the District's management plan;
- (m) a drought contingency plan;
- (n) data showing the availability of water in the District and in the proposed receiving area during the period for which water supply is requested;
- (o) alternate sources of supply that might be utilized by the applicant, and the feasibility and the practicability of utilizing such supplies;
- (p) the projected effect of the proposed transfer on aquifer conditions, depletion, subsidence, or existing permit holders or other Groundwater users within the District;
- (q) the indirect costs and economic and social impacts associated with the proposed transfer of water from the District;
- (r) proposed plan of the applicant to mitigate adverse hydrogeologic, social or economic impacts of the proposed transfer of water from the District:
- (s) how the proposed transfer is addressed in the approved regional water plan and certified District management plan;
- (t) the time schedule for construction and/or operation of the well;
- (u) construction and operation plans for the proposed facility, including, but not limited to:
  - (i) a technical description of the proposed well(s) and production facility, including depth of the well, the casing diameter, type and setting, the perforated interval, and the size of pump:
  - (ii) a technical description of the facilities to be used for transportation of water.
- (v) if the water is to be used by someone other than the applicant, a signed contract between the applicant and the user or users; and
- (w) additional information or documentation that may be requested by the District.

- 14.5 Application Processing Fee. An application processing fee, sufficient to cover all reasonable and necessary costs to the District of processing the application, will be charged. The application must be accompanied by the Fee. If the Fee is determined by the General Manager or the Board to be insufficient to cover anticipated costs of processing the application, the applicant may be required to post a deposit in an amount determined by the General Manager or the Board's representative to be sufficient to cover anticipated processing costs. As costs are incurred by the District in processing the application, those costs may be reimbursed from funds deposited by the applicant. The applicant shall be provided a monthly accounting of billings against the application processing deposit. Any funds remaining on deposit after the conclusion of application processing shall be returned to the applicant. If initially deposited funds are determined by the General Manager to be insufficient to cover costs incurred by the District in processing the application, an additional deposit may be required. If the applicant fails to deposit funds as required by the District, the application may be dismissed.
- 14.6 Notice. Within 30 days following a determination by the District that the application is complete, notice of the application shall be mailed by the applicant to all property owners within one-half (1/2) mile of the property upon which the well(s) will be located and published in a newspaper of general circulation within the District. The District will provide the notice to the applicant for mailing and publication. Notice shall include at least the following information:
  - (a) the name and address of the applicant;
  - (b) the date the application was filed;
  - (c) the time and place of the hearing;
  - (d) the location of the proposed well(s) from which water to be transported is to be produced;
  - (e) a description of the production facility; and
  - (f) a brief summary of the information in the application.
- 14.7 Hearing. If requested by the applicant, any affected person opposed to the application having a justifiable interest, or the General Manager, a contested case public hearing shall be conducted in accordance with provisions of the Texas Administrative Procedure Act, Texas Gov't Code 2000.01, et seq. If not requested by any party, the public hearing on the application may be conducted by the Board at a regular or special meeting.

#### 14.8 Permit.

- (a) The permit to transfer Groundwater out of the District may be issued as a consolidated permit authorizing drilling, production, and transfer of water from the District. Whether issued as a consolidated permit or separately, the requirements for a permit to transfer Groundwater out of the District are cumulative with all other permits or other requirements of the District.
- (b) In determining whether to issue a permit to transfer Groundwater out of the District, the Board shall consider, in addition to all other factors applicable to issuance of a permit from the District, the following:
  - (i) the availability of water in the District and in the proposed receiving area during the period for which the water supply is requested;
  - (ii) the availability of feasible and practicable alternative supplies to the applicant;

- (iii) the amount and purposes of use for which water is needed in the proposed receiving area;
- (iv) the projected effect of the proposed transfer on aquifer conditions, depletion, subsidence, or effects on existing permit holders or other Groundwater users within the District:
- (v) the indirect cost and economic and social impacts associated with the proposed receiving area;
- (vi) the approved regional water plan and certified District management plan;
- (vii) other facts and considerations necessary by the Board for protection of the public health and welfare, and conservation and management of natural resources in the District; and
- (viii) the preferences set out in Rule 5.7.
- (c) If it determines to issue a permit to transfer Groundwater out of the District, the Board may limit the permit as warranted by consideration of those factors identified above. In addition to conditions identified by Texas Water Code Section 36.1131, the permit to transfer water out of the District shall specify:
  - (i) the amount of water that may be transferred out of the District;
  - (ii) the period for which the water may be transferred;
  - (iii) any monitoring or reporting requirements determined to be appropriate;
  - (iv) such other terms and provisions with reference to the drilling, equipping, completion, or alterations of wells or pumps that may be necessary to conserve the Groundwater, prevent waste, minimize as far as practicable the drawdown of the water table or the reduction of artesian pressure, lessen interference between wells, or control and prevent subsidence; and,
  - (v) that it may be cancelled if the required production and transfer fees are not paid when due.

#### **RULE 15 - ENFORCEMENT**

In accordance with the Texas Water Code, 36.102, the District may enforce Chapter 36 of the Texas Water Code and its Rules by injunction, mandatory injunction or other appropriate remedy in a court of competent jurisdiction. The Board adopts civil penalties for breach of Chapter 36 of the Texas Water Code and any Rule of the District. Civil penalties shall not exceed \$10,000 per day per violation, and each day of a continuing violation shall constitute a separate violation of the Rules.

#### **RULE 16 - CONDITIONAL EXEMPTION**

An owner of a well may claim an exemption for a well used solely for an Exempt Purpose, as defined by Rule 1.1(I) regardless of the capacity on a conditional basis by filing a "Conditional Exemption Affidavit" with the District. The Board shall promulgate the form and content of the Affidavit. The

District may require a well owner to supply any additional information it determines is necessary for verifying and monitoring the exemption claim.

The District may revoke any Conditional Exemption if it determines that the information in the Affidavit is materially incorrect or that the water from the well is not being used solely for Exempt Purposes. Prior to revoking a Conditional Exemption, the Board shall give the well owner written notice of its intention to revoke with the reason or reasons for doing so and the well owner shall have 20 days to provide the District with evidence to establish entitlement to the exemption.

**End of District Rules** 

# APPENDIX "A"

# **GUIDELINES FOR HYDROGEOLOGICE REPORT**

## **Guidelines for Hydrogeologic Reports**

#### 1.0 INTRODUCTION

Under Rule 5.4(k) and 14.4(k), the Southeast Texas Groundwater Conservation District requires the submittal of a hydrogeologic report for non-exempt wells or well fields with a daily maximum capacity of more than 250,000 gallons. These reports must include hydrogeologic information addressing, and specifically related to, the impacts of the proposed well (e.g. area of influence, drawdown, recovery time, subsidence).

This guideline document is intended to set standards and expectations for the investigations and reports. The planning and implementation of investigations should be coordinated with the Southeast Texas Groundwater Conservation District (SETGCD) to insure acceptability. SETGCD may exercise discretion in the application of the guidelines on an individual and site-specific basis in order to allow a practicable application of the guidelines while insuring a result yielding the information needed.

Hydrogeologic reports submitted with applications for the use of groundwater or applications for the increased use of groundwater must meet the standards set forth in these guidelines. Hydrogeologic reports must be sealed by a Professional Geoscientist (P.G.) or Professional Engineer (P.E.) licensed to practice in the State of Texas.

#### 2.0 REPORT

The report is intended to evaluate the impacts of pumping using existing data and the existing regional groundwater flow model of the area for the aquifer in which the well is to be completed.

#### 2.1 HYDROGEOLOGIC SETTING

The report shall give a description of the hydrogeologic setting that includes descriptions of:

- The surface geology
- The depth interval of the proposed water bearing zone
- The anticipated thickness of the water bearing zone(s)
- A statement of whether the water bearing zone is anticipated to be in unconfined or confined condition
- A description of any existing wells, hydrologic features, or geologic features located within ½ mile of the proposed well site.

In addition, if the proposed well is to be completed in the Gulf Coast Aquifer, the regional clay thickness used by the USGS in the development of the Houston Area Groundwater Model (HAGM) shall be used to estimate the clay thickness and clay percentage of the proposed well site.

#### 2.2 PROPOSED WELL CONSTRUCTION DIAGRAM

A diagram of well completion details must be included that shows, at a minimum, the well depth, borehole and casing diameter, depth interval of well screen, and gravel pack design.

#### 2.3 SIMULATION OF PROPOSED PUMPING

The report shall include the results of a simulation using the Groundwater Availability Model for the area that adds the proposed well to the then most recent model run that was used to establish the desired future condition. Results of the simulation must include:

- A drawdown hydrograph of the cell or cells in which pumping is proposed, including a comparison with the desired future condition drawdown of the subject cell or cells
- A time series graph that compares maximum subsidence under the DFC condition and the

maximum subsidence with the additional proposed pumping in the immediate area of the pumping.

- A county-aquifer level water budget that includes a comparison with the water budget of the desired future condition simulation.
- Maps of drawdown and maximum subsidence

### Hearing Notice Posting at:

District Office
District Website
Secretary of State Website
Jasper County Clerk
Newton County Clerk
Hardin County Clerk
Tyler County Clerk

Published in:
Beaumont Enterprise
Newton County News
Silsbee Bee
Tyler County Booster
Jasper Newsboy

**NOTICE** is given that the Southeast Texas Groundwater Conservation District ("District") will hold a Public Hearing on Thursday April 14, 2022 at 9:45 AM, at the Jasper County Courthouse Annex Building, Emergency Operations Center (2<sup>nd</sup> floor), at 271 East Lamar, Jasper, Texas 75951. The District proposes to **re-adopt its Management Plan** for the District which is comprised of Jasper, Newton, Hardin, and Tyler Counties. The public hearing will be held to receive public comment.

The proposed Management Plan can be reviewed at the District Office at 271 East Lamar, suite 202, Jasper Texas 75951; or on the District's website at https://setgcd.org/rules/. Further information can also be obtained by contacting the District at P.O. Box 1407, Jasper, Texas 75951; phone number (409) 383-1577.

**NOTICE** is given that the Southeast Texas Groundwater Conservation District ("District") will hold a Public Hearing on Thursday April 14, 2022 at 9:45 AM (immediately following the public hearing regarding re-adoption of the District's Management Plan), at the Jasper County Courthouse Annex Building, Emergency Operations Center (2<sup>nd</sup> floor), at 271 East Lamar, Jasper, Texas 75951 as required by Chapter 36 of the Texas Water Code. The public hearing will be held to take public comments on **proposed changes to the District Rules and Hearing Rules**.

The proposed District Rules and Rules for Hearing can be reviewed at the District Office at 271 East Lamar, suite 202, Jasper Texas 75951; or on the District's website at <a href="https://setgcd.org/rules/">https://setgcd.org/rules/</a>. Further information can also be obtained by contacting the District at P.O. Box 1407, Jasper, Texas 75951; phone number (409) 383-1577.

Posted On: <u>3/21/2022 – 3/18/2022</u> at: <u>6:50 am</u>
At Office / On Website
By:

Title: General Manager

**NOTICE** is given that the Southeast Texas Groundwater Conservation District ("District") will hold a Public Hearing on Thursday April 14, 2022 at 9:45 AM, at the Jasper County Courthouse Annex Building, Emergency Operations Center (2<sup>nd</sup> floor), at 271 East Lamar, Jasper, Texas 75951. The District proposes to **re-adopt its Management Plan** for the District which is comprised of Jasper, Newton, Hardin, and Tyler Counties. The public hearing will be held to receive public comment.

The proposed Management Plan can be reviewed at the District Office at 271 East Lamar, suite 202, Jasper Texas 75951; or on the District's website at https://setgcd.org/rules/. Further information can also be obtained by contacting the District at P.O. Box 1407, Jasper, Texas 75951; phone number (409) 383-1577.

**NOTICE** is given that the Southeast Texas Groundwater Conservation District ("District") will hold a Public Hearing on Thursday April 14, 2022 at 9:45 AM (immediately following the public hearing regarding re-adoption of the District's Management Plan), at the Jasper County Courthouse Annex Building, Emergency Operations Center (2<sup>nd</sup> floor), at 271 East Lamar, Jasper, Texas 75951 as required by Chapter 36 of the Texas Water Code. The public hearing will be held to take public comments on **proposed changes to the District Rules and Hearing Rules**.

The proposed District Rules and Rules for Hearing can be reviewed at the District Office at 271 East Lamar, suite 202, Jasper Texas 75951; or on the District's website at <a href="https://setgcd.org/rules/">https://setgcd.org/rules/</a>. Further information can also be obtained by contacting the District at P.O. Box 1407, Jasper, Texas 75951; phone number (409) 383-1577.

DEBBIE NEWMAN, COUNTY CLERK JASPER COUNTY, TEXAS

FILED MAR 21 2022

DEPLITY

# 7889

### NOTICE OF PUBLIC HEARINGS SOUTHEAST TEXAS GROUNDWATER CONSERVATION DISTRICT

**NOTICE** is given that the Southeast Texas Groundwater Conservation District ("District") will hold a Public Hearing on Thursday April 14, 2022 at 9:45 AM, at the Jasper County Courthouse Annex Building, Emergency Operations Center (2<sup>nd</sup> floor), at 271 East Lamar, Jasper, Texas 75951. The District proposes to **re-adopt its Management Plan** for the District which is comprised of Jasper, Newton, Hardin, and Tyler Counties. The public hearing will be held to receive public comment.

The proposed Management Plan can be reviewed at the District Office at 271 East Lamar, suite 202, Jasper Texas 75951; or on the District's website at https://setgcd.org/rules/. Further information can also be obtained by contacting the District at P.O. Box 1407, Jasper, Texas 75951; phone number (409) 383-1577.

**NOTICE** is given that the Southeast Texas Groundwater Conservation District ("District") will hold a Public Hearing on Thursday April 14, 2022 at 9:45 AM (immediately following the public hearing regarding re-adoption of the District's Management Plan), at the Jasper County Courthouse Annex Building, Emergency Operations Center (2<sup>nd</sup> floor), at 271 East Lamar, Jasper, Texas 75951 as required by Chapter 36 of the Texas Water Code. The public hearing will be held to take public comments on **proposed changes to the District Rules and Hearing Rules**.

The proposed District Rules and Rules for Hearing can be reviewed at the District Office at 271 East Lamar, suite 202, Jasper Texas 75951; or on the District's website at <a href="https://setgcd.org/rules/">https://setgcd.org/rules/</a>. Further information can also be obtained by contacting the District at P.O. Box 1407, Jasper, Texas 75951; phone number (409) 383-1577.

MAR 18 2022

TIME // OU F)

BY: SANDRAK DURKWORTH, COUNTY CLERK

**NOTICE** is given that the Southeast Texas Groundwater Conservation District ("District") will hold a Public Hearing on Thursday April 14, 2022 at 9:45 AM, at the Jasper County Courthouse Annex Building, Emergency Operations Center (2<sup>nd</sup> floor), at 271 East Lamar, Jasper, Texas 75951. The District proposes to **re-adopt its Management Plan** for the District which is comprised of Jasper, Newton, Hardin, and Tyler Counties. The public hearing will be held to receive public comment.

The proposed Management Plan can be reviewed at the District Office at 271 East Lamar, suite 202, Jasper Texas 75951; or on the District's website at https://setgcd.org/rules/. Further information can also be obtained by contacting the District at P.O. Box 1407, Jasper, Texas 75951; phone number (409) 383-1577.

**NOTICE** is given that the Southeast Texas Groundwater Conservation District ("District") will hold a Public Hearing on Thursday April 14, 2022 at 9:45 AM (immediately following the public hearing regarding re-adoption of the District's Management Plan), at the Jasper County Courthouse Annex Building, Emergency Operations Center (2<sup>nd</sup> floor), at 271 East Lamar, Jasper, Texas 75951 as required by Chapter 36 of the Texas Water Code. The public hearing will be held to take public comments on **proposed changes to the District Rules and Hearing Rules**.

The proposed District Rules and Rules for Hearing can be reviewed at the District Office at 271 East Lamar, suite 202, Jasper Texas 75951; or on the District's website at <a href="https://setgcd.org/rules/">https://setgcd.org/rules/</a>. Further information can also be obtained by contacting the District at P.O. Box 1407, Jasper, Texas 75951; phone number (409) 383-1577.



**NOTICE** is given that the Southeast Texas Groundwater Conservation District ("District") will hold a Public Hearing on Thursday April 14, 2022 at 9:45 AM, at the Jasper County Courthouse Annex Building, Emergency Operations Center (2<sup>nd</sup> floor), at 271 East Lamar, Jasper, Texas 75951. The District proposes to **re-adopt its Management Plan** for the District which is comprised of Jasper, Newton, Hardin, and Tyler Counties. The public hearing will be held to receive public comment.

The proposed Management Plan can be reviewed at the District Office at 271 East Lamar, suite 202, Jasper Texas 75951; or on the District's website at https://setgcd.org/rules/. Further information can also be obtained by contacting the District at P.O. Box 1407, Jasper, Texas 75951; phone number (409) 383-1577.

**NOTICE** is given that the Southeast Texas Groundwater Conservation District ("District") will hold a Public Hearing on Thursday April 14, 2022 at 9:45 AM (immediately following the public hearing regarding re-adoption of the District's Management Plan), at the Jasper County Courthouse Annex Building, Emergency Operations Center (2<sup>nd</sup> floor), at 271 East Lamar, Jasper, Texas 75951 as required by Chapter 36 of the Texas Water Code. The public hearing will be held to take public comments on **proposed changes to the District Rules and Hearing Rules**.

The proposed District Rules and Rules for Hearing can be reviewed at the District Office at 271 East Lamar, suite 202, Jasper Texas 75951; or on the District's website at <a href="https://setgcd.org/rules/">https://setgcd.org/rules/</a>. Further information can also be obtained by contacting the District at P.O. Box 1407, Jasper, Texas 75951; phone number (409) 383-1577.

NO.\_\_\_\_TIME\_10:45am

MAR 22 2022

DOMECE GREGORY, COUNTY CLERK

RV STEPHONORY

RV STE



**NOTICE** is given that the Southeast Texas Groundwater Conservation District ("District") will hold a Public Hearing on Thursday April 14, 2022 at 9:45 AM, at the Jasper County Courthouse Annex Building, Emergency Operations Center (2<sup>nd</sup> floor), at 271 East Lamar, Jasper, Texas 75951. The District proposes to **re-adopt its Management Plan** for the District which is comprised of Jasper, Newton, Hardin, and Tyler Counties. The public hearing will be held to receive public comment.

The proposed Management Plan can be reviewed at the District Office at 271 East Lamar, suite 202, Jasper Texas 75951; or on the District's website at https://setgcd.org/rules/. Further information can also be obtained by contacting the District at P.O. Box 1407, Jasper, Texas 75951; phone number (409) 383-1577.

**NOTICE** is given that the Southeast Texas Groundwater Conservation District ("District") will hold a Public Hearing on Thursday April 14, 2022 at 9:45 AM (immediately following the public hearing regarding readoption of the District's Management Plan), at the Jasper County Courthouse Annex Building, Emergency Operations Center (2<sup>nd</sup> floor), at 271 East Lamar, Jasper, Texas 75951 as required by Chapter 36 of the Texas Water Code. The public hearing will be held to take public comments on **proposed changes to the District Rules and Hearing Rules**.

The proposed District Rules and Rules for Hearing can be reviewed at the District Office at 271 East Lamar, suite 202, Jasper Texas 75951; or on the District's website at <a href="https://setgcd.org/rules/">https://setgcd.org/rules/</a>. Further information can also be obtained by contacting the District at P.O. Box 1407, Jasper, Texas 75951; phone number (409) 383-1577.



Log Off John M. Martin

### **Open Meeting Submission**

TRD:

2022001633

**Date Posted:** 

03/18/2022

Status:

Accepted

Agency Id:

1416

Date of

03/18/2022

Submission: **Agency Name:** 

Southeast Texas Groundwater Conservation District

Board:

Southeast Texas Groundwater Conservation District

Committee:

**Public Hearings** 

Date of

04/14/2022

Meeting:

Time of

09:45 AM (##:## AM Local Time)

Meeting:

Street

271 E. Lamar, Suite 202 Emergency Operations Center

Location:

City:

Jasper TX

State: Liaison Name:

John M. Martin

Liaison Id:

3

Additional

Information

John Martin

Obtained

(409) 383-1577

From:

NOTICE is given that the Southeast Texas Groundwater Conservation District ("District" ) will hold a Public Hearing on Thursday April 14, 2022 at 9:45 AM, at the Jasper County Courthouse Annex Building, Emergency Operations Center (2nd floor), at 271 East Lamar, Jasper, Texas 75951. The District proposes to re-adopt its Management Plan for the District which is comprised of Jasper, Newton, Hardin, and Tyler Counties. The public hearing will be held to receive public comment.

Agenda:

The proposed Management Plan can be reviewed at the District Office at 271 East Lamar, suite 202, Jasper Texas 75951; or on the District's website at https://setgcd.org/rules/. Further information can also be obtained by contacting the District at P.O. Box 1407,

Jasper, Texas 75951; phone number (409) 383-1577.

NOTICE is given that the Southeast Texas Groundwater Conservation District ("District") will hold a Public Hearing on Thursday April 14, 2022 at 9:45 AM (immediately following the public hearing regarding re-adoption of the District's Management Plan), at the Jasper County Courthouse Annex Building, Emergency Operations Center (2nd floor), at 271 East Lamar, Jasper, Texas 75951 as required by Chapter 36 of the Texas Water Code. The public hearing will be held to take public comments on proposed changes to the District Rules and Hearing Rules.

The proposed District Rules and Rules for Hearing can be reviewed at the District Office at 271 East Lamar, suite 202, Jasper Texas 75951; or on the District's website at https://setgcd.org/rules/. Further information can also be obtained by contacting the District at P.O. Box 1407, Jasper, Texas 75951; phone number (409) 383-1577.

**New Submission** 

HOME TEXAS REGISTER

TEXAS ADMINISTRATIVE CODE

**OPEN MEETINGS** 

### John Martin

From:

TexReg@sos.texas.gov

Sent:

Friday, March 18, 2022 10:13 AM

To:

John Martin

Subject:

S.O.S. Acknowledgment of Receipt

Acknowledgment of Receipt

Agency: Southeast Texas Groundwater Conservation District

Liaison: John M. Martin

The Office of the Secretary of State has posted

notice of the following meeting:

Board: Southeast Texas Groundwater Conservation District

Committee: Public Hearings

Date: 04/14/2022 09:45 AM "TRD# 2022001633"

Notice posted: 03/18/22 10:13 AM

Proofread your current open meeting notice at:

 $http://texreg.sos.state.tx.us/public/pub\_om\_lookup\$.startup?Z\_TRD=2022001633$ 

# PUBLISHER'S AFFIDAVIT

STATE OF TEXAS COUNTY OF NEWTON


BEFORE ME, THE UNDERSIGNED AUTHORITY, ON THIS DAY PERSONALLY APPEARED SHAWN WILKERSON, WHO BEING BY ME DULY SWORN, DEPOSES AND SAYS THAT HE/SHE IS THE PUBLISHER OF THE NEWTON COUNTY NEWS THAT SAID NEWSPAPER IS REGULARLY PUBLISHED IN NEWTON COUNTY, TEXAS, AND GENERALLY CIRCULATED IN NEWTON COUNTY, TEXAS; AND THAT THE NOTICE, A COPY OF WHICH IS HERETO ATTACHED, WAS PUBLISHED IN SAID NEWSPAPER ON THE FOLLOWING DAYS: March 23, 2022 (Notice of Public Hearing Legal).

PUBLISHER/PUBLISHER'S REPRESENTATIVE

SWORN AND SUBSCRIBED TO ME ON THIS THE 5th DAY OF APRIL, 2022 TO CERTIFY WHICH WITNESS MY HAND AND SEAL OF OFFICE.

NOTARY PUBLIC IN AND FOR THE STATE OF TEXAS

KARYN LYNN LOBB PRINT OR TYPE NAME OF NOTARY PUBLIC MY COMMISSION EXPIRES 12/15/2024



(Affix Notary Seal Above)

### SSIFIED ADS & LEGAL NOTICES

### <u>-egals</u>

ject Joint Operation Office, Spur 135, Burkeville, TX (3) by download from w.sratx.org under doing iness "bid opportunities" www.civcast.com under ect "Sabine River Authorof Texas - Toledo Bend ject Substation Improvents" (4) by email request to chasing@sratx.org. Parrequesting sets to be led shall pay all charges

Questions regarding tract documents may be ailed to purchasing@sratx. or directed to Catherine twoody at 409-746-2192. 3tc9

#### **IOTICE TO DEBTORS** AND CREDITORS STATE OF TEXAS UNTY OF NEWTON

JOCELY R. BAR-IT, A/K/A JOCELYN R. RNETT, appointed Indedent Executor of the Esof HELEN ALICE ROSS Deceased, Cause Newton 2-04013 in inty, Texas, by the Judge he County Court of said inty on March 8, 2022, eby notifies all persons inted to said estate to come ard and make settlement.

those having claims inst the estate to present n to him, within the time scribed by law, c/o LAW FICE OF LAIRON W. WDEN, JR., attorney for estate, at 1217 Neder-Avenue, Nederland,

WITNESS my hand 14th day of March, 2022. AIRON W. DOWDEN, JR. State Bar #06072700 (409) 724-7979 1tc23

#### **NOTICE TO CREDITORS**

Notice hereby n that original Letters Tesentary for the Estate of elyn Winfrey, Deceased, e issued on March 11. in Docket No. PR-16, pending in the County rt of Newton County, 35. to: Gail Harris nedy.

The residence of the cutor is in Beaumont, as, the post office address

1r. Gail Harris Kennedy

### .egals

All persons having claims against this Estate, which is currently being administered, are required to present them within the time and in the manner prescribed

DATED this the 14th day of March, 2022.

Gary H. Gatlin, Attorney for the Estate of Roselyn Winfrey SBN: 07757900 P.O. Box 1985 Jasper, Texas 75951 (409) 384-7433 (409) 384-9899-fax 1tc23

#### NOTICE TO **CREDITORS**

Notice is hereby given that original Letters of Administration for the Estate of Jana Robin (Dickerson) Cooper, Deceased, were issued on March 11, 2022, in Docket No. PR-03989, pending in the County Court of Newton County, Texas, to: Zachary Cole Greer.

The residence of the Independent Administrator is in Jasper, Texas, the post office address is:

Mr. Zachary Cole Green c/o Gary H. Gatlin, Attorney P.O. Box 1985

Jasper, Texas 75951

All persons having claims against this Estate, which is currently being administered, are required to present them within the time and in the manner prescribed

DATED this the 14th day of March, 2022.

> Gary H. Gatlin, Attorney for the Estate of Jana Robin (Dickerson) Cooper SBN: 07757900 P.O. Box 1985 Jasper, Texas 75951 (409) 384-7433 (409) 384-9899-fax 1tc23

#### NOTICE OF PUBLIC **HEARINGS** SOUTHEAST TEXAS GROUNDWATER CONSERVATION DISTRICT

NOTICE is given that the Southeast Texas Groundwater Conservation District ("District") will hold a Public Hearing on Thursday, April 14, 2022 at 9:45 a.m., at the

### \_egals

at 271 East Lamar, Jasper, Texas 75951. The District proposes to re-adopt its Management Plan for the District which is comprised of Jasper, Newton, Hardin, and Tyler Counties. The public hearing will be held to receive public comment.

The proposed Management Plan can be reviewed at the District Office at 271 East Lamar, Suite 202. Jasper, Texas 75951; or on the District's website at https://setgcd.org/rules/. Further information can also be obtained by contacting the District at P.O. Box 1407, Jasper, Texas 75951; phone number (409) 383-1577.

NOTICE is given that the Southeast Texas Groundwater Conservation District ("District") will hold a Public Hearing on Thursday, April 14, 2022 at 9:45 a.m. (immediately following the public hearing regarding re-adoption of the District's Management Plan), at the Jasper County Courthouse Annex Building, **Emergency Operations Cen**ter (2nd floor), at 271 East Lamar, Jasper, Texas 75951 as required by Chapter 36 of the Texas Water Code. The public hearing will be held to take public comments on proposed changes to the District Rules and Hearing Rules.

The proposed District Rules and Rules for Hearing can be reviewed at the District Office at 271 East Lamar, Suite 202, Jasper, Texas 75951; or on the District's website at https://setgcd.org/ rules/. Further information can also be obtained by contacting the District at P.O. Box 1407, Jasper, Texas 75951; phone number (409) 383-

#### **GRANT ADMINISTRATION** & ENGINEERING **SERVICES PUBLIC NOTICE**

The City of Newton plans to apply for the upcoming Hazard Mitigation Grant Program (HMGP) from the Texas Division of Emergency Management (TDEM). These services are being solicited to assist the City in its COVID-Pandemic DR-4485 HMGP contract, if awarded,

### Legals

Accordingly, the City is separately soliciting (A) proposals from qualified management service providers to assist the City in pre-award and postaward management services and (B) qualifications from qualified engineering firms to assist the City in pre-award and post-award engineering services of its proposed HMGP project(s).

Please submit three (3) hard copies and an electronic version of your proposal of services and statement of qualifications for the proposed services via email to:

Donnie Meek, City Manager 101 West North Street Newton, TX 75966

donnie@newtontexas.org Proposals shall be received by the City no later than 3:00 p.m. on Tuesday, April 5, 2022 to be considered. The same firm will not be awarded contracts to provide both services. The City reserves the right to negotiate with any and all individuals or firms that submit proposals. as per the Texas Professional Services Procurement Act and the Uniform Grant and Contract Management Standards. Minority Business Enterprises, Small Business Enterprises, Women Business Enterprises, and labor surplus area firms are encouraged to submit proposals. The City is an Affirmative Action/Equal Opportunity Employer.

1tc23

#### City of Newton **Legal Notice** Street Project 2022

The City of Newton is accepting bid proposal on the 2022 Street Paving projects. Bid will be accepted at the City Main Office building at 101 North Street on Tuesday. April 11, 2022 at 9 a.m. at which time bids will be open and read aloud. Bids shall be in a sealed envelope marked as such.

Submit bids to the City of Newton, 101 North Street, Newton, Texas 75966.

The City of Newton reserves the right to accept or reject any or all proposals/ bids and to act according to the best interest of the City of Newton. For more informa-

# Debbie Gordon

### **PUBLISHER'S AFFIDAVIT**

### STATE OF TEXAS **COUNTY OF HARDIN**

| Before me, the undersigned authority, on this day pers         | sonally appeared Danny Oliveaux, Ed       | litor of The Silsbee Bee,     |
|--|---|-------------------------------|
| newspaper of general circulation, which has been regularly     | y and continuously published in the Ci    | ty of Silsbee, County of      |
| Hardin, State of Texas for more than a year, who on his o      | bath says that the hereto attached notice | e was published in <i>The</i> |
| Silsbee Bee in the issue(s) of said newspaper dated            | march 33                                  | , 20 and                      |
| that the printed copy attached hereto is a true and correct of | copy of said notice.                      |                               |

Publication Fee \$ 6200

Danny Oliveaux, Editor

SUBSCRIBED AND SWORN TO BEFORE me this the 6th day of April 20 12.

Notary Public, State of Texas

инторинутыная жазана адаасы тинг DEBORAH L GORDON



Debbie Gordon The Silsbee Bee 404 Hwy 96 S Silsbee, Tx 77656 409-385-5278 debbie@silsbeebee.com Legals

# CITATION BY PUBLICATION THE STATE OF TEXAS CAUSE NO: 63118

MICHAEL L. RAY, JERRY L. RAY, AND CHERYL A . RAY

CHERTAL BRY

VIS

HEIRS OF ESTATE OF G.W. PAY, AKA
GEORGE WESLEY RAY, DECEASED.

HEIRS OF ESTATE OF G.W. PAY, AKA
GEORGE WESLEY RAY, DECEASED.

HEIRS OF SETATE OF GEORGIA

BROWN RAY, DECEASED.

HEIRS OF ASTE CAMILLA RAY DECEASED.

HEIRS OF CHERT CAMILLA RAY JACA

FOR VIDECASED, DECEASED, HEIRS

OF ALBOET RAY, AKA, A. PAY

DECEASED, HEIRS OF JACE

WESLEY RAY SR. AKA, C.W. RAY,

DECEASED, HEIRS OF CALIBOE

WESLEY RAY SR. AKA, C.W. RAY,

DECEASED, HEIRS OF JACE

MEDICASED HEIRS OF CALIBOE

WESLEY RAY SR. AKA, C.W. RAY,

DECEASED, HEIRS OF JACE

BEY RAY, HEIRS OF JACE

DECEASED, HEIRS OF JACE

BEY RAY, HEIRS OF JACE

DECEASED, MINKNOWN PERSONS

SEY PAY, HEIRS OF JACE

DECEASED, MINKNOWN PERSONS

356TH JUDICIAL DISTRICT COURT COUNTY OF HARDIN

#### IMPORTANT NOTICE:

"YOU HAVE BEEN SUED. YOU MAY EMPLOY AN ATTORNEY. IF YOU OR YOUR ATTORNEY DO NOT FILE AN A WRITTEN ANSWER WITH THE CLERK WHO ISSED THIS CITATION CLERK WHO ISSED THIS CITATION BY 10:00 AM. NON THE MONDAY NEXT FOLLOWING THE EXPIRATION OF 42 DAYS AFTER YOU WERE SERVED THIS CITATION, AND PETITION, A DEFAULT JUDGMENT MAY BE TAKEN AGAINST YOU. IN ADDITION TO FILL THE ACT OF THE SUMMER OF THE SUMER OF THE MUST BE MADE NO LATER THAN 30 DAYS AFTER YOU FILE YOUR AN SWER WITH THE CLERK, FIND OUT MORE AT TEXASLAWHELP.ORG."

HEIRS OF ESTATE OF G.W. RAY, ALA. HEIRS OF ESTATE OF G.W. RAY. ALA. GEGORGE WESLEY RAY. DECEASED, HEIRS OF ESTATE OF GEORGIA BROWN RAY, DECEASED, HEIRS OF A.B. "BROWN" RAY, DECEASED, HEIRS OF A.B. "BROWN" RAY, DECEASED, HEIRS OF HEIRS OF KITCAMILLARAY DUTY. DECEASED, HEIRS OF HEIRS OF MERIA RAY, AKA, H.F. RAY, DECEASED, HEIRS OF MERIA HUB RAY, DECEASED, HEIRS OF GUALDUE WESLEY RAY, S.R., AKA. C.W. RAY, DECEASED, HEIRS OF DECEASED, HEIRS OF DASEY RAY, DECEASED, MEIRS OF DASEY RAY, DECEASED, MEIRS OF DASEY RAY, HEIRS OF JAR. ROGGERS. DECEASED, UNKNOWN PERSONS

YOU (AND EACH OF YOU) ARE HERREY COMMANDED appear before 38-5FH JUDICAL DISTRICT COLL DISTRICT COLL DISTRICT CALL service of this citation the date of service of this citation the date for anser being APRIL 25, 2022 to the Plaintiff's Original petition filled in said court on, in cause number 63118 styled:

MICHAEL L. RAY, JERRY L. RAY, AND

CHERYL A. RAY

VSHEIRS OF ESTATE OF G.W. RAY.
ALA, GEORGE WESLEY RAY,
DECEASED, HEIRS OF ESTATE OF
GEORGIA BROWN RAY. DECEASED,
HEIRS OF A.B. "BROWN" RAY,
DECEASED, HEIRS OF KATIE
CAMILLA RAY DUTY, DECEASED,
HEIRS OF HUBERT FRAY, AKA,
H.P. RAY, DECEASED, HEIRS OF
HEIRS OF HUBERT FRAY, AKA,
H.P. RAY, DECEASED, HEIRS OF
HERMAN RAY AKA, H.F. RAY, DE-

HERMAN RAY, AKA, H.E. RAY, DE DECEASED, HEIRS OF CLAUDE WESLEY RAY, SR., AKA. C.W. RAY, DECEASED, HEIRS OF ROSE ETTA DECEASED, HEIRS OF ROSE ETTA RAY, DECEASED AND HEIRS OF DA ISEY RAY, HEIRS OF J.M. ROGERS, DECEASED, UNKNOWN PERSONS

A brief statemane of the nature of this suit is as follows, to wit: TRESPASS TO TRY TITLE

ISSUED AND GIVEN UNDER MY HAND AND SEAL OF SAID COURT A' KOUNTZE, TEXAS, ON THIS THE 10th day of March, 2022.

VICTORIA LAINE 1045 South Redwo Kountze, Tx 77625

Dana Hogg, District Clerk Hardin County, Texas PO Box 2997 Kountze, Texas 77656

By SAMANTHA BELUE, DEPUTY CLERK 114

CITATION BY PUBLICATION THE STATE OF TEXAS CAUSE NO: 63140

CLARENCE ROBERT GANDY AND JOAN D. GANDY -VS-MARRS MCLEAN BOWMAN, SUC-MARKS MCLEAN BOWMAN, SUC-CESSOR TRUSTEE OF THE RUTH MCLEAN BOWERS TRUST B. FBO MARRS MCLEAN BOWMAN, BONNIE BOWMAN KORRELL, OF THE RUTH MCLEAN BOWERS TRUST B. FBO

BONNIE BOWMAN KORBELL RUTH MCLEAN BOWERS TRUST B. FOD SETH BOWMAN RUSSELL RUTH MCLEAN BOWERS TRUST B. FOD SETH BOWMAN RUSSELL RUTH MCLEAN BOWERS TRUST B. FOO BABBARA BOWERS TRUST B. FEO BABBARA BOWMAN KATHER-RESEARCH BOWNERS TRUST B. FOO BABBARA BOWMAN KORBELL JR. BOINIE BOWMAN KORBELL JR. BOINIE BOWMAN KORBELL JR. BOINIE BOWMAN KORBELL JR. BOINIE BOWMAN KORBELL JR. PATAGONIA PROPERS TRUST FOR THE STATE OF THE RUTH MCLEAN BOWERS TRUST FOR GRANDCHILDREN 1895 FOR BENEFOR FOR THE BENEFIT OF STATE MCLEAN BOWERS TRUST FOR GRANDCHILDREN 1895 FOR BENEFOR FOR THE STATE OF THE RUTH MCLEAN BOWERS TRUST FOR GRANDCHILDREN 1895 FOR BENEFOR FOR THE STATE MCLEAN BOWERS TRUST FOR GRANDCHILDREN 1895 FOR BENEFOR THE STATE FOR GRANDCHILDREN 1895 FOR THE STATE MCLEAN BOWERS TRUST FOR GRANDCHILDREN 1895 FOR THE STATE FOR GRANDCHILDREN 1895 FOR THE STATE FOR GRANDCHILDREN 1895 FOR THE STATE MCLEAN BOWERS TRUST FOR GRANDCHILDREN 1895 FOR THE BENEFIT OF FORWARM MCMAHON, RUTH BOWMAN RUSSELL SUCCESSOR TRUSTEE OF THE RUTH MCLEAN BOWERS TRUST FOR GRANDCHILDREN 1895 FOR THE BENEFIT OF JOHN WILLIAM RUSSELL SUCCESSOR TRUSTEE OF THE RUTH MCLEAN BOWERS TRUST FOR GRANDCHILDREN 1890 FOR THE BENEFIT OF GRANDCHIL

§ IN THE 88TH JUDICIAL DISTRICT COURT OF HARDIN COUNTY, TEXAS

#### IMPORTANT NOTICE:

IMPORTANT NOTICE:

"YOU HAVE BEEN SUED. YOU MAY EMPLOY AN ATTORNEY. IF YOU OR YOUR ATTORNEY. IF YOU OR YOUR ATTORNEY NO NOT FILE.

AN A WRITTEN ANSWER WITH THE CLERK WHO ISSED THIS CITATION BY 19:00 AM. ON THE MONDAY NEXT FOLLOWING THE EXPREAD OF A 2 AND THE CONTROL OF THIS CITATION OF A 2 AND THE CONTROL OF THIS CITATION OF A 2 AND THE CONTROL OF THIS CITATION OF A 2 AND THE CHARLY OF THE CHARLY OF THE CHARLY OF THE ANSWER WITH THE CLERK, YOU MAY BE REQUIRED TO MAKE INITIAL DISCLOSURES TO MAKE THE OFFICE OF THE SUIT. THE STEP OF THE CHARLY MUST BE MADE NO LATER THAT DISCLOSURES TO MAKE THE CLERK, FIND OUT MORE AT TEXASLAWHELPORG."

TO: MARRS MCLEAN BOWMAN, SUCCESSOR TRUSTEE OF THE RUTH MCLEAN BOWERS TRUST B FBO MARRS MCLEAN BOWMAN, ET

DEFENDANTS, Greeling,
YOU LAND EACH OF YOU ARE
HERBEY COMMANDED to appear by
filing a written anseer at or before 10.00
clock AM, on the Monday next of
clock right and the expiration of forty-thou (2) days after
the expiration of forty-thou (2) days after
the date of issuance of the claist on. Said
Answer may be fleed by e-filing through
e-filioraxes, gov. If expresented by an altomer, or if fleed pro-se by delivering or
mailing same to Destrict Clork's Office,
P.O. Box 2997, Kountze, Texas 77625.

A brief statement of the nature of this souli is as follows, to will: THIS ACTION IS FOR QUIET TITLE REAL PROPERTY AND THIS ACTION FOR TRESPASS TO TRY TITLE. THIS CONCERNS TITLE TO THE REALESTATE DESCIBED AS FOLLOWS. 5.345 Acre Tract

Being a 5.345 aget tract of land, more or less, n the 8.8 å. C.R.R. Suney. Section Number 72. Abstract No. 111 in Historica March 10.001; Inches being all of the called Mars NoLean, in seed dated November 14, 1923, and recorded in Volume 14, 1923, and recorded in Volume 14, 1923, and recorded in Volume 15, 1924 being 166 of the Deed Records of Hardin Courty, Texas, with said 5.345 are tract being described as follows, to-wit.

COMMENCING at a ½ inch iron rod with a cap starread STESCO\* found for the northwest corner of that called 5 acre tract conveyed to Lenore Richardson Durwoody in deed recorded in Volume 1831. Page 411 of the Official Public Records of Hardin County, Texas, same being the northwest corner of the A T. Chenaus Studerivation, pair of the north line of that called 312 Soverveyed to July 1997. Page 123 of the Deed Records of Hardin County, Texas, and being in the north line of said Abstract Number 111 and in the south line of the Hardin County, School Land Survey, Abstract and in the south line of that called 544. Mumber 255 in Hardin County, Texas and in the south line of that called 544 acre set acconveyed to Variote Properties Inc. In deed recorded in Volume 1002.

1998 223 of the Official Public Records and in the South line of that Caulty, Starcs and in the South line of that Caulty Starcs and in the South line of that Caulty Starcs and in the South line of that Caulty Starcs and in the South line of that Caulty Starcs and in the South line of that Caulty Starcs and in the South line of the Caulty Starcs and in the South line of the Caulty Starcs and in the South line of the Caulty Starcs and in the South line of the Caulty Starcs and in the Starcs Secretal to LD. Hooks, of the Datiric Court of Hardin County, Texas COMMENCING at a 1/2 inch iron rod (5) acres of land out of a tract containing 31 ½ acres decreed to J.D. Hooks, of the District Court of Hardin County, Tax-as, on the 9th day of April. 1902. In a suit styled Endora A. Hooks vs. J.D. as which said decree is recorded in Book 9, page 123 et seq.. of the Deed Records

The officer executing this writ shall promptly serve the same according to requirements of law, and the mandates hereof, and make due return as the law street.

ISSUED AND GIVEN UNDER MY HAND AND SEAL OF SAID COURT AT KOUNTZE, TEXAS, ON THIS THE 18th day of March, 2022.

ATTORNEY OF RECORD VICTORIA LANE 1045 South Redwood Kountze, TX 77625

DANA HOGG, DISTRICT CLERK Hardin County, Texa P.O. Box 2997 Kountze, TX 77625

NOTICE OF APPLICATION AND PRELIMINARY DECISION FOR TPDES PERMIT FOR MUNICIPAL WASTEWATER

#### RENEWAL

#### PERMIT NO. WQ0010282001

APPLICATION AND PRELIMINARY DECISION City of Slibbee 1220 High-way 327 East Slibbee Teas 7-165 has applied to the Texas Commission on Environmental Quality (TCEQ) for a renewal of Texas Pollutant Discharge of Texas (TDES) Fermit No. WQ0010282001, which authorizes the discharge of Texas of Texas Pollutant Discharge of Texas (TDES) pollutant Discharge of Texas

The Instity is located at I AU Woodwald Lann. In the City of Sidakes, Naridin Courty, Texas 77656. The treated from 15 to 15 t

The TCEQ Executive Director has completed the technical review of the application and prepared a draft permit. The draft permit, if approved, would establish the conditions under which the facility must operate. The Executive Director has made a preliminary decision that this permit, if issued, meets all statutories and regulatory requirements. The permit application, Executive Director's preliminary decision, and draft permit are available for vilowing and copying at Silbeto City Hall. 1220 Highway 327 East, Silsbee, Texas. The TCEO Executive Director has com-

PUBLIC COMMENT, PUBLIC MEET-ING, You may submit public conveiling about his application. The pursose of a quite englication are pursose of a quite meeting is to provide the apportunity to submit comments or to ask questions about the application, TCEQ holds a public meeting if the Executive Director determines that there is a significant de-gree of public intenses in the applicant or if requested by a local legislator. A public meeting is not a contested case hearing. PUBLIC COMMENT/ PUBLIC MEET-

Poering

OPPORTUNITY FORA CONTESTED

CASE HEARING, After the deadline
for submilling public comments, the Executive Director will consider all impley
comments and prepare a response to
at relevant and material, or significant
public comments. Unless the application
is directly reflered for a contested or a
consideration of the comments will
be mailed to veryone who submitted
public comments and to hose persons
who are on the mailing list for this application. If comments are recolved, the
mailing will also provide instructions for
requesting a contested case hearing
or off the Executive Director's decision. A conflected case hearing
a ladge proceeding similar to a civit hai
in a stillar district court.

TO REQUEST A CONTESTED CASE HEARING, YOU MUST INCLUDE THE FOLLOWING ITEMS IN YOUR REQUEST. You'r name, address, prone number, applicant's name and proposed permit number; the location and distance of your property-inclusies realize to the proposed facility, a specific description of how you would, as list of all disputed issues of fact that you supermit during the general public, a list of all disputed issues of fact that you supermit during the comment, period, and the statement "It he request for content during the comment, period, and the statement "It has requested for content during the proposed facility or activity, provide the information discussed only regulated by the proposed facility or activity; provide the information discussed above regarding the affected by the proposed facility or activity; pagina from and distance trom the facility or activity; pagina from and distance to method. TO REQUEST A CONTESTED CASE

Following the close of all applicable comment and request periods, the Executive Director will lorward the application any requests for reconsideration or for a contested case hearing to the TCEQ Commissioners for their consideration at a scheduled Commission meeting.

a scheduled commission meeting. The Commission may only grant a request for a contested case hearing on issues the requestor submitted in the result of the commission of the comment period. TECP may content and patient or relevant and material recommission of the comment period. TECP may content on an application to renew a permit or discharge of wastewater without providing an opportunity for a contested case hearing if certain criteria are met.

**EXECUTIVE DIRECTOR ACTION. The** EXECUTIVE DIRECTOR ACTION. The Executive Director may issue final ap-proval of the application unless a time-ty contested case hearing request or request for reconsideration is find. It a timely hearing request for reconsideration is find. It as timely hearing request for request for re-consideration is find, the Executive Di-rection with oils such final approval of the rection with oils such final approval of the rection with oils such final approval of the rection with oils such final approval of the provider to the TCED Commission-res for their consideration at a scheduled Commission meeting.

MAILING LIST, If you submit public MAILING LIST. If you submit public comments, a request for a contested case hearing or a reconsideration of the Executive Director's decision, you will be added to the mailling list for this spe-cific application to receive future public notices mailed by the Office of the Chief notices mailed by the Office of the Child Clerk in addition, your may request to be placed on: (1) the permanent mailing list for a specific applicant name along permit number; and/or 21 the mailing list for a specific county. If you wish to be placed on the permanent and/or the county mailing list, clearly specify which list] and send your request to TCEO Office of the Chief Clerk at the address below.

All written public comments and public meeting requests must be submitted to the Office of the Chief Clerk, MC 105, Texas Commission on Environmental Quality, P.O. Box 10307, Austin, 172 7811-3097 or electronically at www15.tecq.texas.gov/ epicleComment/ within 30 days from the date of newspaper publication of this notice.

INFORMATION AVAILABLE ONLINE INFORMATION AVAILABLE ONLINE. For details about the status of the ap-plication, visit the Commissioners' Inta-grated Database at www.toeq.texas.gov/ gotocicid. Search the database using the permit number for this application, which is provided at the top of this notice.

AGENCY CONTACTS AND INFORMA-TION. Public comments and requests must be submitted either electronically at <a href="https://www.tit.cog.uc/exp.go/epio/eComment">www.tit.cog.uc/exp.go/epio/eComment</a>, or in writing to the Texas Commission on Environmental Quality, Office mission on Environmental Quality, Office of the Chief Clerk, MC-105, P.O. Box 13087, Austin, Texas 78711-3087. Any personal information you submit to the TCEQ will become part of the agency's record: this includes email addresses. For more information about this permit For more information about this permit application or the permitting process, please call the TCEQ Public Education Program, Toll Free, at 1-800-687-4040 or visit their website at www.tceq.texas. gov/goto/gop. Si desea información en Espanol, puede llamar at 1-800-687-

Further information may also be obtained from City of Silsbee at the address stated above or by calling Mr. Jose Pastrana, P.E. at 409-385-3535.

les jance Date February 8, 2022

### NOTICE OF PUBLIC HEARINGS SOUTHEAST TEXAS GROUNDWATER CONSERVATION DISTRICT

NOTICE is given that the Southeast Teach as Groundwater Conservation District ("District") will hold a Public Heading on Thursday April 14, 2002 at 94.5 AM, at the Jasper County Counthouse Annax Bullioning, Emergency Operations Center (2nd floor), at 271 East Lamar Jasper, Texas 75951. The District procoses to re-adopt its Management Plan for the District which is comprised of Jasper Notice, Plantin, and Jasper Guerrian, Plantin, and Jasper Rossan District which are compressed to Jasper Plantin Comment. The proposed Management Plan can be reviewed at the District Office at 271 East Lamar, sulle 202, Jasper Texas 75951; or on the District Office at 271 East Lamar, sulle 202, Jasper Rossan 75951; or on the District Office at 271 East Lamar, sulle 202, Jasper Rossan 75951; or on the District Office at 271 East Lamar, sulle 202, Jasper Rossan 75951; or on the District Office at 271 East Lamar, sulle 202, Jasper Rossan 75951; or on the District Office at 271 East Lamar, sulle 202, Jasper Rossan 75951; or on the District Office at 271 East Lamar, sulle 202, Jasper Rossan 75951; or on the District Office at 271 East Lamar, sulle 202, Jasper Rossan 75951; or on the District Office at 271 East Lamar, sulle 202, District Office at 271 East Lamar, sulle 2 NOTICE is given that the Southeast Te

https://setgcd.org/rules/ Further infor-mation can also be obtained by contact-ing the District at P.O. Box 1407, Jasper. Texas 75951; phone number (409) 383-

1577.

NOTICE is given that the Southeast Texas Groundwater Conservation District as Groundwater Conservation Distric ("District") will hold a Public Hearing of Thursday April 14, 2022 at 9:45 AM (im Thursday April 14, 2022 at 9.45 AM, (immediately tollowing the public hearing regarding re-adoption of the Districts Management Plan), at the Jasper Courthouse Annex Building, 271 East Larna, Jasper, Texas 57851 as required by Chapter 86 of the Texas Water Code. The public hearing will be held to take public comments on proposed channes to the District of the Planta of the Plan

held to take public comments on pro-posed changes to the District Rules and Hearing Rules.

The proposed District Rules and Rules for Hearing can be reviewed at the Dis-trict Office at 271 East Lamar, suite 202, Jasper Texas 75951: or on the District's website at https://setgcd.org/rules/.Fur-

ther information can also be obtained by contacting the District at P.O. Box 1407, Jasper, Texas 75951; phone number (409) 383-1577.

#### Notice of Results of Public Hearing City of Kountze Ordinance Violation

Ordinance Violation
Or Thursday March 17, 2022 a public hearing regarding a substandar and unsocured structure was help before the Cly Council of the Cly of Kountze. Texas pursuant to Ch3, 3 Article 63,300, Set. 2019 of Kountze. Texas pursuant to Ch3, 4 Article 63,300, Set. 2019 of Kountze. Texas pursuant to Ch3, 4 Article 63,300, Set. 2019 of Kountze. Texas being fact findings for the property located at 7.00 Dae Street, Kountze. Texas being part of Lot 4 Block 7 of the Smith FR CO League of Land, Abstract 289 in the Ct9 Kountze. Texas as recorded in the Deed Records of the County Clerk of Hadrin County, Texas. Owner's ordered immediately from the date of this notice.

2. If the structure is not repaired, re If the structure is not repaired, removed, or demolished within the time al-lotted, the City of Kountze will demolish the structure and remove the debrist. All expenses incurred for the demolition of the structure will be charged to the own-er of the property.

Failure to cover the expenses in-curred by the City for the demolition of the structure within 30 days of the date billed will result in a lien being filed on the property with the County Clerk of Hardin County. Texas.

A copy of this notice has also been filed with the office of the City Secretary of the City of Kountze located at 1025 N Pine St. Kountze, Texas.

## Notice of Results of Public Hearing City of Kountze Ordinance Violation

Ordinance Violation
Ordinance Violation
Or Thursday Marriot 17, 2022 a public hearing regarding a substandarc and unsecured structure was held before the City Council of the Oily of Kountze. Tox-as pursuant to Ch3. Article 3,300. Set of City Council of the Oily aff Kountze. Tox-aspect of Cordinances. Based on the evidence presented the Council entered the following lact linkings for the properly located at. 745 E. Bear Street. Kountze. Texas being part of Lot 8 Block 76 of the Allums Villiams Subdivision in the J. Shepard League of Land. Abstract 700 in the City of Kountze. Texas so-recorded in the Deed Reacords of the County Clink of Hartin County Texas. Owner is ordered immediately from the cate of his notice.

If the structure is not repaired, re-moved, or demolished within the time al-lotted, the City of Kountze will demolish the structure and remove the debris. All expenses incurred for the demolition of the structure will be charged to the own-er of the property.

Fallure to cover the expenses in-curred by the City for the demolition of the structure within 30 days of the date billed will result in a lien being filed on the property with the County Clerk of Hardin County Texas.

A copy of this notice has also been filed with the office of the City Secretary of the City of Kountze located at 1025 N. Pine St. Kountze, Texas.

CITATION BY PUBLICATION NO. 11496

THE STATE OF TEXAS COUNTY OF HARDIN

TO: LINKNOWN HEIRS GREETING

You are hereby commanded to appear before the COUNTY COUNT of HARP DIN COUNTY. TEXAS at the Counhouse of said Gounly in the City of country, HARP DIN COUNTY. TEXAS at or before 10,00 oclock AM. of the first Monday after the expiration of lent (10) days from the date of publication of this country. HARP DIN COUNTY TEXAS at or before 10,00 oclock AM. of the first country of the co in Cause No. 11496, styled, in the est of WALTER HARLAN BEHAR Interest of WALTER HARLAN BEHAR. Aboved statement of the nature of the periston is as follows, to-wit, DETERMINATION HEIRSFIP as its more fully proposed by the petition by the petition by the petition by the petition on file in this cause. The officer executing his process shall promptly execute the same according to law and make due refur. as the law directs. If this citation is not served within ninety (90) days after the day of users of the petition of th

### CONNIE BECTON, COUNTY CLERK HARDIN COUNTY, TEXAS

By TRACI TURNER, DEPUTY

CITATION-PERSONAL SERVICE-PROBATE NO. 11665

THE STATE OF TEXAS COUNTY OF HARDIN Estate of MONROE JENKINS,

TO: STEVE HARVILL

You are herety commanded to appear before the Henorable COUNTY COUNT HARDING COUNTY CHARDING COUNTY CHARDING COUNTY CHARDING COUNTY TEARS (scaled at 300 Monroe of said County) in the City of Countre, HARDING COUNTY TEARS on or before 10:00 riciosis AM of the Monitor HARDING COUNTY TEARS on or before 10:00 riciosis AM of the Monitor HARDING COUNTY THE COUNTY OF THE

to this ordation.

Said application requests that: FIRST AMENED APPLICATION TO PROBATE WILLS AND FOR ISSUANCE OF LETTERS OF ADMINISTRATION. If this citation is not served within 90 days after date of its issuance it shall be returned unserved.

days after date of its issuance it shall be returned unserved.

ISSUED AND GIVEN UNDER MY HAND AN SEAL OF SAID COURT at Kountze, Texas, on this the 21st day of March, 2022.

CONNIE BECTON, COUNTY CLERK HARDIN COUNTY, TEXAS

By TRACI TURNER, DEPUTY

CITATION BY PUBLICATION

THE STATE OF TEXAS COUNTY OF HARDIN

TO: UNKNOWN HEIRS

GREETING

You are hereby commanded to appear before the COUNTY COURT of HARDIN COUNTY, TEXAS at the Counthouse of said County in the City of Kountze, HARDIN COUNTY, TEXAS at or before 10:00 o'clock A.M. of the lirst Monday after the expiration of ten (10) days from the date of publication of this citation by filing a written answer to a petition filed in said Court on March 16, 2022 in Cause No.

ANN BECKA ANKA MARY ANN LEE. A brief statement of the nature of the petition is as follows, to-wt. DETERMINE LERIFISHIP as it as follows, to-wt. DETERMINE LERIFISHIP as it more fully shown by the petition on file in this cause. The officer executing this process shall promptly execute the same according to law and make due return as the law directs, it this citation is not seried within a ninety (80) desirable the day of issuance, it shall be returned underedd, and the state of the day of March 2022.

By CONNIE BECTON, COUNTY CLERK

CITATION BY PUBLICATION NO. 11752

THE STATE OF TEXAS COUNTY OF HARDIN

TO: UNKNOWN HEIRS

GREETING:
You are hereby commanded to appear before the COUNTY COURT of HARDIN COUNTY. TEXAS at the Courthouse of said County in the City of Kountze, HARDIN COUNTY, TEXAS at the fefore 10.00 c/clock, A.M. of the first Monay after the experation of the r1 (10) days from the date of publication of this calidation by filing a written answer to a petition filed in add Court on March 18, 2022 in petition filed in add Court on March 18, 2022 in the Interest of WILLIAM EARL COURTS.

A brief statement of the nature of the petition is as 50 four 16 or the 10 for a size of the 10

ance, it shall be returned unserved.

ISSUED AND GIVEN UNDER MY
HAND AND SEAL OF SAID COURT at
office in Kountze, Texas, this the 18th

By TRACITURNER DEPUTY

day of March 2022

NOTICE TO CREDITORS

Notice is Nereby given that original Lat-lers of Testamerary for the Estate of Donald G. Health, Deceased, we see a saud on the 15th day of March 2022, in Cause No. 1175, pending in the County Court of Hardin County, Texas, in Pro-bate, to Lis Zeiger Health, as Indepen-dent Executor. All persons having claims against the Estate which is current of present against the Estate which is current of pre-ent processing the property of the country of the original country of the Country of the Country of the Creighton, Fox. Johnson & Mills. PLIC. P. Box 5697, Deaumont, Texas 2726. Dated this 15th day of March 2022.

Lila Zeigler Heath. Independ Executor of the Estate of Do Heath, Deceased



#### AFFIDAVIT OF PUBLICATION

Tyler County Booster PO Box 339 (409) 283-2516

Before me, the undersigned, Notary Public in the County of Tyler, State of Texas, personally appeared Kelli Barnes, known to me, who after being duly sworn by me, on her oath, deposes and says that she is the Publisher of the Tyler County Booster, a newspaper published in said county, that a Legal Notice, a copy of which is attached, was published in said newspaper for

**PUBLICATION DATES:** 

31 Mar 2022

Notice ID: K50ZQN4Yw5VgOc7eBbgo Notice Name: Mgt Plan - District Rules

**PUBLICATION FEE: \$110.61** 

Kelli Barnes, Publisher

**VERIFICATION** 

STATE OF TEXAS COUNTY OF TYLER

Signed or attested before me on this

31 day of March, A.D. 2022.

Bonnie E. Faircloth, Notary Public

My Commission Expires: 12-03-2023

See Proof on Next Page



NOTICE is given that the Southeast Texas Groundwater Conservation District ("District") will hold a Public Hearing on Thursday April 14, 2022 at 9:45 AM, at the Jasper County Courthouse Annex Building, Emergency Operations Center (2 nd floor), at 271 East Lamar, Jasper, Texas 75951. The District proposes to re-adopt its Management Plan for the District which is comprised of Jasper, Newton, Hardin, and Tyler Counties. The public hearing will be held to receive public comment.

The proposed Management Plan can be reviewed at the District Office at 271 East Lamar, suite 202, Jasper Texas 75951; or on the District's website at https://setgcd.org/rules/. Further information can also be obtained by contacting the District at P.O. Box 1407, Jasper, Texas 75951; phone number (409) 383-1577.

NOTICE is given that the Southeast Texas Ground-water Conservation District ("District") will hold a Public Hearing on Thursday April 14, 2022 at 9:45 AM (immediately following the public hearing regarding re-adoption of the District's Management Plan), at the Jasper County Courthouse Annex Building, Emergency Operations Center (2 nd floor), at 271 East Lamar, Jasper, Texas 75951 as required by Chapter 36 of the Texas Water Code. The public hearing will be held to take public comments on proposed changes to the District Rules and Hearing Rules.

The proposed District Rules and Rules for Hearing can be reviewed at the District Office at 271 East Lamar, suite 202, Jasper Texas 75951; or on the District's website at https://setgcd.org/rules/. Further information can also be obtained by contacting the District at P.O. Box 1407, Jasper, Texas 75951; phone number (409) 383-1577.

#### AFFIDAVIT OF PUBLICATION

#### STATE OF TEXAS:

Before me, the undersigned authority, a Notary Public in and for the State of Texas, on this day personally appeared, the Newspaper Representative at the BEAUMONT ENTERPRISE, a daily newspaper published in Jefferson County, Texas and generally circulated in the Counties of: JEFFERSON, HARDIN, TYLER, NEWTON, ORANGE, JASPER, LIBERTY, SABINE, CHAMBERS, SAN AUGUSTINE, ANGELINA, and GALVESTON and that the publication, of which the annexed herein, or attached to, is a true and correct copy, was published to-wit:

SOUTHEAST TEXAS GROUNDWATER

0034191202

RAN A LEGAL NOTICE SIZE BEING: 2 x29 L

Product
BEA Jasper Newsboy

Page Date Class Mar 30 2022 Legal Notices A 7 Mar 30 2022 Legal Notices A 7 A 7 Mar 30 2022 Legal Notices A 7 Mar 30 2022 Legal Notices

Sworn and subscribed to before me, this 30th Day of March A.D. 2022



Notary Public in and for the State of Texas

NOTICE is given that the Southeast Texas Groundwater Conservation District ("District") will hold a Public Hearing on Thursday April 14, 2022 at 9:45 AM, at the Jasper County Courthouse Annex Building, Emergency Operations Center (2nd floor), at 271 East Lamar, Jasper, Texas 75951. The District proposes texadopt its Management Plan for the District which is comprised of Jasper, Newton, Hardin, and Tyler Counties. The public hearing will be held to receive public comment.

The proposed Management Plan can be reviewed at the District Office at 271 East Lamar, suite 202, Jasper Texas 75951; or on the District's website at https://setgcd.org/rules/ . Further information can also be obtained by contacting the District at P.O. Box 1407, Jasper, Texas 75951; phone number (409) 383-1577.

NOTICE is given that the Southeast Texas Groundwater Conservation District ("District") will hold a Public Hearing on Thursday April 14, 2022 at 9:45 AM (immediately following the public hearing regarding re-adoption of the District's Management Plan), at the Jasper County Courthouse Annex Building, Emergency Operations Center (2nd floor), at 271 East Lamar, Jasper, Texas 75951 as required by Chapter 36 of the Texas Water Code. The public hearing will be held to take public comments on proposed changes to the District Rules and Hearing Rules.

The proposed District Rules and Rules for Hearing can be reviewed at the District Office at 271 East Lamar, suite 202, Jasper Texas 75951; or on the District's website at <a href="https://setgcd.org/rules/">https://setgcd.org/rules/</a>. Further information can also be obtained by contacting the District at P.O. Box 1407, Jasper, Texas 75951; phone number (409) 383-1577.

#### AFFIDAVIT OF PUBLICATION

#### STATE OF TEXAS:

Before me, the undersigned authority, a Notary Public in and for the State of Texas, on this day personally appeared, the Newspaper Representative at the BEAUMONT ENTERPRISE, a daily newspaper published in Jefferson County, Texas and generally circulated in the Counties of: JEFFERSON, HARDIN, TYLER, NEWTON, ORANGE, JASPER, LIBERTY, SABINE, CHAMBERS, SAN AUGUSTINE, ANGELINA, and GALVESTON and that the publication, of which the annexed herein, or attached to, is a true and correct copy, was published to-wit:

SOUTHEAST TEXAS GROUNDWATER

0034189873

RAN A LEGAL NOTICE

SIZE BEING: 2 x29 L

| Product                 | Date        | Class .       | Page |
|-------------------------|-------------|---------------|------|
| BEA Beaumont Enterprise | Mar 25 2022 | Legal Notices | B6   |
| BEA Beaumont Enterprise | Mar 25 2022 | Legal Notices | B 6  |
| BEA Beaumont Enterprise | Mar 25 2022 | Legal Notices | B 6  |
| BEA Beaumont Enterprise | Mar 25 2022 | Legal Notices | B 6  |
| BEA Beaumont Enterprise | Mar 25 2022 | Legal Notices | B6   |
| BEA Beaumont Enterprise | Mar 25 2022 | Legal Notices | B 6  |
| BEA Beaumont Enterprise | Mar 25 2022 | Legal Notices | B 6  |



Notary Public in and for the State of Texas

NOTICE is given that the Southeast Texas Groundwater Conservation District ("District") will hold a Public Hearing on Thursday April 14, 2022 at 9:45 AM, at the Jasper County Courthouse Annex Building, Emergency Operations Center (2nd floor), at 271 East Lamar, Jasper, Texas 75951. The District proposes tea-adopt its Management Plan for the District which is comprised of Jasper, Newton, Hardin, and Tyler Counties. The public hearing will be held to receive public comment.

The proposed Management Plan can be reviewed at the District Office at 271 East Lamar, suite 202, Jasper Texas 75951; or on the District's website at https://setgcd.org/rules/ . Further information can also be obtained by contacting the District at P.O. Box 1407, Jasper, Texas 75951; phone number (409) 383-1577.

NOTICE is given that the Southeast Texas Groundwater Conservation District ("District") will hold a Public Hearing on Thursday April 14, 2022 at 9:45 AM (immediately following the public hearing regarding re-adoption of the District's Management Plan), at the Jasper County Courthouse Annex Building, Emergency Operations Center (Znd floor), at 271 East Lamar, Jasper, Texas 75951 as required by Chapter 36 of the Texas Water Code. The public hearing will be held to take public comments on proposed changes to the District Rules and Hearing Rules.

The proposed District Rules and Rules for Hearing can be reviewed at the District Office at 271 East Lamar, suite 202, Jasper Texas 75951; or on the District's website at <a href="https://setgcd.org/rules/">https://setgcd.org/rules/</a>. Further information can also be obtained by contacting the District at P.O. Box 1407, Jasper, Texas 75951; phone number (409) 383-1577.

Meeting Notice/Agenda At Which the Management Plan Was Re-Adopted:

District Office
District Website
Secretary of State Website
Jasper County Clerk
Newton County Clerk
Hardin County Clerk
Tyler County Clerk

# Southeast Texas Groundwater Conservation District

**NOTICE** is given that the Board of Directors of the Southeast Texas Groundwater Conservation District will hold a public hearing and monthly board meeting on Thursday April 14, 2022 starting at 9:45 a.m., at the Jasper County Courthouse Annex Building, Emergency Operations Center (2<sup>nd</sup> floor), at 271 East Lamar, Jasper, Texas 75951 in accordance with the Texas Open Meeting Act, Chapter 551 of the Texas Government Code or (as amended).

### Public Hearing 9:45 a.m.

**NOTICE** is given that the Southeast Texas Groundwater Conservation District ("District") will hold a Public Hearing on Thursday April 14, 2022 at 9:45 a.m., at the Jasper County Courthouse Annex Building, Emergency Operations Center (2<sup>nd</sup> floor), at 271 East Lamar, Jasper, Texas 75951. The Public Hearing is to hear comments on the proposed changes to and re-adoption of the District's Management Plan.

**NOTICE** is given that the Southeast Texas Groundwater Conservation District ("District") will hold a Public Hearing on Thursday April 14, 2022 at 9:45 a.m., at the Jasper County Courthouse Annex Building, Emergency Operations Center (2<sup>nd</sup> floor), at 271 East Lamar, Jasper, Texas 75951. The Public Hearing is to hear comments on the proposed changes the District Rules and Rules for Hearings.

The proposed changes to the Management Plan, District Rules, and Rules for Hearings can be reviewed on the District's website at: <a href="https://setgcd.org/rules/">https://setgcd.org/rules/</a> or at the District Office, located at the Jasper County Courthouse Annex Building, 271 East Lamar, Suite 202, Jasper, Texas 75951. Further information can also be obtained by contacting the District at P.O. Box 1407, Jasper, Texas 75951; phone number (409) 383-1577.

### Public Hearing

- Open public hearing;
- 2. Receive public comments regarding proposed changes and re-adoption of the District's Management Plan;
- Receive public comments regarding proposed changes to the District Rules;
- Receive public comments regarding proposed changes to the district's Rules for Hearings; and
- Close public hearing.

### **Regular Board Meeting:**

The items of business to be considered and transacted during the meeting are as follows:

- 1. Call to order;
- 2. Public comment;

- 3. Discussion and possible action to approve the minutes of the March 10, 2022 Board meeting;
- 4. Discussion and possible action on the monthly Treasurer's Report and approval of payables presented;
- 5. Presentation of the District's 1st Quarter 2022 Investment Report;
- 6. Discussion and possible action regarding the proposed changes to and readoption of the District's Management Plan;
- 7. Discussion and possible action regarding proposed changes to the District Rules;
- 8. Discussion and possible action regarding proposed changes to the District's Rules for Hearings;
- Discussion and possible action regarding two wells registered as exempt domestic wells to Chris Tyre which are being utilized as community wells in violation of District Rules;
- 10. Discussion and possible action regarding District Rule violations by Spencer White/Hydroline Drilling;
- 11. Discussion and possible action regarding participation or membership in the Southeast Texas Regional Planning Commission/Jasper County Hazard Mitigation Group;
- 12. Manager's Report to include: Update on GMA 14 and Desired Future Conditions, RKI rule violations, B.J. Jones rule violations, and drought conditions:
- 13. Establish date, time and place of next meeting; and,
- Meeting adjourned.

These public meetings are available to all persons regardless of disability. If you require special assistance to attend the meeting please contact the Southeast Texas Groundwater Conservation District, (409) 383-1577, at least three working days prior to the meeting so that appropriate arrangements can be made.

John M. Martin General Manager

Posted On: 4/6/2022 at: 8:45 am
At Office / On Website

Title: / Genefal Manager

By:

# Southeast Texas Groundwater Conservation District

**NOTICE** is given that the Board of Directors of the Southeast Texas Groundwater Conservation District will hold a public hearing and monthly board meeting on Thursday April 14, 2022 starting at 9:45 a.m., at the Jasper County Courthouse Annex Building, Emergency Operations Center (2<sup>nd</sup> floor), at 271 East Lamar, Jasper, Texas 75951 in accordance with the Texas Open Meeting Act, Chapter 551 of the Texas Government Code or (as amended).

### Public Hearing 9:45 a.m.

**NOTICE** is given that the Southeast Texas Groundwater Conservation District ("District") will hold a Public Hearing on Thursday April 14, 2022 at 9:45 a.m., at the Jasper County Courthouse Annex Building, Emergency Operations Center (2<sup>nd</sup> floor), at 271 East Lamar, Jasper, Texas 75951. The Public Hearing is to hear comments on the proposed changes to and re-adoption of the District's Management Plan.

**NOTICE** is given that the Southeast Texas Groundwater Conservation District ("District") will hold a Public Hearing on Thursday April 14, 2022 at 9:45 a.m., at the Jasper County Courthouse Annex Building, Emergency Operations Center (2<sup>nd</sup> floor), at 271 East Lamar, Jasper, Texas 75951. The Public Hearing is to hear comments on the proposed changes the District Rules and Rules for Hearings.

The proposed changes to the Management Plan, District Rules, and Rules for Hearings can be reviewed on the District's website at: <a href="https://setgcd.org/rules/">https://setgcd.org/rules/</a> or at the District Office, located at the Jasper County Courthouse Annex Building, 271 East Lamar, Suite 202, Jasper, Texas 75951. Further information can also be obtained by contacting the District at P.O. Box 1407, Jasper, Texas 75951; phone number (409) 383-1577.

### **Public Hearing**

- 1. Open public hearing;
- Receive public comments regarding proposed changes and re-adoption of the District's Management Plan;
- 3. Receive public comments regarding proposed changes to the District Rules;
- Receive public comments regarding proposed changes to the district's Rules for Hearings;
   and
- 5. Close public hearing.

### Regular Board Meeting:

The items of business to be considered and transacted during the meeting are as follows:

- Call to order;
- 2. Public comment;
- 3. Discussion and possible action to approve the minutes of the March 10, 2022 Board meeting;
- 4. Discussion and possible action on the monthly Treasurer's Report and approval of

1 of 2

payables presented;

- 5. Presentation of the District's 1<sup>st</sup> Quarter 2022 Investment Report;
- 6. Discussion and possible action regarding the proposed changes to and re-adoption of the District's Management Plan;
- 7. Discussion and possible action regarding proposed changes to the District Rules;
- 8. Discussion and possible action regarding proposed changes to the District's Rules for Hearings;
- 9. Discussion and possible action regarding two wells registered as exempt domestic wells to Chris Tyre which are being utilized as community wells in violation of District Rules;
- 10. Discussion and possible action regarding District Rule violations by Spencer White/Hydroline Drilling;
- 11. Discussion and possible action regarding participation or membership in the Southeast Texas Regional Planning Commission/Jasper County Hazard Mitigation Group;
- 12. Manager's Report to include: Update on GMA 14 and Desired Future Conditions, RKI rule violations, B.J. Jones rule violations, and drought conditions;
- 13. Establish date, time and place of next meeting; and,
- 14. Meeting adjourned.

These public meetings are available to all persons regardless of disability. If you require special assistance to attend the meeting please contact the Southeast Texas Groundwater Conservation District, (409) 383-1577, at least three working days prior to the meeting so that appropriate arrangements can be made.

John M. Martin General Manager



Log Off John M. Martin

### **Open Meeting Submission**

TRD:

2022001985

**Date Posted:** 

04/06/2022

Status:

Accepted

Agency Id:

1416

**Date of Submission:** 

04/06/2022

**Agency Name:** 

Southeast Texas Groundwater Conservation District

Board:

Southeast Texas Groundwater Conservation District

Committee:

Public Hearings / Regular Board Meeting

Date of Meeting:

04/14/2022

**Time of Meeting:** 

09:45 AM ( ##:## AM Local Time)

**Street Location:** 

271 E. Lamar, 2nd Floor, Emergency Operations Center

City:

Jasper

State:

TX

**Liaison Name:** 

John M. Martin

Liaison Id:

3

Additional

**Information Obtained** John Martin (409) 383-1577

From:

**Public Hearing** 

1. Open public hearing;

2. Receive public comments regarding proposed changes and re-adoption of the

District's Management Plan;

3. Receive public comments regarding proposed changes to the District Rules;

4. Receive public comments regarding proposed changes to the district's Rules for

Hearings; and

Agenda:

5. Close public hearing.

Regular Board Meeting:

The items of business to be considered and transacted during the meeting are as

follows:

1. Call to order;

2. Public comment;

- 3. Discussion and possible action to approve the minutes of the March 10, 2022 Board meeting;
- 4. Discussion and possible action on the monthly Treasurer's Report and approval of payables presented;
- 5. Presentation of the District's 1st Quarter 2022 Investment Report;
- 6. Discussion and possible action regarding the proposed changes to and readoption of the District's Management Plan;
- 7. Discussion and possible action regarding proposed changes to the District Rules;
- 8. Discussion and possible action regarding proposed changes to the District's Rules for Hearings;
- 9. Discussion and possible action regarding two wells registered as exempt domestic wells to Chris Tyre which are being utilized as community wells in violation of District Rules;
- 10. Discussion and possible action regarding District Rule violations by Spencer White/Hydroline Drilling;
- 11. Discussion and possible action regarding participation or membership in the Southeast Texas Regional Planning Commission/Jasper County Hazard Mitigation Group;
- 12. Manager's Report to include: Update on GMA 14 and Desired Future Conditions, RKI rule violations, B.J. Jones rule violations, and drought conditions;
- 13. Establish date, time and place of next meeting; and,
- 14. Meeting adjourned.

**New Submission** 

HOME TEXAS REGISTER TEXAS ADMINISTRATIVE CODE

OPEN MEETINGS

### **John Martin**

From:

TexReg@sos.texas.gov

Sent:

Wednesday, April 6, 2022 8:39 AM

To:

John Martin

Subject:

S.O.S. Acknowledgment of Receipt

**Acknowledgment of Receipt** 

Agency: Southeast Texas Groundwater Conservation District

Liaison: John M. Martin

The Office of the Secretary of State has posted

notice of the following meeting:

**Board: Southeast Texas Groundwater Conservation District** 

Committee: Public Hearings / Regular Board Meeting

Date: 04/14/2022 09:45 AM "TRD# 2022001985"

Notice posted: 04/06/22 08:39 AM

Proofread your current open meeting notice at:

http://texreg.sos.state.tx.us/public/pub\_om\_lookup\$.startup?Z\_TRD=2022001985

# Southeast Texas Groundwater Conservation District



**NOTICE** is given that the Board of Directors of the Southeast Texas Groundwater Conservation District will hold a public hearing and monthly board meeting on Thursday April 14, 2022 starting at 9:45 a.m., at the Jasper County Courthouse Annex Building, Emergency Operations Center (2<sup>nd</sup> floor), at 271 East Lamar, Jasper, Texas 75951 in accordance with the Texas Open Meeting Act, Chapter 551 of the Texas Government Code or (as amended).

### Public Hearing 9:45 a.m.

**NOTICE** is given that the Southeast Texas Groundwater Conservation District ("District") will hold a Public Hearing on Thursday April 14, 2022 at 9:45 a.m., at the Jasper County Courthouse Annex Building, Emergency Operations Center (2<sup>nd</sup> floor), at 271 East Lamar, Jasper, Texas 75951. The Public Hearing is to hear comments on the proposed changes to and re-adoption of the District's Management Plan.

**NOTICE** is given that the Southeast Texas Groundwater Conservation District ("District") will hold a Public Hearing on Thursday April 14, 2022 at 9:45 a.m., at the Jasper County Courthouse Annex Building, Emergency Operations Center (2<sup>nd</sup> floor), at 271 East Lamar, Jasper, Texas 75951. The Public Hearing is to hear comments on the proposed changes the District Rules and Rules for Hearings.

The proposed changes to the Management Plan, District Rules, and Rules for Hearings can be reviewed on the District's website at: <a href="https://setgcd.org/rules/">https://setgcd.org/rules/</a> or at the District Office, located at the Jasper County Courthouse Annex Building, 271 East Lamar, Suite 202, Jasper, Texas 75951. Further information can also be obtained by contacting the District at P.O. Box 1407, Jasper, Texas 75951; phone number (409) 383-1577.

### Public Hearing

- 1. Open public hearing;
- Receive public comments regarding proposed changes and re-adoption of the District's Management Plan;
- 3. Receive public comments regarding proposed changes to the District Rules;
- 4. Receive public comments regarding proposed changes to the district's Rules for Hearings; and
- Close public hearing.

### Regular Board Meeting:

The items of business to be considered and transacted during the meeting are as follows:

- 1. Call to order;
- 2. Public comment;

- 3. Discussion and possible action to approve the minutes of the March 10, 2022 Board meeting;
- 4. Discussion and possible action on the monthly Treasurer's Report and approval of payables presented;
- 5. Presentation of the District's 1st Quarter 2022 Investment Report;
- 6. Discussion and possible action regarding the proposed changes to and readoption of the District's Management Plan;
- 7. Discussion and possible action regarding proposed changes to the District Rules;
- 8. Discussion and possible action regarding proposed changes to the District's Rules for Hearings;
- Discussion and possible action regarding two wells registered as exempt domestic wells to Chris Tyre which are being utilized as community wells in violation of District Rules;
- 10. Discussion and possible action regarding District Rule violations by Spencer White/Hydroline Drilling;
- 11. Discussion and possible action regarding participation or membership in the Southeast Texas Regional Planning Commission/Jasper County Hazard Mitigation Group;
- 12. Manager's Report to include: Update on GMA 14 and Desired Future Conditions, RKI rule violations, B.J. Jones rule violations, and drought conditions;
- 13. Establish date, time and place of next meeting; and,
- Meeting adjourned.

These public meetings are available to all persons regardless of disability. If you require special assistance to attend the meeting please contact the Southeast Texas Groundwater Conservation District, (409) 383-1577, at least three working days prior to the meeting so that appropriate arrangements can be made.

John M. Martin General Manager

> DEBBIE NEWMAN, COUNTY CLERK JASPER COUNTY, TEXAS

FILED APR 0 0 2020

DEPLITY

7901

# Southeast Texas Groundwater **Conservation District**

APR 06 2022

NOTICE is given that the Board of Directors of the Southeast Texas Groundwater Conservation District will hold a public hearing and monthly board meeting on Thursday April 14, 2022 starting at 9:45 a.m., at the Jasper County Courthouse Annex Building, Emergency Operations Center (2<sup>nd</sup> floor), at 271 East Lamar, Jasper, Texas 75951 in accordance with the Texas Open Meeting Act. Chapter 551 of the Texas Government Code or (as amended).

### Public Hearing 9:45 a.m.

NOTICE is given that the Southeast Texas Groundwater Conservation District ("District") will hold a Public Hearing on Thursday April 14, 2022 at 9:45 a.m., at the Jasper County Courthouse Annex Building, Emergency Operations Center (2nd floor), at 271 East Lamar, Jasper, Texas 75951. The Public Hearing is to hear comments on the proposed changes to and re-adoption of the District's Management Plan.

NOTICE is given that the Southeast Texas Groundwater Conservation District ("District") will hold a Public Hearing on Thursday April 14, 2022 at 9:45 a.m., at the Jasper County Courthouse Annex Building, Emergency Operations Center (2nd floor), at 271 East Lamar, Jasper, Texas 75951. The Public Hearing is to hear comments on the proposed changes the District Rules and Rules for Hearings.

The proposed changes to the Management Plan, District Rules, and Rules for Hearings can be reviewed on the District's website at: https://setgcd.org/rules/ or at the District Office, located at the Jasper County Courthouse Annex Building, 271 East Lamar, Suite 202, Jasper, Texas 75951. Further information can also be obtained by contacting the District at P.O. Box 1407, Jasper, Texas 75951; phone number (409) 383-1577.

### Public Hearing

- 1. Open public hearing;
- 2. Receive public comments regarding proposed changes and re-adoption of the District's Management Plan;
- 3. Receive public comments regarding proposed changes to the District Rules;
- Receive public comments regarding proposed changes to the district's Rules for 4. Hearings; and
- 5. Close public hearing.

### Regular Board Meeting:

The items of business to be considered and transacted during the meeting are as follows:

- 1. Call to order:
- 2. Public comment:

- 3. Discussion and possible action to approve the minutes of the March 10, 2022 Board meeting;
- Discussion and possible action on the monthly Treasurer's Report and approval of payables presented;
- 5. Presentation of the District's 1st Quarter 2022 Investment Report;
- 6. Discussion and possible action regarding the proposed changes to and readoption of the District's Management Plan;
- 7. Discussion and possible action regarding proposed changes to the District Rules:
- Discussion and possible action regarding proposed changes to the District's Rules for Hearings;
- Discussion and possible action regarding two wells registered as exempt domestic wells to Chris Tyre which are being utilized as community wells in violation of District Rules;
- Discussion and possible action regarding District Rule violations by Spencer White/Hydroline Drilling;
- Discussion and possible action regarding participation or membership in the Southeast Texas Regional Planning Commission/Jasper County Hazard Mitigation Group;
- 12. Manager's Report to include: Update on GMA 14 and Desired Future Conditions, RKI rule violations, B.J. Jones rule violations, and drought conditions;
- 13. Establish date, time and place of next meeting; and,
- 14. Meeting adjourned.

These public meetings are available to all persons regardless of disability. If you require special assistance to attend the meeting please contact the Southeast Texas Groundwater Conservation District, (409) 383-1577, at least three working days prior to the meeting so that appropriate arrangements can be made.

John M. Martin General Manager

# Southeast Texas Groundwater Conservation District

2022 APR -6 PM 3: 34

CONNIE BECTO

**NOTICE** is given that the Board of Directors of the Southeast Texas Groundwater Conservation District will hold a public hearing and monthly board meeting on Thursday April 14, 2022 starting at 9:45 a.m., at the Jasper County Courthouse Annex Building, Emergency Operations Center (2<sup>nd</sup> floor), at 271 East Lamar, Jasper, Texas 75951 in accordance with the Texas Open Meeting Act, Chapter 551 of the Texas Government Code or (as amended).

### Public Hearing 9:45 a.m.

**NOTICE** is given that the Southeast Texas Groundwater Conservation District ("District") will hold a Public Hearing on Thursday April 14, 2022 at 9:45 a.m., at the Jasper County Courthouse Annex Building, Emergency Operations Center (2<sup>nd</sup> floor), at 271 East Lamar, Jasper, Texas 75951. The Public Hearing is to hear comments on the proposed changes to and re-adoption of the District's Management Plan.

**NOTICE** is given that the Southeast Texas Groundwater Conservation District ("District") will hold a Public Hearing on Thursday April 14, 2022 at 9:45 a.m., at the Jasper County Courthouse Annex Building, Emergency Operations Center (2<sup>nd</sup> floor), at 271 East Lamar, Jasper, Texas 75951. The Public Hearing is to hear comments on the proposed changes the District Rules and Rules for Hearings.

The proposed changes to the Management Plan, District Rules, and Rules for Hearings can be reviewed on the District's website at: <a href="https://setgcd.org/rules/">https://setgcd.org/rules/</a> or at the District Office, located at the Jasper County Courthouse Annex Building, 271 East Lamar, Suite 202, Jasper, Texas 75951. Further information can also be obtained by contacting the District at P.O. Box 1407, Jasper, Texas 75951; phone number (409) 383-1577.

# Public Hearing

- 1. Open public hearing;
- 2. Receive public comments regarding proposed changes and re-adoption of the District's Management Plan;
- Receive public comments regarding proposed changes to the District Rules;
- 4. Receive public comments regarding proposed changes to the district's Rules for Hearings; and
- 5. Close public hearing.

# **Regular Board Meeting:**

The items of business to be considered and transacted during the meeting are as follows:

- 1. Call to order;
- Public comment;

- 3. Discussion and possible action to approve the minutes of the March 10, 2022 Board meeting;
- 4. Discussion and possible action on the monthly Treasurer's Report and approval of payables presented;
- 5. Presentation of the District's 1st Quarter 2022 Investment Report;
- 6. Discussion and possible action regarding the proposed changes to and readoption of the District's Management Plan;
- 7. Discussion and possible action regarding proposed changes to the District Rules;
- 8. Discussion and possible action regarding proposed changes to the District's Rules for Hearings;
- 9. Discussion and possible action regarding two wells registered as exempt domestic wells to Chris Tyre which are being utilized as community wells in violation of District Rules;
- 10. Discussion and possible action regarding District Rule violations by Spencer White/Hydroline Drilling;
- 11. Discussion and possible action regarding participation or membership in the Southeast Texas Regional Planning Commission/Jasper County Hazard Mitigation Group;
- 12. Manager's Report to include: Update on GMA 14 and Desired Future Conditions, RKI rule violations, B.J. Jones rule violations, and drought conditions:
- 13. Establish date, time and place of next meeting; and,
- 14. Meeting adjourned.

These public meetings are available to all persons regardless of disability. If you require special assistance to attend the meeting please contact the Southeast Texas Groundwater Conservation District, (409) 383-1577, at least three working days prior to the meeting so that appropriate arrangements can be made.

John M. Martin General Manager

APR 06 2022

# Southeast Texas Groundwater Conservation District By Conservation District Conservation District

**NOTICE** is given that the Board of Directors of the Southeast Texas Groundwater Conservation District will hold a public hearing and monthly board meeting on Thursday April 14, 2022 starting at 9:45 a.m., at the Jasper County Courthouse Annex Building, Emergency Operations Center (2<sup>nd</sup> floor), at 271 East Lamar, Jasper, Texas 75951 in accordance with the Texas Open Meeting Act, Chapter 551 of the Texas Government Code or (as amended).

### Public Hearing 9:45 a.m.

**NOTICE** is given that the Southeast Texas Groundwater Conservation District ("District") will hold a Public Hearing on Thursday April 14, 2022 at 9:45 a.m., at the Jasper County Courthouse Annex Building, Emergency Operations Center (2<sup>nd</sup> floor), at 271 East Lamar, Jasper, Texas 75951. The Public Hearing is to hear comments on the proposed changes to and re-adoption of the District's Management Plan.

**NOTICE** is given that the Southeast Texas Groundwater Conservation District ("District") will hold a Public Hearing on Thursday April 14, 2022 at 9:45 a.m., at the Jasper County Courthouse Annex Building, Emergency Operations Center (2<sup>nd</sup> floor), at 271 East Lamar, Jasper, Texas 75951. The Public Hearing is to hear comments on the proposed changes the District Rules and Rules for Hearings.

The proposed changes to the Management Plan, District Rules, and Rules for Hearings can be reviewed on the District's website at: <a href="https://setgcd.org/rules/">https://setgcd.org/rules/</a> or at the District Office, located at the Jasper County Courthouse Annex Building, 271 East Lamar, Suite 202, Jasper, Texas 75951. Further information can also be obtained by contacting the District at P.O. Box 1407, Jasper, Texas 75951; phone number (409) 383-1577.

# Public Hearing

- Open public hearing;
- 2. Receive public comments regarding proposed changes and re-adoption of the District's Management Plan;
- 3. Receive public comments regarding proposed changes to the District Rules;
- 4. Receive public comments regarding proposed changes to the district's Rules for Hearings; and
- 5. Close public hearing.

# Regular Board Meeting:

The items of business to be considered and transacted during the meeting are as follows:

- 1. Call to order;
- 2. Public comment;

- 3. Discussion and possible action to approve the minutes of the March 10, 2022 Board meeting;
- 4. Discussion and possible action on the monthly Treasurer's Report and approval of payables presented;
- 5. Presentation of the District's 1<sup>st</sup> Quarter 2022 Investment Report;
- 6. Discussion and possible action regarding the proposed changes to and readoption of the District's Management Plan;
- 7. Discussion and possible action regarding proposed changes to the District Rules;
- 8. Discussion and possible action regarding proposed changes to the District's Rules for Hearings;
- 9. Discussion and possible action regarding two wells registered as exempt domestic wells to Chris Tyre which are being utilized as community wells in violation of District Rules;
- 10. Discussion and possible action regarding District Rule violations by Spencer White/Hydroline Drilling;
- 11. Discussion and possible action regarding participation or membership in the Southeast Texas Regional Planning Commission/Jasper County Hazard Mitigation Group;
- 12. Manager's Report to include: Update on GMA 14 and Desired Future Conditions, RKI rule violations, B.J. Jones rule violations, and drought conditions;
- 13. Establish date, time and place of next meeting; and,
- 14. Meeting adjourned.

These public meetings are available to all persons regardless of disability. If you require special assistance to attend the meeting please contact the Southeast Texas Groundwater Conservation District, (409) 383-1577, at least three working days prior to the meeting so that appropriate arrangements can be made.

John M. Martin General Manager

# RESOLUTION OF THE BOARD OF DIRECTORS SOUTHEAST TEXAS GROUNDWATER CONSERVATION DISTRICT

(Management Plan Re-Adoption)

WHEREAS, the SOUTHEAST TEXAS GROUNDWATER CONSERVATION DISTRICT ("District") was created to conserve, protect, and manage the groundwater resources in Jasper, Newton, Hardin, and Tyler Counties, Texas;

WHEREAS, on November 8, 2007, in accordance with Texas Water Code Chapter 36 and 31 Texas Administrative Code §356, the District adopted the Southeast Texas Groundwater Conservation District Management Plan ("Plan");

**WHEREAS**, Texas Water Code, §36.1072(e), and 31 Texas Administrative Code, §356.3, require the District to review and re-adopt the Plan at least once every five years;

WHEREAS, on April 14, 2022, after properly noticing a public hearing for consideration of the Plan, the District held the appropriate public hearing and provided opportunity for the citizens of the District to comment on the Plan prior to its re-adoption by the Board;

**NOW, THEREFORE, BE IT RESOLVED** that the Board of Directors of the Southeast Texas Groundwater Conservation District after reviewing the Plan and making any and all modification necessary, re-adopts the Southeast Texas Groundwater Conservation District Management Plan, a copy of which is attached to this resolution

Adopted: April 14, 2022

Olen Bean, Vice President

Attest:

Bobby Rogers, Secretary/Treasurer

From: John Martin

**Sent:** Thursday, April 14, 2022 1:21 PM

**To:** kholcomb@anra.org

**Subject:** Re-Adopted Management Plan

Attachments: Mgt Plan (Re-Adopted 4-14-2022).pdf

### Hi Kelley,

Hope you are doing well (all things considered). As you are aware, our District has been working through the review and re-adoption process of our Management Plan. One last requirement needed to finish the process of re-adoption is that the District provide the finalized/re-adopted Plan to regional surface water management entities within the District. To that end, please find attached a copy of the Southeast Texas Groundwater Conservation District's Management Plan, Re-Adopted on April 14, 2022.



From: John Martin

Sent:Thursday, April 14, 2022 1:25 PMTo:Scott Hall (scott.hall@Inva.dst.tx.us)Subject:Management Plan Re-AdoptionAttachments:Mgt Plan (Re-Adopted 4-14-2022).pdf

### Hello Scott,

As you are aware, our District has been working through the review and re-adoption process of our Management Plan. One last requirement needed to finish the process of re-adoption is that the District provide the finalized/re-adopted Plan to regional surface water management entities within the District. To that end, please find attached a copy of the Southeast Texas Groundwater Conservation District's Management Plan, Re-Adopted on April 14, 2022.



From: John Martin

**Sent:** Thursday, April 14, 2022 1:22 PM

**To:** David Montagne

**Subject:** Re-Adoption of Management Plan **Attachments:** Mgt Plan (Re-Adopted 4-14-2022).pdf

Mr. Montagne,

As you are aware, our District has been working through the review and re-adoption process of our Management Plan. One last requirement needed to finish the process of re-adoption is that the District provide the finalized/re-adopted Plan to regional surface water management entities within the District. To that end, please find attached a copy of the Southeast Texas Groundwater Conservation District's Management Plan, Re-Adopted on April 14, 2022.



From: John Martin

Sent: Thursday, April 14, 2022 1:34 PM

**To:** Troy Pierce

**Subject:** Management Plan Re-Adoption

Attachments: Mgt Plan (Re-Adopted 4-14-2022).pdf

### Hi Troy,

Hope you week has progressed well. Our District has recently re-adopted its Management Plan and one last requirement needed to finish the process of re-adoption is that the District provide the finalized/re-adopted Plan to regional surface water management entities within the District. My interpretation of that is that we are to provide the Plan to the River Authorities within the District. In an overabundance of caution I am also providing a copy of the Plan to the City of Beaumont. To that end, please find attached a copy of the Southeast Texas Groundwater Conservation District's Management Plan, Re-Adopted on April 14, 2022.



From: John Martin

Sent:Thursday, April 14, 2022 2:01 PMTo:eldon.franco@colmesneilisd.netSubject:Management Plan Re-AdoptionAttachments:Mgt Plan (Re-Adopted 4-14-2022).pdf

Mr. Franco,

Our District has recently re-adopted its Management Plan and one last requirement needed to finish the process of re-adoption is that the District provide the finalized/re-adopted Plan to regional surface water management entities within the District. My interpretation of that is that we are to provide the Plan to the River Authorities within the District. In an overabundance of caution, I am also providing a copy of the Plan to the Colmesneil ISD as the Texas Water Development Board lists you as a surface water entity within our District. To that end, please find attached a copy of the Southeast Texas Groundwater Conservation District's Management Plan, Re-Adopted on April 14, 2022.

Should you have any questions, please do not hesitate to contact me.



From: John Martin

**Sent:** Thursday, April 14, 2022 1:44 PM

**To:** ct.fplwcid@gmail.com

**Subject:** Management Plan Re-Adoption **Attachments:** Mgt Plan (Re-Adopted 4-14-2022).pdf

Dear Mr. Thompson,

Our District has recently re-adopted its Management Plan and one last requirement needed to finish the process of re-adoption is that the District provide the finalized/re-adopted Plan to regional surface water management entities within the District. My interpretation of that is that we are to provide the Plan to the River Authorities within the District. In an overabundance of caution, I am also providing a copy of the Plan to Frog Lake Pond WCID. To that end, please find attached a copy of the Southeast Texas Groundwater Conservation District's Management Plan, Re-Adopted on April 14, 2022.

Should you have any questions, please do not hesitate to contact me.



From: John Martin

**Sent:** Thursday, April 14, 2022 1:49 PM

**To:** President@LAWCID.org

**Subject:** Management Plan Re-Adoption

**Attachments:** Mgt Plan (Re-Adopted 4-14-2022).pdf

Mr. Wilson,

Our District has recently re-adopted its Management Plan and one last requirement needed to finish the process of re-adoption is that the District provide the finalized/re-adopted Plan to regional surface water management entities within the District. My interpretation of that is that we are to provide the Plan to the River Authorities within the District. In an overabundance of caution, I am also providing a copy of the Plan to the Lake Amanda WCID #1. To that end, please find attached a copy of the Southeast Texas Groundwater Conservation District's Management Plan, Re-Adopted on April 14, 2022.

Should you have any questions, please do not hesitate to contact me.

