Appendix D-3 | D-3.1

Table 12 – Potential Flood Management EvaluationsIdentified by RFPG

FME ID	FME Name	Description	Associated Goals	Counties	HUC8s	HUC12s	Watershed Name	Study Type	FME Area (sqmi)	Flood Risk Type (Riverine, Coastal, Urban, Playa Other)	Sponsor	Entities with Oversight	Emergency Need (Y/N)	Estimated Study Cost (\$)	Potential Funding Sources and Amount	Estimated number of structures at flood risk	Residential structures at flood risk	Estimated Population at flood risk		Number of low water crossings at flood risk (#)	road closuros	Estimated length of roads at flood risk (Miles)	Estimated active farm & ranch land at flood risk (acres)	Existing or Anticipated Models (year)	Existing or Anticipated Maps (year)
011000001	Borger City Drainage Master Plan	Perform H&H modeling, develop conceptual alternatives and OPCC, and rank projects; selected based on HMAPs	01000001, 01000002, 01000005, 01000006	Hutchinson	11090106	110901060106, 110901060107, 110901060109, 110901060204	Middle Canadian-Spring	Watershed Planning	8.6	Riverine	Borger	Hutchinson, Panhandle Regional Planning Commission, Red River Authority of Texas, Canadian River Municipal Water Authority, Borger	No	\$250,000	None	147	0	416	2	0	0	5.0	12.6	None	None
011000002	Clay County FIS	Perform flood insurance study for the county and develop regulatory mapping	01000001, 01000002	Clay	11130102, 11130201, 11130206, 11130209	-	Blue-China, Farmers-Mud, Wichita, Wichita	Watershed Planning	985.0	Riverine	Clay	Montague, Clay, Wichita, Archer, Nortex Regional Planning Commission, Red River Authority of Texas, Wichita County Water Improvement District 2, Henrietta, Petrolia, Bellevue, Byers, Dean, Windthorst, Scotland, Jolly	No	\$1,169,000	None	128	0	265	0	64	122	63.9	94,917.6	2021	2012
011000003	Foard County FIS	Perform flood insurance study for the county and develop regulatory mapping	01000001, 01000002	Foard	11130105, 11130204, 11130207	-	Pease, North Wichita, Southern Beaver	Watershed Planning	703.1	Riverine and Playa	Foard	Foard, Cottle, Wilbarger, Hardeman, Knox, King, Baylor, Nortex Regional Planning Commission, South Plains Association of Governments, West Central Texas Council of Governments, Red River Authority of Texas, Greenbelt Municipal & Industrial Water Authority, Crowell		\$749,000	None	23	3	10	0	4	5	35.8	58,148.1	1982	1982
011000004	Cottle County FIS	Perform flood insurance study for the county and develop regulatory mapping	01000001, 01000002	Cottle	11130101, 11130103, 11130104, 11130105, 11130204	-	Groesbeck-Sandy, North Pease, Middle Pease, Pease, North Wichita	Watershed Planning	899.7	Riverine and Playa	Cottle	Foard, Cottle, Motley, Hardeman, King, Dickens, Childress, Hall, Nortex Regional Planning Commission, Panhandle Regional Planning Commission, South Plains Association of Governments, Red River Authority of Texas, Greenbelt Municipal & Industrial Water Authority, Paducah	No	\$926,000	None	7	1	3	0	5	5	33.5	71,380.7	None	None
011000005	Motley County FIS	Perform flood insurance study for the county and develop regulatory mapping	01000001, 01000002	Motley	11130103, 11130104, 11130204	-	North Pease, Middle Pease, North Wichita	Watershed Planning	988.0	Riverine and Playa	Motley	Cottle, Motley, Floyd, King, Dickens, Crosby, Hall, Briscoe, Nortex Regional Planning Commission, Panhandle Regional Planning Commission, South Plains Association of Governments, Red River Authority of Texas, Matador Water District, Greenbelt Municipal & Industrial Water Authority, Matador, Roaring Springs	No	\$974,000	None	114	3	102	0	6	6	22.5	80,008.1	1987	1987
011000006	Floyd County FIS	Perform flood insurance study for the county and develop regulatory mapping	01000001, 01000002	Floyd	11130103, 11130104	-	North Pease, Middle Pease	Watershed Planning	583.9	Riverine and Playa	Floyd	Motley, Floyd, Hale, Dickens, Crosby, Briscoe, Swisher, Panhandle Regional Planning Commission, South Plains Association of Governments, Red River Authority of Texas, Brazos River Authority, Lockney	No	\$1,115,000	None	35	3	22	0	10	37	76.6	26,594.5	2007	2007
011000007	Wilbarger County FIS	Perform flood insurance study for the county and develop regulatory mapping	01000001, 01000002	Wilbarger	11130101, 11130102, 11130105, 11130206, 11130207	-	Groesbeck-Sandy, Blue-China, Pease, Wichita, Southern Beaver	Watershed Planning	975.5	Riverine	Wilbarger	Wichita, Foard, Wilbarger, Hardeman, Baylor, Archer, Nortex Regional Planning Commission, Red River Authority of Texas, Greenbelt Municipal & Industrial Water Authority, Electra, Vernon	No	\$983,000	None	132	29	520	2	39	45	87.6	101,721.1	2001	2001
011000008	Hardeman County FIS	Perform flood insurance study for the county and develop regulatory mapping	01000001, 01000002	Hardeman	11120105, 11130101, 11130105	-	Lower Prairie Dog Town Fork Red, Groesbeck-Sandy, Pease		695.6	Riverine and Playa	Hardeman	Foard, Cottle, Wilbarger, Hardeman, Childress, Nortex Regional Planning Commission, Panhandle Regional Planning Commission, Red River Authority of Texas, Greenbelt Municipal & Industrial Water Authority, Chillicothe, Quanah	No	\$678,000	None	43	3	133	0	6	6	54.3	59,006.8	1982	1982
011000009	Knox County FIS	Perform flood insurance study for the county and develop regulatory mapping	01000001, 01000002	Кпох	11130204, 11130205, 11130206	111302040206, 111302040302, 111302040302, 111302040303, 111302040305, 111302040305, 111302040306, 111302050206, 111302050206, 111302050207, 111302050207, 111302050207, 111302050207, 111302050103	North Wichita, South Wichita, Wichita	Watershed Planning	421.0	Riverine and Playa	Кпох	Foard, Knox, King, Baylor, Nortex Regional Planning Commission, South Plains Association of Governments, West Central Texas Council of Governments, Red River Authority of Texas, Brazos River Authority, Knox County WCID 1	No	\$873,000	None	7	0	3	0	0	0	5.2	42,191.0	None	None
011000010	King County FIS	Perform flood insurance study for the county and develop regulatory mapping	01000001, 01000002	King	11130204, 11130205	111302040102, 111302040103, 111302040108, 111302040108, 111302040206, 111302040206, 111302050102, 111302050103, 111302050105, 111302050106, 111302050106, 111302050107, 111302050202, 111302050202, 111302050203, 111302050204	North Wichita, South Wichita	Watershed Planning	575.6	Riverine and Playa	King	Foard, Cottle, Motley, Knox, King, Dickens, Nortex Regional Planning Commission, South Plains Association of Governments, West Central Texas Council of Governments, Red River Authority of Texas, Brazos River Authority, Greenbelt Municipal & Industrial Water Authority	No	\$955,000	None	10	2	7	0	1	1	10.7	46,809.7	None	None
011000011	Dickens County FIS	Perform flood insurance study for the county and develop regulatory mapping	01000001, 01000002	Dickens	11130104, 11130204, 11130205	111301040202, 111301040202, 111301040203, 111301040207, 111301040207, 111301040207, 111301040209, 111301040301, 111301040303, 111301040303, 111302040102, 111302050101, 111302050103, 111302050105	Middle Pease, North Wichita, South Wichita	Watershed Planning	330.9	Riverine and Playa	Dickens	Cottle, Motley, Floyd, King, Dickens, Crosby, Nortex Regional Planning Commission, South Plains Association of Governments, Red River Authority of Texas, Brazos River Authority, Dickens County WCID 1	No	\$920,000	None	14	0	13	0	1	1	15.0	23,267.2	None	None
011000012	Baylor County FIS	Perform flood insurance study for the county and develop regulatory mapping	01000001, 01000002	Baylor	11130204, 11130206, 11130207, 11130209	-	North Wichita, Wichita, Southern Beaver, Southern Beaver	Watershed Planning	506.1	Riverine and Playa	Baylor	Wichita, Foard, Wilbarger, Knox, Baylor, Archer, Nortex Regional Planning Commission, West Central Texas Council of Governments, Red River Authority of Texas, Brazos River Authority, Seymour	No	\$912,000	None	64	6	21	0	0	0	3.9	45,083.9	None	None

FME ID	FME Name	Description	Associated Goals	Counties	HUC8s	HUC12s	Watershed Name	Study Type	FME Area (sqmi)	Flood Risk Type (Riverine, Coastal, Urban, Playa Other)	Sponsor	Entities with Oversight	Emergency Need (Y/N)	Estimated Study Cost (\$)	Potential Funding Sources and Amount	Estimated number of structures at flood risk	Residential structures at flood risk	Estimated Population at flood risk	Critical facilities at flood risk (#)	Number of low water crossings at flood risk (#)	Estimated number of road closures (#)	Estimated length of roads at flood risk (Miles)	Estimated active farm & ranch land at flood risk (acres)	Existing or Anticipated Models (year)	Existing or Anticipated Maps (year)
011000013	Carson County FIS	Perform flood insurance study for the county and develop regulatory mapping	01000001, 01000002	Carson	11090105, 11090106, 11120103, 11120201, 11120301	-	Lake Meredith, Middle Canadian-Spring, Upper Prairie Dog Town Fork Red, Upper Salt Fork Red, Upper North Fork Red	Watershed Planning	925.2	Riverine and Playa	Carson	Carson, Potter, Roberts, Hutchinson, Moore, Donley, Armstrong, Randall, Gray, Panhandle Regional Planning Commission, Red River Authority of Texas, Palo Duro River Authority, White Deer, Skellytown, Panhandle, Groom	No	\$826,000	None	87	43	190	4	10	12	35.6	43,317.9	1985	1985
011000014	Oldham County FIS	Perform flood insurance study for the county and develop regulatory mapping	01000001, 01000002	Oldham	11080006, 11090101, 11090102, 11090105, 11120102	-	Upper Canadian-Ute Reservoir, Middle Canadian- Trujillo, Punta de Agua, Lake Meredith, Palo Duro	Watershed Planning	1502.8	Riverine and Playa	Oldham	Potter, Oldham, Moore, Hartley, Randall, Deaf Smith, Panhandle Regional Planning Commission, Red River Authority of Texas, Llano Estacado Water District, Adrian, Vega	No	\$1,447,000	None	25	0	42	1	30	30	9.4	95,133.6	None	1975
011000015	Hemphill County FIS	Perform flood insurance study for the county and develop regulatory mapping	01000001, 01000002	Hemphill	11090106, 11090201, 11100203, 11120302, 11130301	-	Middle Canadian-Spring, Lower Canadian-Deer, Lower Wolf, Middle North Fork Red, Washita Headwaters		914.0	Riverine and Playa	Hemphill	Hemphill, Roberts, Wheeler, Gray, Lipscomb, Panhandle Regional Planning Commission, Red River Authority of Texas, Wheeler County Water Supply District, Canadian	No	\$887,000	None	101	0	76	0	6	6	29.6	77,405.3	1988	1988
011000016	Roberts County FIS	Perform flood insurance study for the county and develop regulatory mapping	01000001, 01000002	Roberts	11090106, 11120302, 11130301	-	Middle Canadian-Spring, Middle North Fork Red, Washita Headwaters	Watershed Planning	925.4	Riverine and Playa	Roberts	Carson, Hemphill, Roberts, Hutchinson, Wheeler, Gray, Lipscomb, Ochiltree, Hansford, Panhandle Regional Planning Commission, Red River Authority of Texas, Roberts County FWSD 1, Miami	No	\$870,000	None	90	1	55	2	5	5	20.6	91,030.6	None	None
011000017	Hutchinson County FIS	Perform flood insurance study for the county and develop regulatory mapping	01000001, 01000002	Hutchinson	11090105, 11090106, 11100104, 11100202	-	Lake Meredith, Middle Canadian-Spring, Palo Duro, Palo Duro	Watershed Planning	896.9	Riverine and Playa	Hutchinson	Carson, Roberts, Hutchinson, Moore, Sherman, Ochiltree, Hansford, Panhandle Regional Planning Commission, Red River Authority of Texas, Canadian River Municipal Water Authority, Palo Duro River Authority, Borger, Fritch, Sanford, Stinnett	No	\$895,000	None	428	0	587	2	10	10	29.9	70,012.0	None	1978
011000018	Moore County FIS	Perform flood insurance study for the county and develop regulatory mapping	01000001, 01000002	Moore	11090105, 11100104	-	Lake Meredith, Palo Duro	Watershed Planning	911.5	Riverine and Playa	Moore	Carson, Potter, Oldham, Hutchinson, Moore, Hartley, Sherman, Dallam, Hansford, Panhandle Regional Planning Commission, Red River Authority of Texas, Palo Duro River Authority, Cactus, Dumas, Sunray, Fritch	No	\$835,000	None	75	27	228	4	10	13	28.7	38,661.2	1986	1986
011000019	Hartley County FIS	Perform flood insurance study for the county and develop regulatory mapping	01000001, 01000002	Hartley	11090101, 11090102, 11090103, 11090104, 11090105, 11100103, 11100104	-	Middle Canadian-Trujillo, Punta de Agua, Rita Blanca, Carrizo, Lake Meredith, Coldwater, Palo Duro	Watershed Planning	1466.1	Riverine and Playa	Hartley	Oldham, Moore, Hartley, Sherman, Dallam, Panhandle Regional Planning Commission, Red River Authority of Texas, Channing, Dalhart	No	\$1,361,000	None	111	65	209	5	61	63	83.2	91,162.9	1991	1991
011000020	Childress County FIS	Perform flood insurance study for the county and develop regulatory mapping	01000001, 01000002	Childress	11120105, 11130101, 11130103, 11130105	-	Lower Prairie Dog Town Fork Red, Groesbeck-Sandy, North Pease, North Pease	Watershed Planning	713.1	Riverine and Playa	Childress	Cottle, Hardeman, Childress, Hall, Collingsworth, Nortex Regional Planning Commission, Panhandle Regional Planning Commission, Red River Authority of Texas, Greenbelt Municipal & Industrial Water Authority, Childress	No	\$711,000	None	47	17	56	1	8	8	52.3	65,435.9	1987	1987
011000021	Hall County FIS	Perform flood insurance study for the county and develop regulatory mapping	01000001, 01000002	Hall	11120103, 11120105, 11130103	-	Upper Prairie Dog Town Fork Red, Lower Prairie Dog Town Fork Red, North Pease	Watershed Planning	903.4	Riverine and Playa	Hall	Cottle, Motley, Childress, Hall, Briscoe, Collingsworth, Donley, Nortex Regional Planning Commission, Panhandle Regional Planning Commission, South Plains Association of Governments, Red River Authority of Texas, Greenbelt Municipal & Industrial Water Authority, Lakeview, Memphis, Estelline, Turkey	No	\$892,000	None	66	11	37	5	22	22	73.8	90,608.2	1985	1985
011000022	Briscoe County FIS	Perform flood insurance study for the county and develop regulatory mapping	01000001, 01000002	Briscoe	11120103, 11120104, 11120105, 11130103	-	Upper Prairie Dog Town Fork Red, Tule, Lower Prairie Dog Town Fork Red, Lower Prairie Dog Town Fork Red		901.4	Riverine and Playa	Briscoe	Motley, Floyd, Hall, Briscoe, Swisher, Donley, Armstrong, Panhandle Regional Planning Commission, South Plains Association of Governments, Red River Authority of Texas, Mackenzie Municipal Water Authority, Greenbelt Municipal & Industrial Water Authority, Quitaque, Silverton	No	\$902,000	None	36	0	23	0	2	2	45.1	64,354.2	None	1976
011000023	Swisher County FIS	Perform flood insurance study for the county and develop regulatory mapping	01000001, 01000002	Swisher	11120103, 11120104, 11130103	-	Upper Prairie Dog Town Fork Red, Tule, North Pease	Watershed Planning	827.5	Riverine and Playa	Swisher	Floyd, Hale, Briscoe, Swisher, Castro, Armstrong, Randall, Panhandle Regional Planning Commission, South Plains Association of Governments, Red River Authority of Texas, Brazos River Authority, Mackenzie Municipal Water Authority, Tulia, Kress, Happy	No	\$929,000	None	57	21	53	0	11	15	203.7	40,120.9	1987	1987
011000024	Castro County FIS	Perform flood insurance study for the county and develop regulatory mapping	01000001, 01000002	Castro	11120101, 11120104	111201010406, 111201010407, 111201010505, 111201040101, 111201040102, 111201040103, 111201040104, 111201040201, 111201040201, 111201040204, 111201040203, 111201040303, 111201040303, 111201040303, 11120104040401, 11120104040402	Tierra Blanca, Tule	Watershed Planning	447.3	Riverine and Playa	Castro	Swisher, Castro, Parmer, Randall, Deaf Smith, Panhandle Regional Planning Commission, Red River Authority of Texas, Brazos River Authority, Nazareth	No	\$873,000	None	44	3	26	0	8	53	74.3	19,990.0	None	1977
011000025	Parmer County FIS	Perform flood insurance study for the county and develop regulatory mapping	01000001, 01000002	Parmer	11120101, 11120104	111201040402 111201010201, 111201010204, 111201010401, 111201010401, 111201010401, 111201010404, 111201010405, 111201010407, 111201010407, 111201010505, 111201040102	Tierra Blanca, Tule	Watershed Planning	331.4	Riverine and Playa	Parmer	Castro, Parmer, Deaf Smith, Panhandle Regional Planning Commission, Red River Authority of Texas, Brazos River Authority, Friona	No	\$789,000	None	86	51	107	0	5	11	65.7	13,564.5	1985	1985

FME ID	FME Name	Description	Associated Goals	Counties	HUC8s	HUC12s	Watershed Name	Study Type	FME Area (sqmi)	Flood Risk Type (Riverine, Coastal, Urban, Playa Other)	Sponsor	Entities with Oversight	Emergency Need (Y/N)	Estimated Study Cost (\$)	Potential Funding Sources and Amount	Estimated number of structures at flood risk	Residential structures at flood risk			Number of low water crossings at flood risk (#)	Estimated number of road closures (#)	Estimated length of roads at flood risk (Miles)	Estimated active farm & ranch land at flood risk (acres)	Existing or Anticipated Models (year)	Existing or Anticipated Maps (year)
011000026	Collingsworth County FIS	Perform flood insurance study for the county and develop regulatory mapping	01000001, 01000002	Collingsworth	11120105, 11120202, 11120304, 11130101	-	Lower Prairie Dog Town Fork Red, Lower Salt Fork Red, Elm Fork Red, Elm Fork Red	Watershed Planning	919.2	Riverine	Collingsworth	Childress, Hall, Collingsworth, Donley, Wheeler, Gray, Panhandle Regional Planning Commission, Red River Authority of Texas, Wheeler County Water Supply District, Greenbelt Municipal & Industrial Water Authority, Dodson, Wellington	No	\$909,000	None	105	15	107	5	5	5	65.5	75,245.9	1989	1989
011000027	Donley County FIS	Perform flood insurance study for the county and develop regulatory mapping	01000001, 01000002	Donley	11120103, 11120105, 11120201, 11120202, 11120301, 11120304	-	Upper Prairie Dog Town Fork Red, Lower Prairie Dog Town Fork Red, Upper Salt Fork Red, Lower Salt Fork Red, Upper North Fork Red, Elm Fork Red	Watershed Planning	933.0	Riverine and Playa	Donley	Carson, Hall, Briscoe, Collingsworth, Donley, Armstrong, Wheeler, Gray, Panhandle Regional Planning Commission, Red River Authority of Texas, Greenbelt Municipal & Industrial Water Authority, Hedley, Clarendon, Howardwick	No	\$957,000	None	219	18	525	2	9	9	46.1	76,552.2	1986	1986
011000028	Armstrong County FIS	Perform flood insurance study for the county and develop regulatory mapping	01000001, 01000002	Armstrong	11120103, 11120201, 11120301	-	Upper Prairie Dog Town Fork Red, Upper Salt Fork Red, Upper North Fork Red	Watershed Planning	912.0	Riverine and Playa	Armstrong	Carson, Potter, Briscoe, Swisher, Donley, Armstrong, Randall, Gray, Panhandle Regional Planning Commission, Red River Authority of Texas, Greenbelt Municipal & Industrial Water Authority, Claude	No	\$863,000	None	24	0	13	0	14	27	25.4	56,990.5	None	1976
011000029	Deaf Smith County FIS	Perform flood insurance study for the county and develop regulatory mapping	01000001, 01000002	Deaf Smith	11090101, 11120101, 11120102, 11120104	-	Middle Canadian-Trujillo, Tierra Blanca, Palo Duro, Palo Duro	Watershed Planning	1497.9	Riverine and Playa	Deaf Smith	Potter, Oldham, Castro, Parmer, Randall, Deaf Smith, Panhandle Regional Planning Commission, Red River Authority of Texas, Llano Estacado Water District, Deaf Smith County FWSD 1, Hereford	No	\$1,283,000	None	120	45	271	0	18	25	76.4	54,135.3	1988	1988
011000030	Wheeler County FIS	Perform flood insurance study for the county and develop regulatory mapping	01000001, 01000002	Wheeler	11120202, 11120301, 11120302, 11120304, 11130301	-	Lower Salt Fork Red, Upper North Fork Red, Middle North Fork Red, Elm Fork Red, Washita Headwaters	Watershed Planning	916.0	Riverine and Playa	Wheeler	Hemphill, Roberts, Collingsworth, Donley, Wheeler, Gray, Panhandle Regional Planning Commission, Red River Authority of Texas, Wheeler County Water Supply District, Greenbelt Municipal & Industrial Water Authority, Mobeetie, Shamrock, Wheeler	No	\$892,000	None	191	71	210	4	4	4	65.1	70,022.0	2007	2007
011000031	Sherman County FIS	Perform flood insurance study for the county and develop regulatory mapping	01000001, 01000002	Sherman	11100101, 11100103, 11100104	-	Upper Beaver, Coldwater, Palo Duro	Watershed Planning	926.1	Riverine and Playa	Sherman	Hutchinson, Moore, Hartley, Sherman, Dallam, Hansford, Panhandle Regional Planning Commission, Red River Authority of Texas, Palo Duro River Authority, Cactus, Stratford, Texhoma	No	\$838,000	None	21	0	26	3	9	10	56.7	44,312.8	None	None
011000032	Dallam County FIS	Perform flood insurance study for the county and develop regulatory mapping	01000001, 01000002	Dallam	11090102, 11090103, 11090104, 11100101, 11100103, 11100104	-	Punta de Agua, Rita Blanca, Carrizo, Upper Beaver, Coldwater, Palo Duro	Watershed Planning	1510.5	Riverine and Playa	Dallam	Moore, Hartley, Sherman, Dallam, Panhandle Regional Planning Commission, Red River Authority of Texas, Dalhart, Texline	No	\$1,297,000	None	890	656	1,401	2	22	22	177.9	91,033.8	1991	1991
011000033	Lipscomb County FIS	Perform flood insurance study for the county and develop regulatory mapping	01000001, 01000002	Lipscomb	11090106, 11090201, 11100201, 11100202, 11100203	-	Middle Canadian-Spring, Lower Canadian-Deer, Lower Beaver, Upper Wolf, Lower Wolf	Watershed Planning	936.3	Riverine and Playa	Lipscomb	Hemphill, Roberts, Lipscomb, Ochiltree, Panhandle Regional Planning Commission, Red River Authority of Texas, Follett, Darrouzett, Higgins, Booker	No	\$924,000	None	100	9	78	0	6	6	20.3	66,275.2	1990	1990
011000034	Ochiltree County FIS	Perform flood insurance study for the county and develop regulatory mapping	01000001, 01000002	Ochiltree	11090106, 11100102, 11100104, 11100201, 11100202	-	Middle Canadian-Spring, Middle Beaver, Palo Duro, Lower Beaver, Upper Wolf	Watershed Planning	922.5	Riverine and Playa	Ochiltree	Roberts, Hutchinson, Lipscomb, Ochiltree, Hansford, Panhandle Regional Planning Commission, Red River Authority of Texas, Palo Duro River Authority, Booker, Perryton	No	\$859,000	None	369	161	533	1	1	1	30.9	48,149.9	1990	1990
011000035	Hansford County FIS	Perform flood insurance study for the county and develop regulatory mapping	01000001, 01000002	Hansford	11090106, 11100103, 11100104, 11100202	-	Middle Canadian-Spring, Coldwater, Palo Duro, Palo Duro	Watershed Planning	923.9	Riverine and Playa	Hansford	Roberts, Hutchinson, Moore, Sherman, Ochiltree, Hansford, Panhandle Regional Planning Commission, Red River Authority of Texas, Palo Duro River Authority, Spearman, Gruver	No	\$841,000	None	38	5	36	9	19	19	16.0	44,978.1	1987	1987
011000036	Cooke County FIS	Update flood insurance study for the county and develop regulatory mapping	01000001, 01000002	Cooke	11130201	111302010508, 111302010701, 111302010702, 111302010703, 111302010704, 111302010705, 111302010707, 111302010708	Farmers-Mud	Watershed Planning	177.1	Riverine	Cooke	Cooke, Montague, Nortex Regional Planning Commission, Texoma Council of Governments, Red River Authority of Texas, Greater Texoma Utility Authortiy, Gainesville, Lindsay	No	\$917,000	None	54	25	81	0	13	40	8.4	20,721.5	2021	2008
011000037	Montague County FIS	Update flood insurance study for the county and develop regulatory mapping	01000001, 01000002	Montague	11130201, 11130209, 12030103	-	Farmers-Mud, Little Wichita, Elm Fork Trinity	Watershed Planning	529.4	Riverine	Montague	Cooke, Montague, Clay, Nortex Regional Planning Commission, Texoma Council of Governments, Red River Authority of Texas, Clear Creek Watershed Authority, Farmers Creek Watershed Authority, Bowie Water Supply District, St. Jo, Bowie, Nocona	No	\$981,000	None	255	150	375	0	53	136	36.6	49,721.0	2021	2011
011000038	Wichita County FIS	Update flood insurance study for the county and develop regulatory mapping	01000001, 01000002	Wichita	11130102, 11130206, 11130207, 11130209	-	Blue-China, Wichita, Southern Beaver, Southern Beaver	Watershed Planning	617.3	Riverine and Playa	Wichita	Clay, Wichita, Wilbarger, Baylor, Archer, Nortex Regional Planning Commission, Red River Authority of Texas, Archer County MUD 1, Wichita County Water Improvement District 2, Burkburnett, Electra, Pleasant Valley, Iowa Park, Wichita Falls, Cashion Community, Lakeside City	No	\$643,000	None	3,986	2,926	10,515	72	170	267	193.1	49,700.4	1989	2010
011000039	Hale County FIS	Update flood insurance study for the county and develop regulatory mapping	01000001, 01000002	Hale	11120104, 11130103	111201040602, 111301030202	Tule, North Pease	Watershed Planning	7.0	Riverine and Playa	Hale	Floyd, Hale, Swisher, Panhandle Regional Planning Commission, South Plains Association of Governments, Red River Authority of Texas, Brazos River Authority	No	\$1,076,000	None	0	0	0	0	0	0	2.5	228.9	2009	2011
011000040	Potter County FIS	Update flood insurance study for the county and develop regulatory mapping	01000001, 01000002	Potter	11090105, 11120102, 11120103, 11120301	-	Lake Meredith, Palo Duro, Upper Prairie Dog Town Fork Red, Upper Prairie Dog Town Fork Red		922.8	Riverine and Playa	Potter	Carson, Potter, Oldham, Moore, Armstrong, Randall, Deaf Smith, Panhandle Regional Planning Commission, Red River Authority of Texas, Canadian River Municipal Water Authority, Palo Duro River Authority, Llano Estacado Water District, Potter County FWSD 1, Amarillo, Bishop Hills	No	\$929,000	None	1,083	812	7,035	13	14	14	79.0	53,184.3	2006	2010
011000041	Randall County FIS	Update flood insurance study for the county and develop regulatory mapping	01000001, 01000002	Randall	11090105, 11120101, 11120102, 11120103, 11120104, 11120301	-	Lake Meredith, Tierra Blanca, Palo Duro, Upper Prairie Dog Town Fork Red, Tule, Upper North Fork Red	Watershed Planning	922.3	Riverine and Playa	Randall	Carson, Potter, Oldham, Swisher, Castro, Armstrong, Randall, Deaf Smith, Panhandle Regional Planning Commission, Red River Authority of Texas, Canadian River Municipal Water Authority, Llano Estacado Water District, Randall County MUD 1, Amarillo, Happy, Palisades, Timbercreek Canyon, Canyon, Lake Tanglewood	No	\$872,000	None	1,781	1,476	4,663	21	20	20	152.7	32,847.9	2006	2010
011000042	Gray County FIS	Update flood insurance study for the county and develop regulatory mapping	01000001, 01000002	Gray	11090106, 11120201, 11120301, 11120302, 11120304, 11130301	-	Middle Canadian-Spring, Upper Salt Fork Red, Upper North Fork Red, Middle North Fork Red, Elm Fork Red, Washita Headwaters	Watershed Planning	930.6	Riverine and Playa	Gray	Carson, Hemphill, Roberts, Collingsworth, Donley, Armstrong, Wheeler, Gray, Panhandle Regional Planning Commission, Red River Authority of Texas, Canadian River Municipal Water Authority, Wheeler County Water Supply District, Gray County MUD 1, Greenbelt Municipal & Industrial Water Authority, Pampa, Lefors, McLean	No	\$908,000	None	295	161	1,104	2	14	14	49.4	63,862.6	2009	2010

FME ID	FME Name	Description	Associated Goals	Counties	HUC8s	HUC12s	Watershed Name	Study Type	FME Area (sqmi)	Flood Risk Type (Riverine, Coastal, Urban, Playa Other)	Sponsor	Entities with Oversight	Emergency Need (Y/N)	Estimated Study Cost (\$)	Potential Funding Sources and Amount	Estimated number of structures at flood risk	Residential structures at flood risk	Estimated Population at flood risk		Number of low water crossings at flood risk (#)	Estimated number of road closures (#)	Estimated length of roads at flood risk (Miles)	Estimated active farm & ranch land at flood risk (acres)	Existing or Anticipated Models (year)	Existing or Anticipated Maps (year)
011000043	Cooke County Drainage Master Plan	Perform H&H modeling, develop conceptual alternatives and OPCC, and rank projects; selected based on HMAPs	01000001, 01000002, 01000005, 01000006	Cooke	11130201	111302010508, 111302010701, 111302010702, 111302010703, 111302010704, 111302010705, 111302010707, 111302010708	Farmers-Mud	Watershed Planning	177.1	Riverine	Cooke	Cooke, Montague, Nortex Regional Planning Commission, Texoma Council of Governments, Red River Authority of Texas, Greater Texoma Utility Authortiy, Gainesville, Lindsay	No	\$500,000	None	54	25	81	0	13	40	8.4	20,721.5	2021	2008
011000044	Montague County Drainage Master Plan	Perform H&H modeling, develop conceptual alternatives and OPCC, and rank projects; selected based on HMAPs	01000001, 01000002, 01000005, 01000006	Montague	11130201, 11130209, 12030103	-	Farmers-Mud, Little Wichita, Elm Fork Trinity	Watershed Planning	529.4	Riverine	Montague	Cooke, Montague, Clay, Nortex Regional Planning Commission, Texoma Council of Governments, Red River Authority of Texas, Clear Creek Watershed Authority, Farmers Creek Watershed Authority, Bowie Water Supply District, St. Jo, Bowie, Nocona	No	\$500,000	None	255	150	375	0	53	136	36.6	49,721.0	2021	2011
011000045	Floyd County Drainage Master Plan	Perform H&H modeling, develop conceptual alternatives and OPCC, and rank projects; survey responses report issues with rivers, creeks, tributaries, and functioning floodplains	01000001, 01000002, 01000005, 01000006	Floyd	11130103, 11130104	-	North Pease, Middle Pease	Watershed Planning	583.9	Riverine and Playa	Floyd	Motley, Floyd, Hale, Dickens, Crosby, Briscoe, Swisher, Panhandle Regional Planning Commission, South Plains Association of Governments, Red River Authority of Texas, Brazos River Authority, Lockney	No	\$500,000	None	35	3	22	0	10	37	76.6	26,594.5	None	None
011000046	Wilbarger County Drainage Master Plan	Perform H&H modeling, develop conceptual alternatives and OPCC, and rank projects; selected based on HMAPs	01000001, 01000002, 01000005, 01000006	Wilbarger	11130101, 11130102, 11130105, 11130206, 11130207	-	Groesbeck-Sandy, Blue-China, Pease, Wichita, Southern Beaver	Watershed Planning	975.5	Riverine	Wilbarger	Wichita, Foard, Wilbarger, Hardeman, Baylor, Archer, Nortex Regional Planning Commission, Red River Authority of Texas, Greenbelt Municipal & Industrial Water Authority, Electra, Vernon	No	\$500,000	None	132	29	520	2	39	45	87.6	101,721.1	None	None
011000047	Dickens County Drainage Master Plan	Perform H&H modeling, develop conceptual alternatives and OPCC, and rank projects; survey responses report issues with rivers, creeks, tributaries, and functioning floodplains	01000001, 0100002, 0100005, 01000005	Dickens	11130104, 11130204, 11130205	111301040202, 111301040206, 111301040206, 111301040206, 111301040208, 111301040209, 111301040210, 111301040303, 111302040101, 111302040101, 111302050102, 111302050102, 111302050105	Middle Pease, North Wichita, South Wichita	Watershed Planning	330.9	Riverine and Playa	Dickens	Cottle, Motley, Floyd, King, Dickens, Crosby, Nortex Regional Planning Commission, South Plains Association of Governments, Red River Authority of Texas, Brazos River Authority, Dickens County WCID 1	No	\$500,000	None	14	0	13	0	1	1	15.0	23,267.2	None	None
011000048	Archer County Drainage Master Plan	Perform H&H modeling, develop conceptual alternatives and OPCC, and rank projects; survey responses report issues with rivers, creeks, tributaries, and functioning floodplains	01000001, 01000002, 01000005, 01000006	Archer	11130206, 11130209	-	Wichita, Little Wichita	Watershed Planning	787.8	Riverine and Playa	Archer	Young, Clay, Wichita, Wilbarger, Baylor, Archer, Nortex Regional Planning Commission, Red River Authority of Texas, Brazos River Authority, Archer County MUD J, Wichita County Water Improvement District 2, Windthorst, Megargel, Scotland, Archer City, Holliday, Lakeside City	No	\$500,000	None	188	68	249	0	76	153	36.6	77,039.8	2018	2021
011000049	Carson County Drainage Master Plan	Perform H&H modeling, develop conceptual alternatives and OPCC, and rank projects; selected based on HMAPs	01000001, 01000002, 01000005, 01000006	Carson	11090105, 11090106, 11120103, 11120201, 11120301	-	Lake Meredith, Middle Canadian-Spring, Upper Prairie Dog Town Fork Red, Upper Salt Fork Red, Upper North Fork Red	Watershed Planning	925.2	Riverine and Playa	Carson	Carson, Potter, Roberts, Hutchinson, Moore, Donley, Armstrong, Randall, Gray, Panhandle Regional Planning Commission, Red River Authority of Texas, Palo Duro River Authority, White Deer, Skellytown, Panhandle, Groom	No	\$500,000	None	87	43	190	4	10	12	35.6	43,317.9	None	None
011000050	Potter County Drainage Master Plan	Perform H&H modeling, develop conceptual alternatives and OPCC, and rank projects; selected based on HMAPs	01000001, 01000002, 01000005, 01000006	Potter	11090105, 11120102, 11120103, 11120301	-	Lake Meredith, Palo Duro, Upper Prairie Dog Town Fork Red, Upper Prairie Dog Town Fork Red		922.8	Riverine and Playa	Potter	Carson, Potter, Oldham, Moore, Armstrong, Randall, Deaf Smith, Panhandle Regional Planning Commission, Red River Authority of Texas, Canadian River Municipal Water Authority, Palo Duro River Authority, Llano Estacado Water District, Potter County FWSD 1, Amarillo, Bishop Hills	f No	\$500,000	None	1,083	812	7,035	13	14	14	79.0	53,184.3	2006	2010
011000051	Roberts County Drainage Master Plan	Perform H&H modeling, develop conceptual alternatives and OPCC, and rank projects; selected based on HMAPs	01000001, 01000002, 01000005, 01000006	Roberts	11090106, 11120302, 11130301	-	Middle Canadian-Spring, Middle North Fork Red, Washita Headwaters	Watershed Planning	925.4	Riverine and Playa	Roberts	Carson, Hemphill, Roberts, Hutchinson, Wheeler, Gray, Lipscomb, Ochiltree, Hansford, Panhandle Regional Planning Commission, Red River Authority of Texas, Roberts County FWSD 1, Miami	No	\$500,000	None	90	1	55	2	5	5	20.6	91,030.6	None	None
011000052	Hutchinson County Drainage Master Plan	Perform H&H modeling, develop conceptual alternatives and OPCC, and rank projects; selected based on HMAPs	01000001, 01000002, 01000005, 01000006	Hutchinson	11090105, 11090106, 11100104, 11100202	-	Lake Meredith, Middle Canadian-Spring, Palo Duro, Palo Duro	Watershed Planning	896.9	Riverine and Playa	Hutchinson	Carson, Roberts, Hutchinson, Moore, Sherman, Ochiltree, Hansford, Panhandle Regional Planning Commission, Red River Authority of Texas, Canadian River Municipal Water Authority, Palo Duro River Authority, Borger, Fritch, Sanford, Stinnett	No	\$500,000	None	428	0	587	2	10	10	29.9	70,012.0	None	None
011000053	Hartley County Drainage Master Plan	Perform H&H modeling, develop conceptual alternatives and OPCC, and rank projects; selected based on HMAPs	01000001, 01000002, 01000005, 01000006	Hartley	11090101, 11090102, 11090103, 11090104, 11090105, 11100103, 11100104	-	Middle Canadian-Trujillo, Punta de Agua, Rita Blanca, Carrizo, Lake Meredith, Coldwater, Palo Duro	Watershed Planning	1466.1	Riverine and Playa	Hartley	Oldham, Moore, Hartley, Sherman, Dallam, Panhandle Regional Planning Commission, Red River Authority of Texas, Channing, Dalhart	No	\$500,000	None	111	65	209	5	61	63	83.2	91,162.9	None	None
011000054	Childress County Drainage Master Plan		01000001, 01000002, 01000005, 01000006	Childress	11120105, 11130101, 11130103, 11130105	-	Lower Prairie Dog Town Fork Red, Groesbeck-Sandy, North Pease, North Pease		713.1	Riverine and Playa	Childress	Cottle, Hardeman, Childress, Hall, Collingsworth, Nortex Regional Planning Commission, Panhandle Regional Planning Commission, Red River Authority of Texas, Greenbelt Municipal & Industrial Water Authority, Childress		\$500,000	None	47	17	56	1	8	8	52.3	65,435.9	None	None
011000055	Hall County Drainage Master Plan	Perform H&H modeling, develop conceptual alternatives and OPCC, and rank projects; selected based on HMAPs	01000001, 01000002, 01000005, 01000006	Hall	11120103, 11120105, 11130103	-	Upper Prairie Dog Town Fork Red, Lower Prairie Dog Town Fork Red, North Pease		903.4	Riverine and Playa	Hall	Cottle, Motley, Childress, Hall, Briscoe, Collingsworth, Donley, Nortex Regional Planning Commission, Panhandle Regional Planning Commission, South Plains Association of Governments, Red River Authority of Texas, Greenbelt Municipal & Industrial Water Authority, Lakeview, Memphis, Estelline, Turkey	No	\$500,000	None	66	11	37	5	22	22	73.8	90,608.2	None	None
011000056	Swisher County Drainage Master Plan	Perform H&H modeling, develop conceptual alternatives and OPCC, and rank projects; survey responses report issues with rivers, creeks, tributaries, and functioning floodplains and playa lakes.	01000001, 01000002, 01000005, 01000006	Swisher	11120103, 11120104, 11130103	-	Upper Prairie Dog Town Fork Red, Tule, North Pease	Watershed Planning	827.5	Riverine and Playa	Swisher	Floyd, Hale, Briscoe, Swisher, Castro, Armstrong, Randall, Panhandle Regional Planning Commission, South Plains Association of Governments, Red River Authority of Texas, Brazos River Authority, Mackenzie Wunicipal Water Authority, Tulia, Kress, Happy	No	\$500,000	None	57	21	53	0	11	15	203.7	40,120.9	None	None

FME ID	FME Name	Description	Associated Goals	Counties	HUC8s	HUC12s	Watershed Name	Study Type	FME Area (sqmi)	Flood Risk Type (Riverine, Coastal, Urban, Playa Other)	Sponsor	Entities with Oversight	Emergency Need (Y/N)	Estimated Study Cost (\$)	Potential Funding Sources and Amount	Estimated number of structures at flood risk	Residential structures at flood risk	Estimated Population at flood risk		Number of low water crossings at flood risk (#)	Estimated number of road closures (#)	Estimated length of roads at flood risk (Miles)	Estimated active farm & ranch land at flood risk (acres)	Existing or Anticipated Models (year)	Existing or Anticipated Maps (year)
011000057	Randall County Drainage Master Plan	Perform H&H modeling, develop conceptual alternatives and OPCC, and rank projects; selected based on HMAPs	01000001, 01000002, 01000005, 01000006	Randall	11090105, 11120101, 11120102, 11120103, 11120104, 11120301	-	Lake Meredith, Tierra Blanca, Palo Duro, Upper Prairie Dog Town Fork Red, Tule, Upper North Fork Red	Watershed Planning	922.3	Riverine and Playa	Randall	Carson, Potter, Oldham, Swisher, Castro, Armstrong, Randall, Deaf Smith, Panhandle Regional Planning Commission, Red Rive Authority of Texas, Canadian River Municipal Water Authority, Llano Estacado Water District, Randall County MUD 1, Amarillo, Happy, Palisades, Timbercreek Canyon, Canyon, Lake Tanglewood	No	\$500,000	None	1,781	1,476	4,663	21	20	20	152.7	32,847.9	2006	2010
011000058	Wheeler County Drainage Master Plan	Perform H&H modeling, develop conceptual alternatives and OPCC, and rank projects; selected based on HMAPs	01000001, 01000002, 01000005, 01000006	Wheeler	11120202, 11120301, 11120302, 11120304, 11130301	-	Lower Salt Fork Red, Upper North Fork Red, Middle North Fork Red, Elm Fork Red, Washita Headwaters	Watershed Planning	916.0	Riverine and Playa	Wheeler	Hemphill, Roberts, Collingsworth, Donley, Wheeler, Gray, Panhandle Regional Planning Commission, Red River Authority o Texas, Wheeler County Water Supply District, Greenbelt Municipal & Industrial Water Authority, Mobeetie, Shamrock, Wheeler	of No	\$500,000	None	191	71	210	4	4	4	65.1	70,022.0	None	None
011000059	Dallam County Drainage Master Plan	Perform H&H modeling, develop conceptual alternatives and OPCC, and rank projects; selected based on HMAPs	01000001, 01000002, 01000005, 01000006	Dallam	11090102, 11090103, 11090104, 11100101, 11100103, 11100104	-	Punta de Agua, Rita Blanca, Carrizo, Upper Beaver, Coldwater, Palo Duro	Watershed Planning	1510.5	Riverine and Playa	Dallam	Moore, Hartley, Sherman, Dallam, Panhandle Regional Planning Commission, Red River Authority of Texas, Dalhart, Texline	g No	\$500,000	None	890	656	1,401	2	22	22	177.9	91,033.8	None	None
011000060	Lipscomb County Drainage Master Plan	Perform H&H modeling, develop conceptual alternatives and OPCC, and rank projects; selected based on HMAPs	01000001, 01000002, 01000005, 01000006	Lipscomb	11090106, 11090201, 11100201, 11100202, 11100203	-	Middle Canadian-Spring, Lower Canadian-Deer, Lower Beaver, Upper Wolf, Lower Wolf	Watershed Planning	936.3	Riverine and Playa	Lipscomb	Hemphill, Roberts, Lipscomb, Ochiltree, Panhandle Regional Planning Commission, Red River Authority of Texas, Follett, Darrouzett, Higgins, Booker	No	\$500,000	None	100	9	78	0	6	6	20.3	66,275.2	None	None
011000061	Ochiltree County Drainage Master Plan	Perform H&H modeling, develop conceptual alternatives and OPCC, and rank projects; selected based on HMAPs	01000001, 01000002, 01000005, 01000006	Ochiltree	11090106, 11100102, 11100104, 11100201, 11100202	-	Middle Canadian-Spring, Middle Beaver, Palo Duro, Lower Beaver, Upper Wolf	Watershed Planning	922.5	Riverine and Playa	Ochiltree	Roberts, Hutchinson, Lipscomb, Ochiltree, Hansford, Panhandle Regional Planning Commission, Red River Authority of Texas, Palo Duro River Authority, Booker, Perryton	e No	\$500,000	None	369	161	533	1	1	1	30.9	48,149.9	None	None
011000062	Quitaque City Drainage Master Plan	Perform H&H modeling, develop conceptual alternatives and OPCC, and rank projects; selected based on the needs analysis	01000001, 01000002, 01000005, 01000006	Briscoe	11130103	111301030209, 111301030304	North Pease	Watershed Planning	0.7	Riverine and Playa	Quitaque	Briscoe, Panhandle Regional Planning Commission, Red River Authority of Texas, Quitaque	No	\$250,000	None	2	0	1	0	0	0	0.1	0.3	None	None
011000063	Jolly City Drainage Master Plan	Perform H&H modeling, develop conceptual alternatives and OPCC, and rank projects; selected based on the needs analysis	01000001, 01000002, 01000005, 01000006	Clay	11130209	111302090503, 111302090504, 111302090505	Little Wichita	Watershed Planning	1.4	Riverine	Jolly	Clay, Nortex Regional Planning Commission, Red River Authority of Texas, Dean, Jolly	y No	\$250,000	None	3	0	10	0	2	3	0.5	10.2	None	None
011000064	Clarendon City Drainage Master Plan	Perform H&H modeling, develop conceptual alternatives and OPCC, and rank projects; selected based on the needs analysis and survey responses reporting issues with rivers, creeks, tributaries, and functioning floodplains and playa lakes.	01000001, 01000002, 01000005, 01000006	Donley	11120201	111202010203, 111202010204	Upper Salt Fork Red	Watershed Planning	3.0	Riverine and Playa	Clarendon	Donley, Panhandle Regional Planning Commission, Red River Authority of Texas, Greenbelt Municipal & Industrial Water Authority, Clarendon	No	\$250,000	None	128	7	376	2	3	3	8.8	7.5	None	None
011000065	Lake Tanglewood City Drainage Master Plan	Perform H&H modeling, develop conceptual alternatives and OPCC, and rank projects; selected based on HMAPs and the needs analysis	01000001, 01000002, 01000005, 01000006	Randall	11120103	111201030103	Upper Prairie Dog Town Fork Red	Watershed Planning	1.8	Riverine and Playa	Randall, Lake Tanglewood	Randall, Panhandle Regional Planning Commission, Red River Authority of Texas, Palisades, Lake Tanglewood	No	\$250,000	None	121	101	296	19	0	0	0.5	7.4	2006	2010
011000066	Palisades City Drainage Master Plan	Perform H&H modeling, develop conceptual alternatives and OPCC, and rank projects; selected based on the needs analysis and survey responses reporting issues with rivers, creeks, tributaries, and functioning floodplains	01000001, 01000002, 01000005, 01000006	Randall	11120103	111201030102, 111201030103	Upper Prairie Dog Town Fork Red	Watershed Planning	0.5	Riverine and Playa	Randall, Palisades	Randall, Panhandle Regional Planning Commission, Red River Authority of Texas, Palisades, Timbercreek Canyon	No	\$250,000	None	45	31	73	1	1	1	1.5	0.5	2006	2010
011000067	Lakeview City Drainage Master Plan	Perform H&H modeling, develop conceptual alternatives and OPCC, and rank projects; selected based on the needs analysis	01000001, 01000002, 01000005, 01000006	Hall	11120105	111201050206	Lower Prairie Dog Town Fork Red	Watershed Planning	0.2	Riverine	Lakeview	Hall, Panhandle Regional Planning Commission, Red River Authority of Texas, Greenbelt Municipal & Industrial Water Authority, Lakeview	No	\$250,000	None	10	3	5	0	0	0	0.8	2.5	None	None
011000068	Windthorst City Drainage Master Plan	Perform H&H modeling, develop conceptual alternatives and OPCC, and rank projects; selected based on HMAPs	01000001, 01000002, 01000005, 01000006	Clay, Archer	11130209	111302090301, 111302090302	Little Wichita	Watershed Planning	2.3	Riverine	Windthorst	Clay, Archer, Nortex Regional Planning Commission, Red River Authority of Texas, Windthorst	No	\$250,000	None	0	0	0	0	0	0	0.0	0.6	2018	2021
011000069	Petrolia City Drainage Master Plan	Perform H&H modeling, develop conceptual alternatives and OPCC, and rank projects; selected based on the needs analysis	01000001, 01000002, 01000005, 01000006	Clay	11130206, 11130209	111302060502, 111302060503, 111302090508	Wichita, Little Wichita	Watershed Planning	0.8	Riverine	Petrolia	Clay, Nortex Regional Planning Commission, Red River Authority of Texas, Petrolia	y No	\$250,000	None	0	0	0	0	0	0	0.0	0.2	None	None
011000070	Cashion City Drainage Master Plan	Perform H&H modeling, develop conceptual alternatives and OPCC, and rank projects; selected based on the needs analysis	01000001, 01000002, 01000005, 01000006	Wichita	11130102, 11130206	111301020304, 111302060501	Blue-China, Wichita	Watershed Planning	1.8	Riverine	Cashion Community	Wichita, Nortex Regional Planning Commission, Red River Authority of Texas, Burkburnett, Cashion Community	No	\$250,000	None	0	0	0	0	0	0	0.2	5.8	1989	2010
011000071	Canadian City Drainage Master Plan	Perform H&H modeling, develop conceptual alternatives and OPCC, and rank projects; selected based on HMAPs	01000001, 01000002, 01000005, 01000006	Hemphill	11090106	110901060801	Middle Canadian-Spring	Watershed Planning	1.4	Riverine	Canadian	Hemphill, Panhandle Regional Planning Commission, Red River Authority of Texas, Canadian	No	\$250,000	None	10	0	12	0	0	0	0.3	1.1	None	None
011000072	Pampa City Drainage Master Plan	Perform H&H modeling, develop conceptual alternatives and OPCC, and rank projects; selected based on the needs analysis	01000001, 01000002, 01000005, 01000006	Gray	11090106, 11120301	110901060601, 110901060602, 111203010303	Middle Canadian-Spring, Upper North Fork Red	Watershed Planning	8.9	Riverine and Playa	Pampa	Gray, Panhandle Regional Planning Commission, Red River Authority of Texas, Canadian River Municipal Water Authority, Gray County MUD 1, Pampa	No	\$250,000	None	148	118	989	0	1	1	6.0	12.0	2009	2010
011000073	Pleasant Valley City Drainage Master Plan	Perform H&H modeling, develop conceptual alternatives and OPCC, and rank projects; selected based on the needs analysis and survey responses reporting issues with rivers, creeks, tributaries, and functioning floodplains	01000001, 01000002, 01000005, 01000006	Wichita	11130206	111302060406, 111302060407	Wichita	Watershed Planning	2.6	Riverine	Pleasant Valley	Wichita, Nortex Regional Planning Commission, Red River Authority of Texas, Wichita County Water Improvement District 2, Pleasant Valley, Wichita Falls	t No	\$250,000	None	93	75	216	0	1	3	0.8	13.7	1989	2010
011000074	Tulia City Drainage Master Plan	Perform H&H modeling, develop conceptual	01000001, 01000002, 01000005, 01000006	Swisher	11120104	111201040204, 111201040205, 111201040206, 111201040304	Tule	Watershed Planning	3.6	Riverine and Playa	Tulia	Swisher, Panhandle Regional Planning Commission, Red River Authority of Texas, Tulia	No	\$250,000	None	5	0	0	0	0	0	4.6	10.7	None	None

FME ID	FME Name	Description	Associated Goals	Counties	HUC8s	HUC12s	Watershed Name	Study Type	FME Area (sqmi)	Flood Risk Type (Riverine, Coastal, Urban, Playa Other)	Sponsor	Entities with Oversight	Emergency Need (Y/N)	Estimated Study Cost (\$)	Potential Funding Sources and Amount	Estimated number of structures at flood risk	Residential structures at flood risk	Estimated Population at flood risk		Number of low water crossings at flood risk (#)	Estimated number of road closures (#)	Estimated length of roads at flood risk (Miles)	Estimated active farm & ranch land at flood risk (acres)	Existing or Anticipated Models (year)	Existing or Anticipated Maps (year)
011000075	Shamrock City Drainage Master Plan	Perform H&H modeling, develop conceptual alternatives and OPCC, and rank projects; selected based on the needs analysis and survey responses reporting issues with rivers, creeks, tributaries, and functioning floodplains, wetlands, and playa lakes.	01000001, 01000002, 01000005, 01000006	Wheeler	11120302, 11120304	111203020104, 111203040105	Middle North Fork Red, Elm Fork Red	Watershed Planning	1.9	Riverine	Shamrock	Wheeler, Panhandle Regional Planning Commission, Red River Authority of Texas, Wheeler County Water Supply District, Shamrock	No	\$250,000	None	0	0	0	0	0	0	0.7	0.1	None	None
011000076	Holliday City Drainage Master Plan	Perform H&H modeling, develop conceptual alternatives and OPCC, and rank projects; selected based on HMAPs and the needs analysis	01000001, 01000002, 01000005, 01000006	Archer	11130206	111302060302, 111302060303, 111302060405	Wichita	Watershed Planning	2.5	Riverine	Holliday	Archer, Nortex Regional Planning Commission, Red River Authority of Texas, Holliday	No	\$250,000	None	4	2	4	0	0	0	0.9	5.2	2018	2021
011000077	Silverton City Drainage Master Plan	Perform H&H modeling, develop conceptual alternatives and OPCC, and rank projects; selected based on survey responses reporting issues with many natural features	01000001, 01000002, 01000005, 01000006	Briscoe	11130103	111301030101	North Pease	Watershed Planning	1.0	Playa	Silverton	Briscoe, Panhandle Regional Planning Commission, Red River Authority of Texas, Silverton	No	\$250,000	None	0	0	0	o	0	0	0.0	0.0	None	None
011000078	Hereford City Drainage Master Plan	Perform H&H modeling, develop conceptual alternatives and OPCC, and rank projects; selected based on survey responses	01000001, 01000002, 01000005, 01000006	Deaf Smith	11120101	111201010505, 111201010507	Tierra Blanca	Watershed Planning	5.7	Riverine and Playa	Hereford	Deaf Smith, Panhandle Regional Planning Commission, Red River Authority of Texas, Hereford	r _{No}	\$250,000	None	19	11	55	0	1	1	2.2	6.6	None	None
011000079	Scotland City Drainage Master Plan	Perform H&H modeling, develop conceptual alternatives and OPCC, and rank projects; selected based on HMAPs	01000001, 01000002, 01000005, 01000006	Clay, Archer	11130209	111302090207, 111302090208, 111302090301, 111302090302, 111302090304	Little Wichita	Watershed Planning	10.0	Riverine	Scotland	Clay, Archer, Nortex Regional Planning Commission, Red River Authority of Texas, Scotland	No	\$250,000	None	0	0	0	o	1	1	0.5	27.3	2018	2021
011000080	Lefors City Drainage Master Plan	Perform H&H modeling, develop conceptual alternatives and OPCC, and rank projects; selected based on survey responses reporting issues with rivers, creeks, tributaries, and functioning floodplains	01000001, 01000002, 01000005, 01000006	Gray	11120301	111203010305	Upper North Fork Red	Watershed Planning	0.3	Riverine	Lefors	Gray, Panhandle Regional Planning Commission, Red River Authority of Texas, Lefors	No	\$250,000	None	18	13	28	0	0	0	0.7	0.8	2009	2010
011000081	Burkburnett City Drainage Master Plan	Perform H&H modeling, develop conceptual alternatives and OPCC, and rank projects; selected based on the needs analysis	01000001, 01000002, 01000005, 01000006	Wichita	11130102	111301020302, 111301020304, 111301020305	Blue-China	Watershed Planning	11.1	Riverine	Burkburnett	Wichita, Nortex Regional Planning Commission, Red River Authority of Texas, Burkburnett	No	\$250,000	None	47	37	96	0	7	9	6.9	183.8	1989	2010
011000082	Amarillo City Drainage Master Plan	Perform H&H modeling, develop conceptual alternatives and OPCC, and rank projects. Update existing drainage mater plan.	01000001, 01000002, 01000005, 01000006	Potter, Randall	11090105, 11120103, 11120301	110901050308, 110901050309, 110901050402, 111201030101, 111201030106, 111201030106, 11120130107, 111203010101, 111203010102	Lake Meredith, Upper Prairie Dog Town Fork Red, Upper North Fork Red	Watershed Planning	101.6	Riverine and Playa	Randall, Amarillo	Potter, Randall, Panhandle Regional Planning Commission, Red River Authority of Texas, Canadian River Municipal Water Authority, Amarillo	No	\$1,000,000	None	1,703	1,382	8,883	7	6	6	102.9	212.8	2006	2010
011000083	Nocona City Drainage Master Plan	Perform H&H modeling, develop conceptual alternatives and OPCC, and rank projects; selected based on survey responses	01000001, 01000002, 01000005, 01000006	Montague	11130201	111302010209, 111302010502	Farmers-Mud	Watershed Planning	2.7	Riverine	Nocona	Montague, Nortex Regional Planning Commission, Red River Authority of Texas, Nocona	No	\$250,000	None	3	1	21	0	0	0	0.0	0.8	2021	2011
011000084	Vega City Drainage Master Plan	Perform H&H modeling, develop conceptual alternatives and OPCC, and rank projects; selected based on survey responses	01000001, 01000002, 01000005, 01000006	Oldham	11090105, 11120102	110901050101, 111201020205, 111201020206	Lake Meredith, Palo Duro	Watershed Planning	1.1	Riverine	Vega	Oldham, Panhandle Regional Planning Commission, Red River Authority of Texas, Llano Estacado Water District, Vega	No	\$250,000	None	0	0	0	0	0	0	0.1	0.3	None	None
011000085	Seymour City Drainage Master Plan	Perform H&H modeling, develop conceptual alternatives and OPCC, and rank projects; selected based on survey responses reporting issues with rivers, creeks, tributaries, and functioning floodplains. Only a small portion of the city is within the region.	01000001, 01000002, 01000005, 01000006	Baylor	11130206	111302060104, 111302060106	Wichita	Watershed Planning	0.1	None	Seymour	Baylor, Nortex Regional Planning Commission, Red River Authority of Texas, Seymour	No	\$250,000	None	0	o	0	0	0	0	0.0	0.0	None	None
011000086	Darrouzett City Drainage Master Plan	Perform H&H modeling, develop conceptual alternatives and OPCC, and rank projects; selected based on survey responses reporting issues with rivers, creeks, tributaries, and functioning floodplains	01000001, 01000002, 01000005, 01000006	Lipscomb	11100201	111002010306	Lower Beaver	Watershed Planning	0.4	Riverine	Darrouzett	Lipscomb, Panhandle Regional Planning Commission, Red River Authority of Texas, Darrouzett	No	\$250,000	None	2	0	1	0	0	0	0.1	5.9	None	None
011000087	Spearman City Drainage Master Plan	Perform H&H modeling, develop conceptual alternatives and OPCC, and rank projects; selected based on the needs analysis and survey responses reporting issues with rivers, creeks, tributaries, and functioning floodplains	01000001, 01000002, 01000005, 01000006	Hansford	11100104	111001040311, 111001040312	Palo Duro	Watershed Planning	1.8	Riverine and Playa	Spearman	Hansford, Panhandle Regional Planning Commission, Palo Duro River Authority, Spearman	No	\$250,000	None	1	0	2	0	0	0	0.5	1.0	None	None
011000088	Vernon City Drainage Master Plan	Perform H&H modeling, develop conceptual alternatives and OPCC, and rank projects; selected based on the needs analysis	01000001, 01000002, 01000005, 01000006	Wilbarger	11130105	111301050204, 111301050206	Pease	Watershed Planning	8.1	Riverine	Vernon	Wilbarger, Nortex Regional Planning Commission, Red River Authority of Texas, Vernon	No	\$250,000	None	61	24	509	1	0	0	12.7	5.3	None	None
011000089	lowa Park City Drainage Master Plan	Perform H&H modeling, develop conceptual alternatives and OPCC, and rank projects; selected based on survey responses and the needs analysis	01000001, 01000002, 01000005, 01000006	Wichita	11130206	111302060404, 111302060406	Wichita	Watershed Planning	4.5	Riverine	Iowa Park	Wichita, Nortex Regional Planning Commission, Red River Authority of Texas, Wichita County Water Improvement District 2, Iowa Park	No	\$250,000	Wichita, \$62,500	121	106	177	0	2	2	5.2	41.7	1989	2010
011000090	Childress City Drainage Master Plan	Perform H&H modeling, develop conceptual alternatives and OPCC, and rank projects; selected based on HMAPs	01000001, 01000002, 01000005, 01000006	Childress	11120105, 11130101, 11130103	111201050302, 111201050308, 111201050501, 111301010101, 111301030504	Lower Prairie Dog Town Fork Red, Groesbeck-Sandy, North Pease	Watershed Planning	7.7	Riverine	Childress	Childress, Panhandle Regional Planning Commission, Red River Authority of Texas, Greenbelt Municipal & Industrial Water Authority, Childress	No	\$250,000	None	8	4	17	1	0	0	2.3	2.2	None	None
011000091	Perryton City Drainage Master Plan	Perform H&H modeling, develop conceptual alternatives and OPCC, and rank projects; selected based on HMAPs and survey responses	01000001, 01000002, 01000005, 01000006	Ochiltree	11100201	111002010201, 111002010301, 111002010302	Lower Beaver	Watershed Planning	4.4	Riverine and Playa	Perryton	Ochiltree, Panhandle Regional Planning Commission, Perryton	No	\$250,000	None	304	145	479	0	0	0	6.6	18.1	None	None

FME ID	FME Name	Description	Associated Goals	Counties	HUC8s	HUC12s	Watershed Name	Study Type	FME Area (sqmi)	Flood Risk Type (Riverine, Coastal, Urban, Playa Other)	Sponsor	Entities with Oversight	Emergency Need (Y/N)	Estimated Study Cost (\$)	Potential Funding Sources and Amount	Estimated number of structures at flood risk	Residential structures at flood risk	Estimated Population at flood risk		Number of low water crossings at flood risk (#)	Estimated number of road closures (#)	Estimated length of roads at flood risk (Miles)	Estimated active farm & ranch land at flood risk (acres)	Existing or Anticipated Models (year)	Existing or Anticipated Maps (year)
011000092	Megargel City Drainage Master Plan	Perform H&H modeling, develop conceptual alternatives and OPCC, and rank projects; selected based on HMAPs	01000001, 01000002, 01000005, 01000006	Archer	11130209	111302090105	Little Wichita	Watershed Planning	0.4	None	Megargel	Archer, Nortex Regional Planning Commission, Red River Authority of Texas, Megargel	No	\$250,000	None	0	0	0	0	0	0	0.0	0.0	2018	2021
011000093	Groom City Drainage Master Plan	Perform H&H modeling, develop conceptual alternatives and OPCC, and rank projects; selected based on HMAPs	01000001, 01000002, 01000005, 01000006	Carson	11120201, 11120301	111202010104, 111203010201	Upper Salt Fork Red, Upper North Fork Red	Watershed Planning	0.7	Riverine and Playa	Groom	Carson, Panhandle Regional Planning Commission, Red River Authority of Texas, Groom	No	\$250,000	None	19	13	25	1	0	0	0.6	2.1	None	None
011000094	White Deer City Drainage Master Plan	Perform H&H modeling, develop conceptual alternatives and OPCC, and rank projects; selected based on HMAPs	01000001, 01000002, 01000005, 01000006	Carson	11120301	111203010301	Upper North Fork Red	Watershed Planning	1.7	Riverine and Playa	White Deer	Carson, Panhandle Regional Planning Commission, Red River Authority of Texas, White Deer	No	\$250,000	None	0	0	0	0	0	0	0.0	3.1	None	None
011000095	Timbercreek Canyon City Drainage Master Plan	Perform H&H modeling, develop conceptual alternatives and OPCC, and rank projects; selected based on the needs analysis	01000001, 01000002, 01000005, 01000006	Randall	11120103	111201030102, 111201030103	Upper Prairie Dog Town Fork Red	Watershed Planning	1.4	Riverine and Playa	Randall, Timbercreek Canyon	Randall, Panhandle Regional Planning Commission, Red River Authority of Texas, Palisades, Timbercreek Canyon	No	\$250,000	Randall & Timbercreek Canyon, \$37,500	19	16	36	1	0	0	0.7	0.2	2006	2010
011000096	Electra City Drainage Master Plan	Perform H&H modeling, develop conceptual alternatives and OPCC, and rank projects; selected based on the needs analysis	01000001, 01000002, 01000005, 01000006	Wichita	11130102, 11130206, 11130207	111301020203, 111302060403, 111302070402	Blue-China, Wichita, Southern Beaver	Watershed Planning	2.9	Riverine	Electra	Wichita, Nortex Regional Planning Commission, Red River Authority of Texas, Electra	No	\$250,000	None	7	2	11	0	0	0	1.7	13.4	1989	2010
011000097	Lakeside City City Drainage Master Plan	Perform H&H modeling, develop conceptual alternatives and OPCC, and rank projects; selected based on HMAPs and the needs analysis	01000001, 01000002, 01000005, 01000006	Wichita, Archer	11130206	111302060303	Wichita	Watershed Planning	0.6	Riverine and Playa	Lakeside City	Wichita, Archer, Nortex Regional Planning Commission, Red River Authority of Texas, Lakeside City	No	\$250,000	None	22	19	39	0	0	0	0.0	3.1	2018	2021
011000098	Wichita Falls City Drainage Master Plan	Perform H&H modeling, develop conceptual alternatives and OPCC, and rank projects. Update existing drainage mater plan. Selected based on survey responses and needs analysis.	01000001, 01000002, 01000005, 01000006	Wichita	11130206, 11130209	111302060303, 111302060304, 111302060406, 111302060407, 111302060501, 111302090502, 111302090503	Wichita, Little Wichita	Watershed Planning	71.6	Riverine and Playa	Wichita Falls	Wichita, Nortex Regional Planning Commission, Red River Authority of Texas, Wichita County Water Improvement District 2, Pleasant Valley, Wichita Falls	No	\$1,000,000	Wichita Falls, \$1,000,000	3,091	2,262	9,885	51	46	53	121.4	43.7	1989	2010
011000099	Dalhart City Drainage Master Plan	Perform H&H modeling, develop conceptual alternatives and OPCC, and rank projects; selected based on the needs analysis	01000001, 01000002, 01000005, 01000006	Hartley, Dallam	11090103	110901030405, 110901030406, 110901030408	Rita Blanca	Watershed Planning	4.7	Riverine and Playa	Dalhart	Hartley, Dallam, Panhandle Regional Planning Commission, Red River Authority of Texas, Dalhart	No	\$250,000	None	887	698	1,448	0	1	1	21.0	4.0	None	None
011000100	Skelleytown City Drainage Master Plan	Perform H&H modeling, develop conceptual alternatives and OPCC, and rank projects; selected based on HMAPs	01000001, 01000002, 01000005, 01000006	Carson	11090106	110901060302, 110901060307	Middle Canadian-Spring	Watershed Planning	0.5	None	Skellytown	Carson, Panhandle Regional Planning Commission, Red River Authority of Texas, Skellytown	No	\$250,000	None	0	0	0	0	0	0	0.0	0.0	None	None
011000101	Panhandle City Drainage Master Plan	Perform H&H modeling, develop conceptual alternatives and OPCC, and rank projects; selected based on HMAPs	01000001, 01000002, 01000005, 01000006	Carson	11120301	111203010105, 111203010107	Upper North Fork Red	Watershed Planning	2.2	Riverine and Playa	Panhandle	Carson, Panhandle Regional Planning Commission, Red River Authority of Texas, Panhandle	No	\$250,000	None	14	2	53	3	0	0	0.8	0.2	None	None
011000102	City of Clarendon GIS Development	Develop GIS inventory and condition assessment for flood infrastructure; selected based on survey response Develop GIS inventory and condition	01000001, 01000002	Donley	11120201	111202010203, 111202010204	Upper Salt Fork Red	Other	3.0	Riverine and Playa	Clarendon	Donley, Panhandle Regional Planning Commission, Red River Authority of Texas, Greenbelt Municipal & Industrial Water Authority, Clarendon	No	\$50,000	None	128	7	376	2	3	3	8.8	7.5	None	None
011000103	City of Palisades GIS Development	assessment for flood infrastructure; selected based on survey response	01000001, 01000002	Randall	11120103	111201030102, 111201030103	Upper Prairie Dog Town Fork Red	Other	0.5	Riverine and Playa	Randall, Palisades	Randall, Panhandle Regional Planning Commission, Red River Authority of Texas, Palisades, Timbercreek Canyon	No	\$50,000	None	45	31	73	1	1	1	1.5	0.5	2006	2010
011000104	City of Shamrock GIS Development	Develop GIS inventory and condition assessment for flood infrastructure; selected based on survey response Develop GIS inventory and condition	01000001, 01000002	Wheeler	11120302, 11120304	111203020104, 111203040105	Middle North Fork Red, Elm Fork Red	Other	1.9	Riverine	Shamrock	Wheeler, Panhandle Regional Planning Commission, Red River Authority of Texas, Wheeler County Water Supply District, Shamrock	No	\$50,000	None	0	0	0	0	0	0	0.7	0.1	None	None
011000105	City of Silverton GIS Development	assessment for flood infrastructure; selected based on survey response	01000001, 01000002	Briscoe	11130103	111301030101	North Pease	Other	1.0	Playa	Silverton	Briscoe, Panhandle Regional Planning Commission, Red River Authority of Texas, Silverton	No	\$50,000	None	0	0	0	0	0	0	0.0	0.0	None	None
011000106	City of Lefors GIS Development	Develop GIS inventory and condition assessment for flood infrastructure; selected based on survey response Develop GIS inventory and condition	01000001, 01000002	Gray	11120301	111203010305	Upper North Fork Red	Other	0.3	Riverine	Lefors	Gray, Panhandle Regional Planning Commission, Red River Authority of Texas, Lefors	No	\$50,000	None	18	13	28	0	0	0	0.7	0.8	2009	2010
011000107	City of Fritch GIS Development	assessment for flood infrastructure; selected based on survey response	01000001, 01000002	Hutchinson, Moore	11090105, 11090106	110901050708, 110901060105	Lake Meredith, Middle Canadian-Spring	Other	1.6	Riverine and Playa	Fritch	Hutchinson, Moore, Panhandle Regional Planning Commission, Red River Authority of Texas, Palo Duro River Authority, Fritch	No	\$50,000	None	76	0	116	0	0	0	3.6	5.9	None	None
011000108	City of Seymour GIS Development	Develop GIS inventory and condition assessment for flood infrastructure; selected based on survey response. Only a small portion of the city is within the region.	01000001, 01000002	Baylor	11130206	111302060104, 111302060106	Wichita	Other	0.1	None	Seymour	Baylor, Nortex Regional Planning Commission, Red River Authority of Texas, Seymour	No	\$50,000	None	0	0	0	0	0	0	0.0	0.0	None	None
011000109	City of Spearman GIS Development	Develop GIS inventory and condition assessment for flood infrastructure; selected based on survey response	01000001, 01000002	Hansford	11100104	111001040311, 111001040312	Palo Duro	Other	1.8	Riverine and Playa	Spearman	Hansford, Panhandle Regional Planning Commission, Palo Duro River Authority, Spearman	No	\$50,000	None	1	0	2	0	0	0	0.5	1.0	None	None
011000110	City of Perryton GIS Development	Develop GIS inventory and condition assessment for flood infrastructure; selected based on survey response Develop GIS inventory and condition	01000001, 01000002	Ochiltree	11100201	111002010201, 111002010301, 111002010302 110901030405,	Lower Beaver	Other	4.4	Riverine and Playa	Perryton	Ochiltree, Panhandle Regional Planning Commission, Perryton	No	\$50,000	None	304	145	479	0	0	0	6.6	18.1	None	None
011000111	City of Dalhart GIS Development	assessment for flood infrastructure; selected based on survey response	01000001, 01000002	Hartley, Dallam	11090103	110901030406, 110901030408	Rita Blanca	Other	4.7	Riverine and Playa	Dalhart	Hartley, Dallam, Panhandle Regional Planning Commission, Red River Authority of Texas, Dalhart	No	\$50,000	None	887	698	1,448	0	1	1	21.0	4.0	None	None
011000112	City of Panhandle GIS Development	Develop GIS inventory and condition assessment for flood infrastructure; selected based on survey response	01000001, 01000002	Carson	11120301	111203010105, 111203010107	Upper North Fork Red	Other	2.2	Riverine and Playa	Panhandle	Carson, Panhandle Regional Planning Commission, Red River Authority of Texas, Panhandle	No	\$50,000	None	14	2	53	3	0	0	0.8	0.2	None	None
011000113	Potter County GIS Development	Develop GIS inventory and condition assessment for flood infrastructure; selected based on survey response	01000001, 01000002	Potter	11090105, 11120102, 11120103, 11120301	-	Lake Meredith, Palo Duro, Upper Prairie Dog Town Fork Red, Upper Prairie Dog Town Fork Red	Other	922.8	Riverine and Playa	Potter	Carson, Potter, Oldham, Moore, Armstrong, Randall, Deaf Smith, Panhandle Regional Planning Commission, Red River Authority o Texas, Canadian River Municipal Water Authority, Palo Duro River Authority, Llano Estacado Water District, Potter County FWSD 1, Amarillo, Bishop Hills		\$50,000	None	1,083	812	7,035	13	14	14	79.0	53,184.3	2006	2010
011000114	Region-Wide Dam Safety	Coordinate region-wide investigation into current dam safety status; selected based on stakeholder feedback	01000007, 01000008	-	-	-	-	Other	34626.1	Riverine and Playa	Panhandle Regional Planning Commission	-	No	\$1,718,000	None	11,544	6,885	26,657	160	791	1,250	2,299.4	2,425,093.5	None	None

FME ID	FME Name	Description	Associated Goals	Counties	HUC8s	HUC12s	Watershed Name	Study Type	FME Area (sqmi)	Flood Risk Type (Riverine, Coastal, Urban, Playa Other)	Sponsor	Entities with Oversight	Emergency Need (Y/N)	Estimated Study Cost (\$)	Potential Funding Sources and Amount	Estimated number of structures at flood risk	Residential structures at flood risk	Estimated Population at flood risk	Critical facilities at flood risk (#)	Number of low water crossings at flood risk (#)	Estimated number of road closures (#)	Estimated length of road at flood risk (Miles)	Estimated active s farm & ranch land at flood risk (acres)	Existing or Anticipated Models (year)	Existing or Anticipated Maps (year)
011000115	Farmers Creek Watershed Authority Dam Evaluation	Investigate survey responses of deficient or non-functioning flood protection dams	01000007, 01000008	Montague	11130201	111302010209, 111302010502, 111302010504, 111302010505, 111302010506, 111302010507, 111302010508, 111302010701	Farmers-Mud	Other	121.0	Riverine	Farmers Creek Watershed Authority	Montague, Nortex Regional Planning Commission, Red River Authority of Texas, Clear Creek Watershed Authority, Farmers Creek Watershed Authority	No	\$517,000	None	197	128	303	0	14	34	8.4	9,501.7	2021	2011
011000116	East Amarillo Creek Project Planning - St. Francis Ave. Tributary Channel Reach (City of Amarillo)	evaluate impacts and begin design. Improvements include installing 5-barrel,	01000003, 01000004	Potter	11090105	110901050402	Lake Meredith	Project Planning	19.0	Riverine	Amarillo	Potter, Panhandle Regional Planning Commission, Red River Authority of Texas, Canadian River Municipal Water Authority, Amarillo	No	\$250,000	Amarillo, \$84,000	198	151	351	1	0	0	10.7	182.0	2006	2010
011000117	East Amarillo Creek Project Planning - Echo Street Tributary Channel Reach (City of Amarillo)	Evaluate project to quantify benefits, evaluate impacts and begin design. Improvements include replacing it with a concrete box, installing additional concrete boxes, raising the road, and improving the channel. Project identified from 2019 Amarillo DMP.	01000003, 01000004	Potter	11090105	110901050402	Lake Meredith	Project Planning	19.0	Riverine	Amarillo	Potter, Panhandle Regional Planning Commission, Red River Authority of Texas, Canadian River Municipal Water Authority, Amarillo	No	\$250,000	Amarillo, \$112,500	198	151	351	1	0	0	10.7	182.0	2006	2010
011000118	Comanche Drainage Channel (City of Amarillo)	Evaluate project to quantify benefits,	01000003, 01000004	Randall	11120103	111201030106	Upper Prairie Dog Town Fork Red	Project Planning	10.8	Riverine and Playa	Randall, Amarillo	Randall, Panhandle Regional Planning Commission, Red River Authority of Texas, Canadian River Municipal Water Authority, Amarillo	No	\$250,000	Randall & Amarillo, \$109,000	14	8	22	0	0	0	4.2	223.9	2006	2010
011000119	Culverts: Various Locations (City of Amarillo)	Evaluate project to quantify benefits, evaluate impacts and begin design. Improvements to culverts. Project identified from 2019 Amarillo DMP.	01000003, 01000004	Potter	11090105	110901050402	Lake Meredith	Project Planning	19.0	Riverine	Amarillo	Potter, Panhandle Regional Planning Commission, Red River Authority of Texas, Canadian River Municipal Water Authority, Amarillo	No	\$250,000	Amarillo, \$618,000	198	151	351	1	0	0	10.7	182.0	2006	2010
011000120	West Amarillo Creek Project Planning - Amarillo Country Club Channel Reach (City of Amarillo)	Evaluate project to quantify benefits, evaluate impacts and begin design. Improvement includes installing and replacing concrete boxes, improving the (channel, and replacing 2 driveway structures. Project identified from 2019 Amarillo DMP.	01000003, 01000004	Potter	11090105	110901050308	Lake Meredith	Project Planning	10.2	Riverine	Amarillo	Potter, Panhandle Regional Planning Commission, Red River Authority of Texas, Canadian River Municipal Water Authority, Amarillo	No	\$250,000	Amarillo, \$141,000	69	60	159	0	2	2	3.3	123.9	2006	2010
011000121	West Amarillo Creek Project Planning - Partridge/Cloud Crest Channel Reach (City of Amarillo)	Evaluate project to quantify benefits, evaluate impacts and begin design. Improvements to West Amarillo Creek Study Area - Partridge/Cloud Crest Channel Reach. Project identified from 2019 Amarillo DMP.	01000003, 01000004	Potter	11090105	110901050308	Lake Meredith	Project Planning	11.1	Riverine	Amarillo	Potter, Panhandle Regional Planning Commission, Red River Authority of Texas, Canadian River Municipal Water Authority, Amarillo	No	\$250,000	Amarillo, \$143,000	48	37	1,864	1	2	2	5.0	187.6	2006	2010
011000122	Quail Creek Channel from Plum Creek Storm Channel Reach (City of Amarillo)	Improvements to Quail Creek Channel from	01000003, 01000004	Potter	11090105	110901050308	Lake Meredith	Project Planning	11.1	Riverine	Amarillo	Potter, Panhandle Regional Planning Commission, Red River Authority of Texas, Canadian River Municipal Water Authority, Amarillo	No	\$250,000	Amarillo, \$88,000	48	37	1,864	1	2	2	5.0	187.6	2006	2010
011000123	East Amarillo Creek Project Planning - Lower East Amarillo Creek Channel Reach (City of Amarillo)	Evaluate project to quantify benefits,	01000003, 01000004	Potter	11090105	110901050402	Lake Meredith	Project Planning	19.0	Riverine	Amarillo	Potter, Panhandle Regional Planning Commission, Red River Authority of Texas, Canadian River Municipal Water Authority, Amarillo	No	\$250,000	Amarillo, \$396,000	198	151	351	1	0	0	10.7	182.0	2006	2010
011000124		evaluate impacts and begin design.		Potter	11090105	110901050402	Lake Meredith	Project Planning	19.0	Riverine	Amarillo	Potter, Panhandle Regional Planning Commission, Red River Authority of Texas, Canadian River Municipal Water Authority, Amarillo	No	\$250,000	Amarillo, \$588,000	198	151	351	1	0	0	10.7	182.0	2006	2010
011000125	East Amarillo Creek Project Planning - Valley Park Tributary Channel Reach (City of Amarillo)	evaluate impacts and begin design. Improvements include modifying and	01000003, 01000004	Potter	11090105	110901050402	Lake Meredith	Project Planning	19.0	Riverine	Amarillo	Potter, Panhandle Regional Planning Commission, Red River Authority of Texas, Canadian River Municipal Water Authority, Amarillo	No	\$250,000	Amarillo, \$202,000	198	151	351	1	0	0	10.7	182.0	2006	2010
011000126	SE 34th/ Grand at Comanche Golf Course Channel (City of Amarillo)	Evaluate project to quantify benefits, evaluate impacts and begin design. Improvements to SE 34th/ Grand at Comanche Golf Course Channel. Project identified from 2019 Amarillo DMP.	01000003, 01000004	Randall	11120103	111201030106	Upper Prairie Dog Town Fork Red	Project Planning	10.8	Riverine and Playa	Randall, Amarillo	Randall, Panhandle Regional Planning Commission, Red River Authority of Texas, Canadian River Municipal Water Authority, Amarillo	No	\$250,000	Randall & Amarillo, \$165,000	14	8	22	0	0	0	4.2	223.9	2006	2010
011000127	West Amarillo Creek Project Planning - Westcliff Channel Reach (City of Amarillo)	Evaluate project to quantify benefits, evaluate impacts and begin design. Improvements include 2 additional 36" RCP at Kouba Drive and improving channel from	01000003, 01000004	Potter	11090105	110901050308	Lake Meredith	Project Planning	10.2	Riverine	Amarillo	Potter, Panhandle Regional Planning Commission, Red River Authority of Texas, Canadian River Municipal Water Authority, Amarillo	No	\$250,000	Amarillo, \$74,000	69	60	159	0	2	2	3.3	123.9	2006	2010
011000128	West Amarillo Creek Project Planning - Wolfin Avenue Channel Reach (City of Amarillo)	Evaluate project to quantify benefits, evaluate impacts and begin design. Improvements include additional RCPs, installing concrete boxes, improving channel, and installing RCP with inlet and outlet structure. Project identified from 2019 Amarillo DMP.	01000003, 01000004	Potter	11090105	110901050308	Lake Meredith	Project Planning	11.1	Riverine	Amarillo	Potter, Panhandle Regional Planning Commission, Red River Authority of Texas, Canadian River Municipal Water Authority, Amarillo	No	\$250,000	Amarillo, \$578,000	48	37	1,864	1	2	2	5.0	187.6	2006	2010

FME ID	FME Name	Description	Associated Goals	Counties	HUC8s	HUC12s	Watershed Name	Study Type	FME Area (sqmi)	Flood Risk Type (Riverine, Coastal, Urban, Playa Other)	Sponsor	Entities with Oversight	Emergency Need (Y/N)	Estimated Study Cost (\$)	Potential Funding Sources and Amount	Estimated number of structures at flood risk	Residential structures at flood risk	Estimated Population at flood risk		Number of low water crossings at flood risk (#)		Estimated length of road at flood risk (Miles)		Existing or Anticipated Models (year)	Existing or Anticipated Maps (year)
011000129	West Amarillo Creek Project Planning - Tascosa/Westwood Channel Reach (City of Amarillo)	Evaluate project to quantify benefits, evaluate impacts and begin design. Improvements to West Amarillo Creek Study Area - Tascosa/Westwood Channel Reach. Project identified from 2019 Amarillo DMP.	01000003, 01000004	Potter	11090105	110901050308	Lake Meredith	Project Planning	10.2	Riverine	Amarillo	Potter, Panhandle Regional Planning Commission, Red River Authority of Texas, Canadian River Municipal Water Authority, Amarillo	No	\$250,000	Amarillo, \$161,000	69	60	159	0	2	2	3.3	123.9	2006	2010
011000130	East Amarillo Creek Project Planning - Ross Rogers Tributary Channel Reach (City of Amarillo)	Evaluate project to quantify benefits, evaluate impacts and begin design. Improvements include replacing arch CMP with concrete boxes, raising roads, and installing an additional concrete box. Project identified from 2019 Amarillo DMP.	01000003, 01000004	Potter	11090105	110901050402	Lake Meredith	Project Planning	19.0	Riverine	Amarillo	Potter, Panhandle Regional Planning Commission, Red River Authority of Texas, Canadian River Municipal Water Authority, Amarillo	No	\$250,000	Amarillo, \$129,000	198	151	351	1	0	0	10.7	182.0	2006	2010
011000131	Planning - Diamond	Evaluate project to quantify benefits, evaluate impacts and begin design. Proposed improvement include new 750 GMP pumping station with 8" suction line, and new 8" force main. Project identified from 2019 Amarillo DMP.		Randall	11120103	111201030101	Upper Prairie Dog Town Fork Red	Project Planning	1.7	Riverine F	Randall, Amarillo	Randall, Panhandle Regional Planning Commission, Red River Authority of Texas, Canadian River Municipal Water Authority, Amarillo	No	\$250,000	Randall & Amarillo, \$137,000	5	4	12	0	0	0	2.1	0.0	2006	2010
011000132	Playa No. 7 Project Planning (City of Amarillo)	Evaluate project to quantify benefits, evaluate impacts and begin design. Proposed improvements include excavating 100,000 CY, add new 3,000 GPM pumping station withsuction line, and add new force main. Project identified from 2019 Amarillo DMP.	01000003, 01000004	Randall	11120103	111201030101	Upper Prairie Dog Town Fork Red	Project Planning	2.9	Riverine and F Playa	Randall, Amarillo	Randall, Panhandle Regional Planning Commission, Red River Authority of Texas, Canadian River Municipal Water Authority, Amarillo	No	\$250,000	Randall & Amarillo, \$248,000	31	21	58	0	o	0	2.1	19.1	2006	2010
011000133	McCarty Lake Project Planning (City of Amarillo)	Evaluate project to quantify benefits, evaluate impacts and begin design. Excavate 900,000 CY. Raise street and install equalization culverts. Add new pumping station with suction line, and add new force main. Project identified from 2019 Amarillo DMP.	01000003, 01000004	Randall	11120103	111201030101	Upper Prairie Dog Town Fork Red	Project Planning	6.3	Riverine and Playa	Randall, Amarillo	Randall, Panhandle Regional Planning Commission, Red River Authority of Texas, Canadian River Municipal Water Authority, Amarillo	No	\$382,000	Randall & Amarillo, \$2,007,000	200	172	680	0	0	0	12.8	53.6	2006	2010
011000134	Willow Grove Project Planning (City of Amarillo)	Evaluate project to quantify benefits, evaluate impacts and begin design. Excavate ~5,000 CY to El. 3564.0 to connect two playa chambers. Add new 500 GPM pumping station with 8" suction line and 6" force main. Project identified from 2019 Amarillo DMP.	01000003, 01000004	Randall	11120103	111201030102	Upper Prairie Dog Town Fork Red	Project Planning	1.7	Riverine F	Randall, Amarillo	Randall, Panhandle Regional Planning Commission, Red River Authority of Texas, Canadian River Municipal Water Authority, Amarillo	No	\$250,000	Randall & Amarillo, \$234,000	238	222	730	0	0	0	4.0	0.0	2006	2010
011000135	Bennett Lake Project Planning (City of Amarillo)	Evaluate project to quantify benefits, evaluate impacts and begin design. Excavate 140,000 CY, add new 5,000 GPM pumping station with suction line, add several force mains at various sizes. Project identified from 2019 Amarillo DMP.	01000003, 01000004	Randall	11120103	111201030101	Upper Prairie Dog Town Fork Red	Project Planning	1.3	Riverine F	Randall, Amarillo	Randall, Panhandle Regional Planning Commission, Red River Authority of Texas, Canadian River Municipal Water Authority, Amarillo	No	\$556,000	Randall & Amarillo, \$2,918,000	49	21	438	0	0	0	2.9	0.0	2006	2010
011000136	Lawrence Lake Project Planning (City of Amarillo)	Evaluate project to quantify benefits, evaluate impacts and begin design. Add new 3,000 GMP pumps at both pumps, replace 15" PV with 20", and replace 16" STL with 24". Project identified from 2019 Amarillo DMP.	01000003, 01000004	Potter	11120103	111201030101	Upper Prairie Dog Town Fork Red	Project Planning	9.1	Riverine	Amarillo	Potter, Panhandle Regional Planning Commission, Red River Authority of Texas, Canadian River Municipal Water Authority, Amarillo	No	\$250,000	Amarillo, \$644,000	133	111	626	1	0	0	19.1	0.0	2006	2010
011000137	Playa No. 34 Project Planning (City of Amarillo)	Evaluate project to quantify benefits, evaluate impacts and begin design. Improvements include adding an outfall channel. Project identified from 2019 Amarillo DMP.	01000003, 01000004	Potter, Randall	11120103	111201030107	Upper Prairie Dog Town Fork Red	Project Planning	4.1	Riverine and Playa	Randall, Amarillo	Potter, Randall, Panhandle Regional Planning Commission, Red River Authority of Texas, Canadian River Municipal Water Authority, Amarillo	No	\$250,000	Randall & Amarillo, \$118,000	5	5	13	0	0	0	1.6	133.7	2006	2010
011000138	Wild Horse Lake Project Planning (City of Amarillo)	Evaluate project to quantify benefits, evaluate impacts and begin design. Improvements include adding a 30° relief culvert and a new junction box w/ flap gate. Project identified from 2019 Amarillo DMP.	01000003, 01000004	Potter	11090105	110901050402	Lake Meredith	Project Planning	3.7	Riverine and Playa	Amarillo	Potter, Panhandle Regional Planning Commission, Red River Authority of Texas, Canadian River Municipal Water Authority, Amarillo	No	\$250,000	Amarillo, \$100,000	30	4	295	1	0	0	2.1	0.0	2006	2010
011000139	West Amarillo Creek Project Planning - AISD/B I- 40/MediPark (City of Amarillo)	Evaluate project to quantify benefits, evaluate impacts and begin design. Improvements to West Amarillo Creek Study Area - AISD/B I-40/MedIPark. Project identified from 2019 Amarillo DMP.	01000003, 01000004	Potter	11090105	110901050308	Lake Meredith	Project Planning	11.1	Riverine	Amarillo	Potter, Panhandle Regional Planning Commission, Red River Authority of Texas, Canadian River Municipal Water Authority, Amarilio	No	\$250,000	Amarillo, \$383,000	48	37	1,864	1	2	2	5.0	187.6	2006	2010
011000140	East Amarillo Creek Project Planning - North Bolton St. Storm Sewer (City of Amarillo)	Evaluate project to quantify benefits, evaluate impacts and begin design. Improvements include adding 1 new 42" RCP and 2 new 48" RCP. Project identified from 2019 Amarillo DMP.	01000003, 01000004	Potter	11090105	110901050402	Lake Meredith	Project Planning	19.0	Riverine	Amarillo	Potter, Panhandle Regional Planning Commission, Red River Authority of Texas, Canadian River Municipal Water Authority, Amarillo	No	\$250,000	Amarillo, \$166,000	198	151	351	1	0	0	10.7	182.0	2006	2010
011000141	McCarty Lake Project Planning - Fulton/ Hampton Storm Sewer (City of Amarillo)	Evaluate project to quantify benefits, evaluate impacts and begin design. Improvements to McCarty Lake Study Area - Fulton/ Hampton Storm Sewer. Project identified from 2019 Amarillo DMP.	01000003, 01000004	Randall	11120103	111201030101	Upper Prairie Dog Town Fork Red	Project Planning	6.3	Riverine and Playa	Randall, Amarillo	Randall, Panhandle Regional Planning Commission, Red River Authority of Texas, Canadian River Municipal Water Authority, Amarillo	No	\$250,000	Randall & Amarillo, \$661,000	200	172	680	0	0	0	12.8	53.6	2006	2010
011000142	Playa No. 4 Outfall (City of Amarillo)	Evaluate project to quantify benefits, evaluate impacts and begin design. Improvements to Playa No. 4 Outfall. Project identified from 2019 Amarillo DMP.	01000003, 01000004	Randall	11120102, 11120103	111201020303, 111201030101	Palo Duro, Upper Prairie Dog Town Fork Red	Project Planning	2.9	Riverine and Playa	Randall, Amarillo	Randall, Panhandle Regional Planning Commission, Red River Authority of Texas, Amarillo	No	\$250,000	Randall & Amarillo, \$526,000	87	87	280	0	O	0	2.1	51.5	2006	2010

FME ID	FME Name	Description	Associated Goals	Counties	HUC8s	HUC12s	Watershed Name	Study Type	FME Area (sqmi)	Flood Risk Type (Riverine, Coastal, Urban, Playa Other)	Sponsor	Entities with Oversight	Emergency Need (Y/N)	Estimated Study Cost (\$)	Potential Funding Sources and Amount	Estimated number of structures at flood risk	Residential structures at flood risk	Estimated Population at flood risk		Number of low water crossings at flood risk (#)	Estimated number of road closures (#)	Estimated length of roads at flood risk (Miles)	Estimated active farm & ranch land at flood risk (acres)	Existing or Anticipated Models (year)	Existing or Anticipated Maps (year)
011000143	McDonald Lake Project Planning - Wesley, Tripp/Van Winkle Storm Sewer (City of Amarillo)	Evaluate project to quantify benefits, evaluate impacts and begin design. Improvements to McDonald Lake Study Area - Wesley, Tripp/Van Winkle Storm Sewer. Project identified from 2019 Amarillo DMP.	01000003, 01000004	Randall	11120103	111201030101	Upper Prairie Dog Town Fork Red	Project Planning	1.9	Riverine	Randall, Amarillo	Randall, Panhandle Regional Planning Commission, Red River Authority of Texas, Canadian River Municipal Water Authority, Amarillo	No	\$250,000	Randall & Amarillo, \$143,000	13	11	46	0	0	0	4.4	1.0	2006	2010
011000144	McDonald Lake Project Planning - Walmart/ Lowes Storm Sewer (City of Amarillo)	Evaluate project to quantify benefits, evaluate impacts and begin design. Improvements to McDonald Lake Study Area - Walmart/ Lowes Storm Sewer. Project identified from 2019 Amarillo DMP.	01000003, 01000004	Randall	11120103	111201030101	Upper Prairie Dog Town Fork Red	Project Planning	1.9	Riverine	Randall, Amarillo	Randall, Panhandle Regional Planning Commission, Red River Authority of Texas, Canadian River Municipal Water Authority, Amarillo	No	\$250,000	Randall & Amarillo, \$241,000	13	11	46	0	0	0	4.4	1.0	2006	2010
011000145	Lawrence Lake Outfall (City of Amarillo)	Evaluate project to quantify benefits, evaluate impacts and begin design. Project improvements include 2 inlet boxes and parallel relief line that will outfall at the current cascaded outfall. Project identified from 2019 Amarillo DMP.	01000003, 01000004	Potter, Randall	11120103	111201030101	Upper Prairie Dog Town Fork Red	Project Planning	9.1	Riverine	Randall, Amarillo	Potter, Randall, Panhandle Regional Planning Commission, Red River Authority of Texas, Canadian River Municipal Water Authority, Amarillo	No	\$250,000	Randall & Amarillo, \$206,000	133	111	626	1	0	0	19.1	0.0	2006	2010
011000146	Playa No. 7 Coulter/Loop 335 Storm Sewer (City of Amarillo)	Evaluate project to quantify benefits, evaluate impacts and begin design. Improvements to Playa No. 7 Coulter/Loop 335 Storm Sewer. System takes flow from Playa watersheds 11 and 14 and outflows to Playa 7. Project identified from 2019 Amarillo DMP.	01000003, 01000004	Randall	11120103	111201030101	Upper Prairie Dog Town Fork Red	Project Planning	4.6	Riverine and Playa	Randall, Amarillo	Randall, Panhandle Regional Planning Commission, Red River Authority of Texas, Canadian River Municipal Water Authority, Amarillo	No	\$250,000	Randall & Amarillo, \$473,000	6	5	16	0	0	0	4.1	57.4	2006	2010
011000147	McCarty Lake Project Planning - Downstream I-27 (City of Amarillo)	Evaluate project to quantify benefits, evaluate impacts and begin design. Proposed improvements consist of constructing a relief interceptor sized to take storm flows to McCarty Lake. Project identified from 2019 Amarillo DMP.	01000003, 01000004	Randall	11120103	111201030101	Upper Prairie Dog Town Fork Red	Project Planning	6.3	Riverine and Playa	Randall, Amarillo	Randall, Panhandle Regional Planning Commission, Red River Authority of Texas, Canadian River Municipal Water Authority, Amarillo	No	\$383,000	Randall & Amarillo, \$2,011,000	200	172	680	0	0	o	12.8	53.6	2006	2010
011000148	McCarty Lake Project Planning - Hillside/Hampton Storm Sewer (1B) (City of Amarillo)	Evaluate project to quantify benefits, evaluate impacts and begin design. Proposed improvements include adding storm drain, adding parallel system, and then connecting to the existing crossing. Project identified from 2019 Amarillo DMP.	01000003, 01000004	Randall	11090105, 11120103	110901050308, 111201030101	Lake Meredith, Upper Prairie Dog Town Fork Red	Project Planning	6.3	Riverine and Playa	Randall, Amarillo	Randall, Panhandle Regional Planning Commission, Red River Authority of Texas, Canadian River Municipal Water Authority, Amarillo	No	\$250,000	Randall & Amarillo, \$1,020,000	200	172	680	0	0	0	12.8	53.6	2006	2010
011000149	Willow Grove Project Planning - Rushmore/Hayden Storm Sewer (City of Amarillo)	Evaluate project to quantify benefits, evaluate impacts and begin design. Replace four pipes with 60" or 66" pipes. Project identified from 2019 Amarillo DMP.	01000003, 01000004	Randall	11120103	111201030102	Upper Prairie Dog Town Fork Red	Project Planning	1.7	Riverine	Randall, Amarillo	Randall, Panhandle Regional Planning Commission, Red River Authority of Texas, Canadian River Municipal Water Authority, Amarillo	No	\$250,000	Randall & Amarillo, \$244,000	238	222	730	0	0	o	4.0	0.0	2006	2010
011000150	Gooch Lake Project Planning - 27th Ave/RR Storm	Evaluate project to quantify benefits, evaluate impacts and begin design. Improvements include adding inlets, a 24" RCP lateral, and a manhole. Project identified from 2019 Amarillo DMP.	01000003, 01000004	Potter	11120103	111201030106	Upper Prairie Dog Town Fork Red	Project Planning	10.8	Riverine and Playa	Amarillo	Potter, Panhandle Regional Planning Commission, Red River Authority of Texas, Canadian River Municipal Water Authority, Amarillo	No	\$250,000	Amarillo, \$85,000	14	8	22	0	0	0	4.2	223.9	2006	2010
011000151	Wild Horse Lake Project Planning - ONG/Lipscomb Storm Sewer (City of Amarillo)	Evaluate project to quantify benefits, evaluate impacts and begin design. Improvements include replacing 5 pipes with larger diameters, adding two RCP, and adding a new diversion structure. Project identified from 2019 Amarillo DMP.		Potter	11090105, 11120103	110901050402, 111201030101	Lake Meredith, Upper Prairie Dog Town Fork Red	Project Planning	3.7	Riverine and Playa	Amarillo	Potter, Panhandle Regional Planning Commission, Red River Authority of Texas, Canadian River Municipal Water Authority, Amarillo	No	\$250,000	Amarillo, \$756,000	30	4	295	1	0	0	2.1	0.0	2006	2010
011000152	McDonald Lake Project Planning - Coulter Street Storm Sewer (City of Amarillo)	Evaluate project to quantify benefits, evaluate impacts and begin design. Improvements include adding 36" RCP parallel to several pipes, adding 6 new RCP, and replacing the 72" RCP with a 84" RCP. Project identified from 2019 Amarillo DMP.	01000003, 01000004	Randall	11120103	111201030101	Upper Prairie Dog Town Fork Red	Project Planning	1.9	Riverine	Randall, Amarillo	Randall, Panhandle Regional Planning Commission, Red River Authority of Texas, Canadian River Municipal Water Authority, Amarillo	No	\$250,000	Randall & Amarillo, \$383,000	13	11	46	0	0	o	4.4	1.0	2006	2010
011000153	Lawrence Lake Project Planning - Dilday Draw Storm Sewer (City of Amarillo)	Evaluate project to quantify benefits, evaluate impacts and begin design. Improvements include channel improvement on several RCP, replacing a 54" and 48" RCP with 60" RCP and adding 30" PCP parallel to 72" RCP. Project identified from 2019 Amarillo DMP.	01000003, 01000004	Potter	11120103	111201030101	Upper Prairie Dog Town Fork Red	Project Planning	9.1	Riverine	Amarillo	Potter, Panhandle Regional Planning Commission, Red River Authority of Texas, Canadian River Municipal Water Authority, Amarillo	No	\$250,000	Amarillo, \$196,000	133	111	626	1	0	0	19.1	0.0	2006	2010
011000154	Lawrence Lake Project Planning - Fleetwood Drive Storm Sewer (City of Amarillo)	Evaluate project to quantify benefits, evaluate impacts and begin design. Replace pipes with ones with larger diameters, add three new pipes, and connect two pipes in three locations. Project identified from 2019 Amarillo DMP.	01000003, 01000004	Randall	11120103	111201030101	Upper Prairie Dog Town Fork Red	Project Planning	9.1	Riverine	Randall, Amarillo	Randall, Panhandle Regional Planning Commission, Red River Authority of Texas, Canadian River Municipal Water Authority, Amarillo	No	\$250,000	Randall & Amarillo, \$589,000	133	111	626	1	0	o	19.1	0.0	2006	2010
011000155	Lawrence Lake Project Planning - Julian Blvd. Storm Sewer (City of Amarillo)	Evaluate project to quantify benefits, evaluate impacts and begin design. Proposed improvements consist of adding a major trunkline, and a lateral and inlets. Project identified from 2019 Amarillo DMP.	01000003, 01000004	Potter	11120103	111201030101	Upper Prairie Dog Town Fork Red	Project Planning	9.1	Riverine	Amarillo	Potter, Panhandle Regional Planning Commission, Red River Authority of Texas, Canadian River Municipal Water Authority, Amarillo	No	\$250,000	Amarillo, \$218,000	133	111	626	1	0	0	19.1	0.0	2006	2010

FME ID	FME Name	Description	Associated Goals	Counties	HUC8s	HUC12s	Watershed Name	Study Type	FME Area (sqmi)	Flood Risk Type (Riverine, Coastal, Urban, Playa Other)	Sponsor	Entities with Oversight	Emergency Need (Y/N)	Estimated Study Cost (\$)	Potential Funding Sources and Amount	Estimated number of structures at flood risk	Residential structures at flood risk	Estimated Population at flood risk		Number of low water crossings at flood risk (#)	Estimated number of road closures (#)	Estimated length of road at flood risk (Miles)	Estimated active farm & ranch land at flood risk (acres)	Existing or Anticipated Models (year)	Existing or Anticipated Maps (year)
011000156	Lawrence Lake Project Planning - Olsen/Emil Storm Sewer (City of Amarillo)	Evaluate project to quantify benefits, evaluate impacts and begin design. Proposed improvements include new inlets and laterals, and upsizing existing laterals and trunk line through the outfall. Project identified from 2019 Amarillo DMP.	01000003, 01000004	Potter, Randall	11120103	111201030101	Upper Prairie Dog Town Fork Red	Project Planning	9.1	Riverine	Randall, Amarillo	Potter, Randall, Panhandle Regional Planning Commission, Red River Authority of Texas, Canadian River Municipal Water Authority, Amarillo	No	\$250,000	Randall & Amarillo, \$567,000	133	111	626	1	0	0	19.1	0.0	2006	2010
011000157	Lawrence Lake Project Planning - SW 26th Avenue Storm Sewer (City of Amarillo)	Evaluate project to quantify benefits, evaluate impacts and begin design. Proposed improvements include adding multiple inlets and laterals and connecting them into an existing parallel line. Project identified from 2019 Amarillo DMP.	01000003, 01000004	Potter, Randall	11120103	111201030101	Upper Prairie Dog Town Fork Red	Project Planning	9.1	Riverine	Randall, Amarillo	Potter, Randall, Panhandle Regional Planning Commission, Red River Authority of Texas, Canadian River Municipal Water Authority, Amarillo	No	\$250,000	Randall & Amarillo, \$419,000	133	111	626	1	0	0	19.1	0.0	2006	2010
011000158	Wild Horse Lake Improvement (City of Amarillo)	Evaluate project to quantify benefits, evaluate impacts and begin design. Improvements to Wild Horse Lake. Project identified from 2019 Amarillo DMP.	01000003, 01000004	Potter	11090105	110901050402	Lake Meredith	Project Planning	3.7	Riverine and Playa	Amarillo	Potter, Panhandle Regional Planning Commission, Red River Authority of Texas, Canadian River Municipal Water Authority, Amarillo	No	\$250,000	Amarillo, \$102,000	30	4	295	1	0	o	2.1	0.0	2006	2010
011000159	McCarty Lake Project Planning - Hillside/Hampton Storm Sewer (2A) (City of Amarillo)	Evaluate project to quantify benefits, evaluate impacts and begin design. Proposed improvements include the interceptor and inlets and parallel storm drain to direct flow into the existing storm drain system. Project identified from 2019 Amarillo DMP.	01000003, 01000004	Randall	11090105, 11120103	110901050308, 111201030101	Lake Meredith, Upper Prairie Dog Town Fork Red	Project Planning	6.3	Riverine and Playa	Randall, Amarillo	Randall, Panhandle Regional Planning Commission, Red River Authority of Texas, Canadian River Municipal Water Authority, Amarillo	No	\$250,000	Randall & Amarillo, \$880,000	200	172	680	0	0	0	12.8	53.6	2006	2010
011000160	McCarty Lake Project Planning - Hillside/Hampton Storm Sewer (2B) (City of Amarillo)	Evaluate project to quantify benefits, evaluate impacts and begin design. Proposed improvements include inlets and capacity, including extending the storm drain to tie into the Catalpa storm drain and outfall. Project identified from 2019 Amarillo DMP.	01000003, 01000004	Randall	11090105, 11120103	110901050308, 111201030101	Lake Meredith, Upper Prairie Dog Town Fork Red	Project Planning	6.3	Riverine and Playa	Randall, Amarillo	Randall, Panhandle Regional Planning Commission, Red River Authority of Texas, Canadian River Municipal Water Authority, Amarillo	No	\$250,000	Randall & Amarillo, \$422,000	200	172	680	0	0	0	12.8	53.6	2006	2010
011000161	Playa 4 Watershed Study (City of Amarillo)	Perform H&H modeling, develop conceptual alternatives and OPCC, and rank projects. Marked as high priority in 2019 Amarillo DMP	01000001, 01000002	Randall	11120102, 11120103	111201020303, 111201030101	Palo Duro, Upper Prairie Dog Town Fork Red	Watershed Planning	2.9	Riverine and Playa	Randall, Amarillo	Randall, Panhandle Regional Planning Commission, Red River Authority of Texas, Canadian River Municipal Water Authority, Amarillo	No	\$431,000	Randall & Amarillo, \$108,000	87	87	280	0	0	0	2.1	51.5	2006	2010
011000162	McDonald Lake Watershed Study (City of Amarillo)	Perform H&H modeling, develop conceptual alternatives and OPCC, and rank projects. Marked as high priority in 2019 Amarillo DMP	01000001, 01000002	Randall	11120103	111201030101	Upper Prairie Dog Town Fork Red	Watershed Planning	1.9	Riverine	Randall, Amarillo	Randall, Panhandle Regional Planning Commission, Red River Authority of Texas, Canadian River Municipal Water Authority, Amarillo	No	\$282,000	Randall & Amarillo, \$71,000	13	11	46	0	0	0	4.4	1.0	2006	2010
011000163	Playa 8 Watershed Study (City of Amarillo)	Perform H&H modeling, develop conceptual alternatives and OPCC, and rank projects. Marked as high priority in 2019 Amarillo DMP	01000001, 01000002	Randall	11120102, 11120103	111201020303, 111201030101	Palo Duro, Upper Prairie Dog Town Fork Red	Watershed Planning	1.9	Riverine and Playa	Randall, Amarillo	Randall, Panhandle Regional Planning Commission, Red River Authority of Texas, Canadian River Municipal Water Authority, Amarillo	No	\$284,000	Randall & Amarillo, \$71,000	7	5	20	0	0	0	1.2	53.9	2006	2010
011000164	Lawrence Lake Watershed Study (City of Amarillo)	Perform H&H modeling, develop conceptual alternatives and OPCC, and rank projects. Marked as very high priority in 2019 Amarillo DMP	01000001, 01000002	Potter, Randall	11090105, 11120103	110901050308, 110901050402, 111201030101, 111201030106	Lake Meredith, Upper Prairie Dog Town Fork Red	Watershed Planning	9.1	Riverine	Randall, Amarillo	Potter, Randall, Panhandle Regional Planning Commission, Red River Authority of Texas, Canadian River Municipal Water Authority, Amarillo	No	\$1,000,000	Randall & Amarillo, \$250,000	133	111	626	1	0	0	19.1	0.0	2006	2010
011000165	Bennett Lake Watershed Study (City of Amarillo)	Perform H&H modeling, develop conceptual alternatives and OPCC, and rank projects. Marked as very high priority in 2019 Amarillo DMP	01000001, 01000002	Randall	11120103	111201030101, 111201030102	Upper Prairie Dog Town Fork Red	Watershed Planning	1.3	Riverine	Randall, Amarillo	Randall, Panhandle Regional Planning Commission, Red River Authority of Texas, Canadian River Municipal Water Authority, Amarillo	No	\$195,000	Randall & Amarillo, \$49,000	49	21	438	0	0	0	2.9	0.0	2006	2010
011000166	Playa 11 Watershed Study (City of Amarillo)	Perform H&H modeling, develop conceptual alternatives and OPCC, and rank projects. Marked as high priority in 2019 Amarillo DMP	01000001, 01000002	Randall	11120103	111201030101	Upper Prairie Dog Town Fork Red	Watershed Planning	2.9	Riverine and Playa	Randall, Amarillo	Randall, Panhandle Regional Planning Commission, Red River Authority of Texas, Canadian River Municipal Water Authority, Amarillo	No	\$424,000	Randalll & Amarillo, \$106,000	1	1	4	0	0	0	2.0	57.4	2006	2010
011000167	Diamond Horseshoe Lake Watershed Study (City of Amarillo)	Perform H&H modeling, develop conceptual alternatives and OPCC, and rank projects. Marked as high priority in 2019 Amarillo DMP	01000001, 01000002	Randall	11120103	111201030101	Upper Prairie Dog Town Fork Red	Watershed Planning	1.7	Riverine	Randall, Amarillo	Randall, Panhandle Regional Planning Commission, Red River Authority of Texas, Canadian River Municipal Water Authority, Amarillo	No	\$247,000	Randall & Amarillo, \$62,000	5	4	12	0	0	0	2.1	0.0	2006	2010
011000168	McCarty Lake Watershed Study (City of Amarillo)	Perform H&H modeling, develop conceptual alternatives and OPCC, and rank projects. Marked as high priority in 2019 Amarillo DMP	01000001, 01000002	Randall	11120103	111201030101, 111201030102	Upper Prairie Dog Town Fork Red	Watershed Planning	6.3	Riverine and Playa	Randall, Amarillo	Randall, Panhandle Regional Planning Commission, Red River Authority of Texas, Canadian River Municipal Water Authority, Amarillo	No	\$923,000	Randall & Amarillo, \$231,000	200	172	680	0	0	0	12.8	53.6	2006	2010
011000169		Perform H&H modeling, develop conceptual alternatives and OPCC, and rank projects. Marked as very high priority in 2019 Amarillo DMP	01000001, 01000002	Randall	11120103	111201030101, 111201030102	Upper Prairie Dog Town Fork Red	Watershed Planning	1.7	Riverine	Randall, Amarillo	Randall, Panhandle Regional Planning Commission, Red River Authority of Texas, Canadian River Municipal Water Authority, Amarillo	No	\$246,000	Randall & Amarillo, \$62,000	238	222	730	0	0	0	4.0	0.0	2006	2010
011000170		Perform H&H modeling, develop conceptual alternatives and OPCC, and rank projects. Marked as high priority in 2019 Amarillo DMP	01000001, 01000002	Potter	11120103	111201030107, 111201030501	Upper Prairie Dog Town Fork Red	Watershed Planning	2.9	Riverine and Playa	Amarillo	Potter, Panhandle Regional Planning Commission, Red River Authority of Texas, Canadian River Municipal Water Authority, Amarillo	No	\$420,000	Amarillo, \$105,000	0	0	0	0	0	0	0.6	67.8	2006	2010
011000171	Wild Horse Lake Watershed Study (City of Amarillo)	Perform H&H modeling, develop conceptual alternatives and OPCC, and rank projects. Marked as very high priority in 2019 Amarillo DMP	01000001, 01000002	Potter	11090105, 11120103	110901050308, 110901050309, 110901050402, 111201030101, 111201030106	Lake Meredith, Upper Prairie Dog Town Fork Red	Watershed Planning	3.7	Riverine and Playa	Amarillo	Potter, Panhandle Regional Planning Commission, Red River Authority of Texas, Canadian River Municipal Water Authority, Amarillo	No	\$548,000	Amarillo, \$137,000	30	4	295	1	0	0	2.1	0.0	2006	2010
011000172	Pump Station Rehab (City of Amarillo)	Evaluate six current pump stations to identify improvements; selected based on stakeholder feedback	01000003, 01000004	Potter, Randall	11090105, 11120103, 11120301	110901050308, 110901050309, 110901050402, 111201030101, 111201030102, 111201030106, 111201030107, 111203010101, 111203010102	Lake Meredith, Upper Prairie Dog Town Fork Red, Upper North Fork Red	Preparedness	101.6	Riverine and Playa	Randall, Canyon	Potter, Randall, Panhandle Regional Planning Commission, Red River Authority of Texas, Canadian River Municipal Water Authority, Amarillo	No	\$125,000	None	1,703	1,382	8,883	7	6	6	102.9	212.8	2006	2010

FME ID	FME Name	Description	Associated Goals	Counties	HUC8s	HUC12s	Watershed Name	Study Type	FME Area (sqmi)	Flood Risk Type (Riverine, Coastal, Urban, Playa Other)	Sponsor	Entities with Oversight	Emergency Need (Y/N)	Estimated Study Cost (\$)	Potential Funding Sources and Amount	Estimated number of structures at flood risk	Residential structures at flood risk	Estimated Population at flood risk		Number of low water crossings at flood risk (#)	Estimated number of road closures (#)	Estimated length of roads at flood risk (Miles)	Estimated active farm & ranch land at flood risk (acres)	Existing or Anticipated Models (year)	Existing or Anticipated Maps (year)
011000173	Convert Playa ASAPP Models into ICPR (City of Amarillo)	Create Streamline Technologies ICPR Version 4 model of Amarillo Playas in order to more easily update and use models	01000001, 01000002	Potter, Randall	11090105, 11120103, 11120301	110901050308, 110901050309, 110901050402, 111201030101, 111201030102, 111201030106, 111201030107, 111203010101, 111203010102	Lake Meredith, Upper Prairie Dog Town Fork Red, Upper North Fork Red	Watershed Planning	101.6	Riverine and Playa	Randall, Amarillo	Potter, Randall, Panhandle Regional Planning Commission, Red River Authority of Texas, Canadian River Municipal Water Authority, Amarillo	No	\$500,000	Randall & Amarillo, \$125,000	1,703	1,382	8,883	7	6	6	102.9	212.8	2006	2010
011000174	Bivins Lake Dam Evaluation (City of Amarillo)	Evaluate Bivins Lake and dam to determine potential modifications to enhance flood control function; selected based on USACE report and stakeholder feedback	01000001, 01000002	Randall, Deaf Smith	11120102	111201020302	Palo Duro	Project Planning	32.8	Riverine and Playa	Randall, Amarillo	Randall, Deaf Smith, Panhandle Regional Planning Commission, Red River Authority of Texas	No	\$250,000	Randall & Amarillo, \$625,000	2	1	3	0	0	o	1.8	1,041.5	2006	2010
011000175	Spring Draw Watershed Study	Perform H&H modeling, develop conceptual alternatives and OPCC, and rank projects. Marked as high priority in 2019 Amarillo DMP. Joint effort between Amarillo, Canyon, and Randall County	01000001, 01000002	Potter, Randall	11120102	111201020303	Palo Duro	Watershed Planning	43.9	Riverine and Playa	Potter, Randall, Canyon	Potter, Randall, Panhandle Regional Planning Commission, Red River Authority of Texas, Amarillo, Canyon	No	\$499,000	None	52	49	115	0	1	1	5.1	858.4	2006	2010
011000176	Tributary to West Amarillo Creek Watershed Study (City of Amarillo)	Perform H&H modeling, develop conceptual alternatives and OPCC, and rank projects. Marked as high priority in 2019 Amarillo DMP	01000001, 01000002	Potter, Randall	11090105, 11120103	110901050308, 111201030101	Lake Meredith, Upper Prairie Dog Town Fork Red	Watershed Planning	11.1	Riverine	Randall, Amarillo	Potter, Randall, Panhandle Regional Planning Commission, Red River Authority of Texas, Canadian River Municipal Water Authority, Amarillo	No	\$1,000,000	Randall & Amarillo, \$250,000	48	37	1,864	1	2	2	5.0	187.6	2006	2010
011000177	Canyon Drainage Master Plan	Perform H&H modeling, develop conceptual alternatives and OPCC, and rank projects, with a focus on downtown Canyon. Project identified from HMAP	01000001, 01000002, 01000005, 01000006	Randall	11120101, 11120102, 11120103	111201010609, 111201020303, 111201020304, 111201030101	Tierra Blanca, Palo Duro, Upper Prairie Dog Town Fork Red	Watershed Planning	7.1	Riverine and Playa	Randall, Canyon	Randall, Panhandle Regional Planning Commission, Red River Authority of Texas, Canyon	No	\$250,000	None	206	193	823	0	7	7	15.0	150.3	2006	2010
011000178	Improve Storm Water Drainage and Control Systems (City of Canyon)	Initiate a centralized data collection program to identify recurring flooding locations based on citizen complaints and road maintenance logs; selected based on stakeholder feedback	01000001, 01000002, 01000005, 01000006	Randall	11120101, 11120102, 11120103	111201010609, 111201020303, 111201020304, 111201030101	Tierra Blanca, Palo Duro, Upper Prairie Dog Town Fork Red	Other	7.1	Riverine and Playa	Randall, Canyon	Randall, Panhandle Regional Planning Commission, Red River Authority of Texas, Canyon	No	\$50,000	None	206	193	823	0	7	7	15.0	150.3	2006	2010
011000179		Perform a detailed H&H study of the Wichita River watershed with a focus on the area in and around Wichita Falls; selected based on stakeholder feedback	01000001, 01000002	Wichita, Foard, Cottle, Motley, Wilbarger, Knox, King, Dickens, Baylor, Archer	11130204, 11130205, 11130206, 11130207	-	North Wichita, South Wichita, Wichita, Wichita	Watershed Planning	3174.1	Riverine and Playa	Wichita Falls	-	No	\$528,000	Wichita Falls, \$528,000	2,818	1,951	6,756	28	123	178	182.0	271,232.7	2018	2021
011000180	Improve Creek Crossing (City of Palisades)	Evaluate proposed improvements (upgrade bridge and increase channel flow) to current crossing to develop a cost, quantify benefits, evaluate impacts, and begin design. Project identified from survey response.	01000005, 01000006	Randall	11120103	111201030102, 111201030103	Upper Prairie Dog Town Fork Red	Project Planning	0.5	Riverine and Playa	Randall, Canyon	Randall, Panhandle Regional Planning Commission, Red River Authority of Texas, Palisades, Timbercreek Canyon	No	\$250,000	None	45	31	73	1	1	1	1.5	0.5	2006	2010
011000181	Clay County Drainage Master Plan	Perform H&H modeling, develop conceptual alternatives and OPCC, and rank projects; selected based on HMAPs	01000001, 01000002, 01000005, 01000006	Clay	11130102, 11130201, 11130206, 11130209	-	Blue-China, Farmers-Mud, Wichita, Wichita	Watershed Planning	985.0	Riverine	Clay	Montague, Clay, Wichita, Archer, Nortex Regional Planning Commission, Red River Authority of Texas, Wichita County Water Improvement District 2, Henrietta, Petrolia, Bellevue, Byers, Dean, Windthorst, Scotland, Jolly	No	\$500,000	None	128	0	265	0	64	122	63.9	94,917.6	2021	None
011000182	Baylor County Drainage Master Plan	Perform H&H modeling, develop conceptual alternatives and OPCC, and rank projects; selected based on HMAPs	01000001, 01000002, 01000005, 01000006	Baylor	11130204, 11130206, 11130207, 11130209	-	North Wichita, Wichita, Southern Beaver, Southern Beaver	Watershed Planning	506.1	Riverine and Playa	Baylor	Wichita, Foard, Wilbarger, Knox, Baylor, Archer, Nortex Regional Planning Commission, West Central Texas Council of Governments, Red River Authority of Texas, Brazos River Authority, Seymour	No	\$500,000	None	64	6	21	0	0	0	3.9	45,083.9	None	None
011000183	Culverts: Various Locations (City of Amarillo)	Evaluate project to quantify benefits, evaluate impacts and begin design. Improvements to culverts. Project identified from 2019 Amarillo DMP.	01000003, 01000004	Potter	11090105	110901050402	Lake Meredith	Project Planning	3.7	Riverine and Playa	Amarillo	Potter, Panhandle Regional Planning Commission, Red River Authority of Texas, Canadian River Municipal Water Authority, Amarillo	No	\$250,000	Amarillo, \$63,000	30	4	295	1	o	0	2.1	0.0	2006	2010
011000189	Wichita County Drainage Master Plan	Perform H&H modeling, develop conceptual alternatives and OPCC, and rank projects; selected based on stakeholder feedback.	01000001, 01000002, 01000005, 01000006	Wichita	11130102, 11130206, 11130207, 11130209	-	Blue-China, Wichita, Southern Beaver, Southern Beaver	Watershed Planning	617.3	Riverine and Playa	Wichita	Clay, Wichita, Wilbarger, Baylor, Archer, Nortex Regional Planning Commission, Red River Authority of Texas, Archer County MUD 1, Wichita County Water Improvement District 2, Burkburnett, Electra, Pleasant Valley, Iowa Park, Wichita Falls, Cashion Community, Lakeside City	No	\$500,000	None	3,986	2,926	10,515	72	170	267	193.1	49,700.4	1989	2010
011000191	Chillicothe City Drainage Master Plan	Perform H&H modeling, develop conceptual alternatives and OPCC, and rank projects; selected based on additional outreach	01000001, 01000002, 01000005, 01000006	Hardeman	11130101	111301010404	Groesbeck-Sandy	Watershed Planning	1.0	Riverine	Chillicothe	Chillicothe	No	\$250,000	None	0	0	0	0	0	0	0.1	0.2	1975	1975
011000192	Henrietta City Drainage Master Plan	Perform H&H modeling, develop conceptual alternatives and OPCC, and rank projects; selected based on additional outreach	01000001, 01000002, 01000005, 01000006	Clay	11130209	111302090507, 111302090509, 111302090506	Little Wichita	Watershed Planning	4.6	Riverine	Henrietta	Henrietta	No	\$250,000	None	14	0	176	0	6	6	2.7	21.6	1991	1991
011000193	Hazelwood SD/Stephens SD/Sterling St Culvert	Perform post-project modeling to determine if project meets no negative impact requirements and complete up to 30% design	01000001, 01000002	Hutchinson	11090106	110901060107, 110901060204	Middle Canadian-Spring	Project Planning	0.3	Riverine and Urban/Local	Borger	Borger	No	\$250,000	Borger General Revenue, \$25,000	75	0	137	0	0	0	1.0	0.0	2023	1978
011000194	Haggard SD/Finger SD/11th St Culvert		01000001, 01000002	Hutchinson	11090106	110901060109, 110901060107, 110901060204	Middle Canadian-Spring	Project Planning	0.2	Riverine and Urban/Local	Borger	Borger	No	\$250,000	Borger General Revenue, \$25,000	29	0	47	1	0	0	0.5	0.0	2023	1978
011000195	Turner SD	Perform post-project modeling to determine if project meets no negative impact requirements and complete up to 30% design	01000001, 01000002	Hutchinson	11090106	110901060109	Middle Canadian-Spring	Project Planning	0.1	Riverine and Urban/Local	Borger	Borger	No	\$250,000	Borger General Revenue, \$25,000	16	0	19	0	0	0	0.4	0.0	2023	1978
011000196	Garrett SD/Peiffer SD/Teague SD	Perform post-project modeling to determine if project meets no negative impact requirements and complete up to 30% design	01000001, 01000002	Hutchinson	11090106	110901060204	Middle Canadian-Spring	Project Planning	0.1	Riverine and Urban/Local	Borger	Borger	No	\$250,000	Borger General Revenue, \$25,000	23	0	46	0	0	0	0.3	0.0	2023	1978

FME ID	FME Name	Description	Associated Goals	Counties	HUC8s	HUC12s	Watershed Name	Study Type	FME Area (sqmi)	Flood Risk Type (Riverine, Coastal, Urban, Playa Other)	Sponsor	Entities with Oversight	Emergency Need (Y/N)	Estimated Study Cost (\$)	Potential Funding Sources and Amount	Estimated number of structures at flood risk	Residential structures at flood risk	Estimated Population at flood risk		Number of low water crossings at flood risk (#)		Estimated length of roads at flood risk (Miles)	Estimated active farm & ranch land at flood risk (acres)	Existing or Anticipated Models (year)	Existing or Anticipated Maps (year)
011000197	Monroe Basin	Perform post-project modeling to determine if project meets no negative impact requirements and complete up to 30% design	01000001, 01000002	Hutchinson	11090106	110901060107, 110901060204	Middle Canadian-Spring	Project Planning	0.3	Riverine and Urban/Local	Borger	Borger	No	\$250,000	Borger General Revenue, \$25,000	32	0	46	0	0	0	0.3	0.0	2023	1978
011000198	1st St - Main to Hedgecoke	Perform post-project modeling to determine if project meets no negative impact requirements and complete up to 30% design	01000001, 01000002	Hutchinson	11090106	110901060107, 110901060204	Middle Canadian-Spring	Project Planning	0.1	Riverine and Urban/Local	Borger	Borger	No	\$250,000	Borger General Revenue, \$25,000	2	0	20	0	0	0	0.1	0.0	2023	1978
011000199	2nd St - Hedgecoke to Bryan	Perform post-project modeling to determine if project meets no negative impact requirements and complete up to 30% design	01000001, 01000002	Hutchinson	11090106	110901060107, 110901060204	Middle Canadian-Spring	Project Planning	0.2	Riverine and Urban/Local	Borger	Borger	No	\$250,000	Borger General Revenue, \$25,000	30	0	139	0	0	0	0.3	0.0	2023	1978
011000200	Tule Dams	Perform a watershed-wide evaluation of 1 dam to assess flood protection performance for the 100-year and 500-year events, develop breach analyses mapping and assess hazard classification, develop risk indices, and evaluate dam safety performance.	01000007	Hale, Briscoe, Swisher, Castro, Parmer, Randall, Deaf Smith	11130103, 12050005, 11120101, 11120104, 11120103	-	Tule	Watershed Planning	1274.6	Riverine and Playa	Tulia	Tulia	No	\$58,000	None	105	22	86	0	16	16	249.9	65,273.5	2011	2011
011000201	Palo Duro Dams (South)	Perform a watershed-wide evaluation of 1 dam to assess flood protection performance for the 100-year and 500-year events, develop breach analyses mapping and assess hazard classification, develop risk indices, and evaluate dam safety performance.	01000007	Potter, Oldham, Randall, Deaf Smith	11090105, 11090101, 11120102, 11120101, 11120103	-	Palo Duro	Watershed Planning	958.9	Riverine and Playa	Amarillo	Amarillo	No	\$58,000	None	309	270	1,015	1	12	12	49.7	31,798.1	2010	2010
011000203	Lower Prairie Dog Town Fork Red Dams	Perform a watershed-wide evaluation of 6 dams to assess flood protection performance for the 100-year and 500-year events, develop breach analyses mapping and assess hazard classification, develop risk indices, and evaluate dam safety performance.	0100007	Hardeman, Childress, Hall, Briscoe, Collingsworth, Donley	11130103, 11120201, 11120105, 11120202, 11120103, 11130101	-	Lower Prairie Dog Town Fork Red	Watershed Planning	1426.6	Riverine and Playa	Childress, Darrouzet	Childress, Darrouzet	No	\$277,000	None	101	18	65	5	14	14	100.1	139,453.3	1989	1989
011000204	Upper Wolf Dams	Perform a watershed-wide evaluation of 1 dam to assess flood protection performance for the 100-year and 500-year events, develop breach analyses mapping and assess hazard classification, develop risk indices, and evaluate dam safety performance.	0100007	Hutchinson, Lipscomb, Ochiltree, Hansford	11100104, 11100202, 11100203, 11100201, 11090106	-	Upper Wolf	Watershed Planning	835.3	Riverine and Playa	Ochiltree	Ochiltree	No	\$58,000	None	45	5	26	1	3	3	17.7	50,017.9	1978	1978
011000205	Southern Beaver Dams	Perform a watershed-wide evaluation of 1 dam to assess flood protection performance for the 100-year and 500-year events, develop breach analyses mapping and assess hazard classification, develop risk indices, and evaluate dam safety performance.	0100007	Wichita, Foard, Wilbarger, Baylor	11130105, 11130207, 11130102, 11130204, 11130206	-	Southern Beaver	Watershed Planning	678.4	Riverine and Playa	Electra	Electra	No	\$58,000	None	17	3	15	1	26	26	25.0	66,561.3	2010	2010
011000206	Upper Prairie Dog Town Fork Red Dams	Perform a watershed-wide evaluation of 4 dams to assess flood protection performance for the 100-year and 500-year events, develop breach analyses mapping and assess hazard classification, develop risk indices, and evaluate dam safety performance.	01000007	Carson, Potter, Hall, Briscoe, Swisher, Donley, Armstrong, Randall	11090105, 11120301, 11130103, 11120201, 11120105, 11120102, 11120102, 11120101, 11120104, 11120103	-	Upper Prairie Dog Town Fork Red	Watershed Planning	2152.5	Riverine and Playa	Donley County SWCD, Hall Childress SWCD	Donley County SWCD, Hall Childress SWCD	No	\$189,000	None	1,785	1,408	4,434	21	22	22	183.9	146,815.0	2010	2010
011000207	Wichita Dams	Perform a watershed-wide evaluation of 4 dams to assess flood protection performance for the 100-year and 500-year events, develop breach analyses mapping and assess hazard classification, develop risk indices, and evaluate dam safety performance.	01000007	Clay, Wichita, Wilbarger, Knox, Baylor, Archer	12060101, 11130209, 11130201, 11130205, 11130205, 11130207, 11130102, 11130204, 11130206	-	Wichita	Watershed Planning	1019.6	Riverine and Playa	Petrolia, Iowa Park, Byers	Petrolia, Iowa Park, Byers	No	\$189,000	None	4,093	2,935	10,521	72	154	154	181.3	85,638.7	2021	2021
011000208	Middle Canadian- Spring Dams	Perform a watershed-wide evaluation of 2 dams to assess flood protection performance for the 100-year and 500-year events, develop breach analyses mapping and assess hazard classification, develop risk indices, and evaluate dam safety performance.	01000007	Carson, Hemphill, Roberts, Hutchinson, Gray, Lipscomb, Ochiltree, Hansford	11130301, 11090105, 11120301, 11100104, 11100202, 11100203, 11090106, 11090201	-	Middle Canadian-Spring	Watershed Planning	2759.4	Riverine and Playa	Donley County SWCD	Donley County SWCD	No	\$102,000	None	646	143	1,610	5	26	26	81.4	249,318.3	2010	2010
011000209	Upper North Fork Red Dams	Perform a watershed-wide evaluation of 6 dams to assess flood protection performance for the 100-year and 500-year events, develop breach analyses mapping and assess hazard classification, develop risk indices, and evaluate dam safety performance.	01000007	Carson, Potter, Donley, Armstrong, Randall, Wheeler, Gray	11090105, 11120301, 11120201, 11120302, 11120304, 11120103, 11090106	-	Upper North Fork Red	Watershed Planning	1179.5	Riverine and Playa	Gray County SWCD	Gray County SWCD	No	\$277,000	None	195	66	1,951	10	12	12	62.5	69,934.8	2010	2010
011000210	Rita Blanca Dams	Perform a watershed-wide evaluation of 1 dam to assess flood protection performance for the 100-year and 500-year events, develop breach analyses mapping and assess hazard classification, develop risk indices, and evaluate dam safety performance.	01000007	Hartley, Dallam	11090103, 11100104, 11090104, 11090102, 11100103	-	Rita Blanca	Watershed Planning	664.9	Riverine and Playa	Dalhart	Dalhart	No	\$58,000	None	939	709	1,496	5	57	57	80.2	46,153.0	1991	1991

FME ID	FME Name	Description	Associated Goals	Counties	HUC8s	HUC12s	Watershed Name	Study Type	FME Area (sqmi)	Flood Risk Type (Riverine, Coastal, Urban, Playa Other)	Sponsor	Entities with Oversight	Emergency Need (Y/N)	Estimated Study Cost (\$)	Potential Funding Sources and Amount	Estimated number of structures at flood risk	Residential structures at flood risk	Estimated Population at flood risk	facilities at	Number of low water crossings at flood risk (#)	Estimated number of road closures (#)	Estimated length of roads at flood risk (Miles)	Estimated active farm & ranch land at flood risk (acres)	Existing or Anticipated Models (year)	Existing or Anticipated Maps (year)
011000211	Little Wichita Dams hazard cla	a watershed-wide evaluation of 3 assess flood protection performance e 100-year and 500-year events, breach analyses mapping and assess assification, develop risk indices, and luate dam safety performance.	01000007	Young, Montague, Clay, Wichita, Baylor, Archer	12060101, 11130209, 11130201, 12030101, 12060201, 11130206	-	Little Wichita	Watershed Planning	1479.4	Riverine	Archer City, Windthorst WSC	Archer City, Windthorst WSC	No	\$145,000	None	155	7	250	0	101	101	77.6	146,349.3	2021	2021
011000212	Upper Salt Fork Red for the Dams develop b hazard cla	a watershed-wide evaluation of 1 ssess flood protection performance e 100-year and 500-year events, breach analyses mapping and assess assification, develop risk indices, and luate dam safety performance.	01000007	Carson, Donley, Armstrong, Gray	11120301, 11120201, 11120105, 11120202, 11120304, 11120103	-	Upper Salt Fork Red	Watershed Planning	740.6	Riverine and Playa	Greenbelt Municipal & Industrial Water Authority	Greenbelt Municipal & Industrial Water Authority	No	\$58,000	None	212	18	412	2	12	12	39.7	55,753.7	2010	2010
011000213	Palo Duro Dams for the (North) develop b hazard cla	a watershed-wide evaluation of 1 ssess flood protection performance e 100-year and 500-year events, breach analyses mapping and assess assification, develop risk indices, and luate dam safety performance.	01000007	Hutchinson, Moore, Hartley, Sherman, Dallam, Ochiltree, Hansford	11090105, 11090103, 11100102, 11100104, 11100202, 11000102, 11100103, 11100201, 11090106	-	Palo Duro	Watershed Planning	1797.7	Riverine and Playa	Palo Duro River Authority	Palo Duro River Authority	No	\$58,000	None	112	35	241	13	31	31	68.9	77,533.6	1987	1987
011000214	Farmers-Mud Dams hazard cla	a watershed-wide evaluation of 7 assess flood protection performance e 100-year and 500-year events, breach analyses mapping and assess assification, develop risk indices, and luate dam safety performance.	0100007	Cooke, Montague, Clay	11130209, 11130201, 12030101, 11130102, 12030104, 11130210, 11130206, 12030103	-	Farmers-Mud	Watershed Planning	833.4	Riverine	Gainesville, Nocona, Denison, Upper Elm-Red SWCD	Gainesville, Nocona, Denison, Upper Elm-Red SWCD	No	\$321,000	Upper Elm- Red SWCD, \$32,100	310	175	456	0	71	71	52.1	85,687.7	2011	2011
011000215	Wichita County Streams Evaluation identify I	form hydrologic, hydraulic, and rphic assessments of County- and ge district-maintained channels to long-term, reach-level solutions for capacity and channel stability issues	01000001, 01000002	Wichita	11130209, 11130207, 11130102, 11130206	-	Blue-China, Southern Beaver, Wichita, Little Wichita	Watershed Planning	617.3	Riverine and Playa	Wichita	Wichita	No	\$500,000	None	3,986	2,926	10,515	72	169	169	193.1	51,683.3	1989	2010

Appendix D-3 | D-3.2

Table 13 – Potentially Feasible Flood Mitigation ProjectsIdentified by RFPG

																			Flood Risk					
FMP ID	FMP Name	Description	Associated Goals (ID)	Counties	HUC12s	Watershed Name	Project Type	Project Area (sqmi)	Flood Risk Type (Riverine, Coastal, Urban, Playa, Other)	Sponsor	Entities with Oversight	Emergency Need (Y/N)	Estimated Project Co: (\$)	st Potential Funding Sources and Amount	Area in 100yr (1% annual chance) Floodplain	Area in 500yr (0.2% annual chance) Floodplain	of structures at	Residential structures at 100-year flood risk	Estimated Population at 100- year flood risk	Critical facilities at 100- year flood risk (#)	low water crossings at	Estimated number of road closures (#)	length of fa roads at 100- la year flood risk	Estimated Irm & ranch and at 100- year flood risk (acres)
013000001	T-Anchor Lake Watershed Drainage Improvements	Four phase playa excavation project, pump station relocation and construction of storm sewer improvements along Ross-Osage Street and Southeast 10th Street to provide 100-year flood protection	01000003, 01000004	Potter	111201030106	Upper Prairie Dog Town Fork Red	Infrastructure	4.15	Localized and Playa	Amarillo	Potter	No	\$31,300,000	Amarillo Drainage Utility Fee, \$9,390,000	0.25	0.09	407	407	1743	0	2	10	2.9	0.0
013000002	Rhea Road Drainage Project	The proposed improvements include the installation of a storm drain system along north on Rhea Road that would eliminate structure flooding in the 100-year storm event.	01000003, 01000004	Wichita	111302060304	Wichita	Storm Drain	0.33	Localized	Wichita Falls	Wichita	No	\$2,995,000	Wichita Falls Stormwater Utility Fees, \$2,995,000	0.02	0.02	27	26	9	1	0	0	0.3	0.0
013000003	Brenda Hursh Enhancement Project (City of Wichita Falls)	Install a bypass system that will intercept flow from Brenda Hursh Creek and Brenda Hursh Channel at their respective Weeks Street Road crossings and convey the runoff to the west through a proposed pipe system	01000003, 01000004, 01000013	Wichita	111302060304	Wichita	Infrastructure	1.68	Riverine	Wichita Falls	Wichita, Nortex Regional Planning Commission, Red River Authority of Texas, Wichita Falls	No	\$4,151,000	Wichita Falls Stormwater Utility Fee, \$4,151,000	0.28	0.13	114	114	417	0	4	4	3.5	0.0
01500004	Diversion Channel through Golf Course	Construct a vegetated diversion channel with a narrow meandering pilot channel in the bottom in the area of the existing channel.	0100003, 0100004	Randall	111201020304	Palo Duro	Infrastructure	1.20	Riverine and Playa	Canyon	Randall	No	-	-,-	0.46	0.13	156	152	745	0	6	6	6.8	25.6
	Flood Walls Through the Golf Course Area for Isolated Groups of Structures	These were determined to be one of the more viable flood risk reduction measures for houses around the golf course. Locations have been proposed around the golf course based on 100 - and 500 - year storms.		Randall	111201020304	Palo Duro	Infrastructure	0.92	Riverine and Playa	Canyon	Randall	No	-	-,-	0.44	0.11	154	150	741	0	6	6	6.5	25.0
013000006 D	Dredging of Palo Duro Creek and Tierra Blanca Creek	Remove sediment deposits left behind form previous flooding events to increase channel capacity.	01000003, 01000004	Randall	111201010608, 111201010609, 111201020303, 111201020304, 111201030101, 111201030102	Tierra Blanca, Palo Duro, Upper Prairie Dog Town Fork Red	Infrastructure	8.39	Riverine and Playa	Canyon	Randali	No	-		4.81	0.80	224	188	863	0	9	9	17.1	1518.1
013000007	Modify Golf Course Pond Dam, Spillway, and Channel	Remove obstruction and replace with a bridge, and add a concrete spillway in the pond dam on the northeast corner of the golf course	01000003, 01000004	Randall	111201010609, 111201020304	Tierra Blanca, Palo Duro	Infrastructure	0.83	Riverine and Playa	Canyon	Randall	No	-	-, -	0.44	0.12	156	152	745	0	6	6	5.3	24.1
013000008	Upstream Detention Pond	Two potential detention facilities were identified upstream of the Canyon City Golf course. One is immediately upstream of FM 2590 and the other is upstream of the Canyon City Country Club where a tributary to Palo Duro Creek comes in from the north.	01000003, 01000004	Randall	111201020304	Palo Duro	Infrastructure	4.84	Riverine and Playa	Canyon	Randall	No	-	-,-	1.83	0.40	191	180	803	0	6	6	8.5	619.2
013000009	Bivins Lake Modifications for Flood Control	Modify Bivins Lake to provide flood storage above the City of Canyon and operate essentially as a dry structure.	01000003, 01000004	Randall	111201020302	Palo Duro	Infrastructure	0.97	Riverine and Playa	Canyon	Randall	No	-	-, -	0.38	0.08	0	0	0	0	0	0	0.0	33.0
013000010	Bivins Dam Rehabilitation with Diversion Channel	Combine strategies to modify Bivins Lake and construct the enlarged channel through the Canyon City Golf Course area	01000003, 01000004	Randall	111201010609, 111201020301, 111201020302, 111201020304	Tierra Blanca, Palo Duro	Infrastructure	5.79	Riverine and Playa	Canyon	Randall	No	-	-,-	2.12	0.49	188	175	792	0	6	6	8.0	681.5
013000011	Adrian Avenue Drainage Project (City of Wichita Falls)	The proposed project would be to build an additional concrete flume north of 1802 Adrian Drive into Seabury Lake	01000003, 01000004	Wichita	111302060407	Wichita	Infrastructure	0.01	Riverine	Wichita Falls	Wichita	No	-	-,-	0.00	0.00	0	0	0	0	0	0	0.0	0.0
013000012	City of Canyon Flood Mitigation Project	The proposed improvements include upstream and midstream detention ponds, channel enlargements and low water crossings improvements to reduce flooding in the residential area near Palo Duro Creek Golf Course.	01000003, 01000004	Randall	111201020304	Palo Duro	Other	0.61	Riverine	Canyon	Canyon	No	\$37,238,000	-, - Wichita Falls	0.34	0.38	106	106	318	0	3	0	1.1	0.0
013000013	Wichita Gardens Drainage Improvements	The proposed improvements include for the installation of concrete curb and gutter throughout entire development in order to install a storm drain system with curb inlets and a trunk line that runs to an outfall at the Wichita River.	01000003, 01000004	Wichita	111302060407	Wichita	Storm Drain	0.22	Localized	Wichita Falls	Wichita Falls	No	\$10,008,000	Stormwater Utility Fees, \$10,008,000	0.00	0.05	100	100	13	0	0	0	2.4	0.0
013000014	Briargate Drainage Reconstruction Project (City of Wichita Falls)	Evaluate project to quantify benefits, evaluate impacts and begin design. The proposed project would construct a five-acre detention pond. Project identified from 2011 Wichita Falls DMP.	01000003, 01000004	Wichita	111302060303	Wichita	Infrastructure	0.63	Riverine	Wichita Falls	Wichita	No	\$1,595,000	-,-	0.05	0.02	33	31	50	0	0	0	0.3	0.0
013000015 Ed	cho/Neta Lane Drainage Project	Install a storm drain system with curb and gutter along Jacksboro Highway beginning south of Echo Lane and reaching north to Norman Street.	01000003, 01000004	Wichita	111302060304	Wichita	Storm Drain	0.27	Localized	Wichita Falls	Wichita	No	\$2,853,000	Wichita Falls Stormwater Utility Fees, \$2,853,000	0.01	0.01	18	10	0	0	0	0	0.1	0.0
013000016	Hirschi - Huskie Drainage Project (City of Wichita Falls)	Extend the existing storm drain system on Huskie Drive to reach to the north and south on Hirschi Lane. Additionally, acquire properties along the north side of Iowa Park Road between Hirschi Lane and Ridgeway Drive.	01000003, 01000004	Wichita	111302060407	Wichita	Storm Drain	0.04	Localized	Wichita Falls	Wichita	No	\$632,000	Wichita Falls Stormwater Utility Fees, \$632,000	0.01	0.01	35	35	186	0	0	0	0.3	0.0
013000017	Landon, Duty and Sunset St Drainage Project	The proposed solution is be a combination of curb and gutter street improvements for Duty Lane, Landon Road, and Sunset Lane south of Duty Lane.	01000003, 01000004	Wichita	111302060407	Wichita	Storm Drain	0.05	Localized	Wichita Falls	Wichita	No	\$2,120,000	Wichita Falls Stormwater Utility Fees, \$2,120,000	0.03	0.03	43	43	157	0	0	0	0.3	0.0
013000018 5	Spanish Trace Drainage Project	The proposed improvements include re-grading of an abandoned irrigation canal to convey flow north towards Johnson Road, connecting to the existing torm sewer system.	01000003, 01000004	Wichita	111302060303	Wichita	Storm Drain	0.05	Localized	Wichita Falls	Wichita	No	\$1,043,000	Wichita Falls Stormwater Utility Fees, \$1,043,000	0.00	0.00	8	8	24	0	0	0	0.0	0.0
013000019	China Creek	Installing staff gauges, flashers, and flood hazard signs to warn drivers of flooding, as well as guardrails and roadway lighting for drivers to be able to see better.	01000005, 01000006	Wichita	111302070304, 111302070307, 111302070402, 111301020203, 111301020202	Blue-China	Preparedness	26.72	Riverine	Wichita	Wichita	No	\$455,000	-,-	0.49	-	18	7	1	0	2	2	0.9	227.3
013000020	Wild Horse Creek	Replaces existing culvert with a bridge and grading to increase road level of service.	01000003, 01000004, 01000005, 01000006	Wichita	111301020304, 111301020302	Blue-China	Infrastructure	1.25	Riverine	Burkburnett	Burkburnett	No	\$3,411,000		0.13	-	4	2	6	0	1	1	0.3	15.1
013000021	Buffalo Creek	Minor channel grading to reduce structure flooding in neighborhood.	01000003, 01000004	Wichita	111302060406, 111302060404	Wichita	Infrastructure	1.42	Riverine	Iowa Park	Iowa Park	No	\$686,000	-, -	0.12	-	39	38	118	0	0	0	0.3	1.1
013000022	Gilbert Creek	Raises road and replaces existing culverts with larger culverts and a bridge with grading to increase road level of service.	01000005, 01000006	Wichita	111301020305, 111302060501, 111302060402, 111302060407	Blue-China	Infrastructure	41.91	Riverine	Burkburnett, Wichita	a Burkburnett, Wichita	No	\$11,783,000	-, -	0.88	0.06	2	0	0	0	3	3	1.3	171.8
013000023	Site 01-Rockwell & Soncy	Upsize the culvert crossing, raise the road, modify channel	01000005, 01000006	Randall	111201020303	Palo Duro	LWC Upgrade	40.22	Riverine	Randall	Randall	No	\$713,000	Randall County General Funds, \$71,300	0.00	-	0	0	0	0	0	5	0.1	0.0
013000024	Site 02-Happy West & Bell	Upsize the culvert crossing, raise the road, modify channel	01000005, 01000006	Randall	111201030201	Upper Prairie Dog Town Fork Red	LWC Upgrade	25.27	Riverine	Randall	Randall	No	\$1,225,000	Randall County General Funds, \$122,500	0.00	-	0	0	0	0	0	5	0.1	0.0
013000025	Site 03-Hix & FM 217	Upsize the culvert crossing, raise the road, modify channel	01000005, 01000006	Randall	111201010609	Tierra Blanca	LWC Upgrade	3.42	Riverine	Randall	Randall	No	\$1,216,000	Randall County General Funds, \$121,600	0.00	-	0	0	0	0	0	5	0.1	0.0
013000026	Site 04-Country Club	Upsize the culvert crossing, raise the road, modify channel	01000005, 01000006	Randall	111201030101	Upper Prairie Dog Town Fork Red	LWC Upgrade	53.17	Riverine	Randall	Randall	No	\$1,243,000	Randall County General Funds, \$124,300	0.00	-	0	0	0	0	0	5	0.1	0.0
013000027	Site 08-Running Water & FM 1714	Replace the bridge crossing with culverts, raise the road	01000005, 01000006	Randall	111201010609	Tierra Blanca	LWC Upgrade	3.61	Riverine	Randall	Randall	No	\$471,000	Randall County General Funds, \$47,100	0.00	-	0	0	0	0	1	5	0.1	0.0
013000028	Site 09-Hill & 46th	Raise the road	01000005, 01000006	Randall	111201020303	Palo Duro	LWC Upgrade	8.60	Playa	Randall	Randall	No	\$2,373,000	Randall County General Funds, \$237,300	0.00	-	0	0	0	0	0	5	0.3	0.0
013000029	Site 11-Gordon-Cummings	Increase the bridge opening & raising the low chord, raise the road	01000005, 01000006	Randall	111201010608	Tierra Blanca	LWC Upgrade	740.80	Riverine	Randall	Randall	No	\$1,181,000	Randall County General Funds, \$118,100	0.00	-	0	0	0	0	1	5	0.0	0.0
013000030	Site 12-Tradewinds & Farmers	Raise the road	01000005, 01000006	Randall	111201030102	Upper Prairie Dog Town Fork Red	LWC Upgrade	8.20	Playa	Randall	Randall	No	\$3,885,000	Randall County General Funds, \$388,500	0.02	-	0	0	0	0	0	5	0.7	0.0

			1				Reduction in Flood Risk	(1	-									
FMP ID	FMP Name	Number of structures with reduced 100yr (1% annual chance) Flood risk			d Residential structures removed from 100yr (1% annual chance) Flood risk	Estimated Population removed from 100yr (1% annual chance) Flood risk		Number of low water crossings removed from 100yr (1% annual chance) Flood risk (#)	Estimated reduction in road closure occurrences	Estimated length of roads removed from 100yr flood risk (Miles	land removed from 100yr	Estimated reduction in fatalities (if available)	Estimated reduction in injuries (if available)	Pre-Project Level- of-Service	Post-Project Level- of-Service	Cost/ Structure removed	Percent Nature- based Solution (by cost)	Negative Impact (Y/N)	t Negative Impact Mitigation (Y/N)	Social Vulnerability Index (SVI)	Water Supply Benefit (Y/N)	Traffic Count for Low Water Crossings	Benefit-Cost Ratio
013000001	T-Anchor Lake Watershed Drainage Improvements	10	397	0	397	1191	0	0	10	0	0	1	Not Available	10% annual	1% annual	\$78,816	0	No	No	0.90	No	-	1.7
013000002	Rhea Road Drainage Project	0	27	0	26	81	1	0	0	0	0	Not Available	Not Available	<50% annual	1% annual	\$110,929	0	No	No	0.60	No	0	1.1
013000003	Brenda Hursh Enhancement Project (City of Wichita Falls)	7	64	-	64	192	0	0	0	1	0	Not Available	Not Available	50% annual	2% annual	\$64,865	8.5	No	Yes	0.17	No	-	1.1
013000004	Diversion Channel through Golf Course	-	-	-	-	-	-	-	-	-	-	Not Available	Not Available	-	-	-	-	-	No	0.29	No	-	-
013000005	Flood Walls Through the Golf Course Area for Isolated Groups of Structures	-	-	-	-	-	-	-	-	-	-	Not Available	Not Available	-	-	-	-	-	No	0.29	No	-	-
013000006	Dredging of Palo Duro Creek and Tierra Blanca Creek	-	-		-	-	-	-	-	-	-	Not Available	Not Available	-	-	-	-	-	No	0.26	No	-	-
013000007	Modify Golf Course Pond Dam, Spillway, and Channel	-	-	-	-	-	-	-	-	-	-	Not Available	Not Available	-	-	-	-	-	No	0.29	No	-	-
013000008	Upstream Detention Pond	-	-	-	-	-	-	-	-	-	-	Not Available	Not Available	-	-	-	-	-	No	0.24	No	-	-
013000009	Bivins Lake Modifications for Flood Control	-	-	-	-	-	-	-	-	-	-	Not Available	Not Available	-	-	-	-	-	No	0.24	No	-	-
013000010	Bivins Dam Rehabilitation with Diversion Channel	-	-	-	-	-	-	-	-	-	-	Not Available	Not Available	-	-	-	-	-	No	0.24	No	-	-
013000011	Adrian Avenue Drainage Project (City of Wichita Falls)	-	-	-	-	-	-	-	-	-	-	Not Available	Not Available	-	-	-	-	-	No	0.58	No	-	-
013000012	City of Canyon Flood Mitigation Project	79	27	6	27	81	0	3	3	0	0	Not Available	Not Available	<50% annual	50% annual	\$1,379,176	0	No	No	0.53	No	1232	0.50999999
013000013	Wichita Gardens Drainage Improvements	s 0	100	0	100	252	0	0	0	2	0	Not Available	Not Available	<50% annual	0.2% annual	\$100,082	0	No	No	0.63	No	0	3.099999905
013000014	Briargate Drainage Reconstruction Project (City of Wichita Falls)	-	-	-	-	-	-	-	-	-	-	Not Available	Not Available	-	-	-	-	-	No	0.36	No	-	-
013000015	Echo/Neta Lane Drainage Project	4	14	0	14	42	0	0	0	0	0	Not Available	Not Available	<50% annual	50% annual	\$203,779	0	No	No	0.24	No	0	3.7
013000016	Hirschi - Huskie	0	35	0	35	105	0	0	0	0	0	Not Available	Not Available	<50% annual	1% annual	\$18,071	0		No	0.76	No	0	0.8
013000017	Landon, Duty and Sunset St Drainage Project	2	41	0	41	123	0	0	0	0	0	Not Available	Not Available	<50% annual	10% annual	\$51,707	0	No	No	0.76	No	0	10.6
013000018	Spanish Trace Drainage Project	0	8	0	8	24	0	0	0	0	0	Not Available	Not Available	<50% annual	1% annual	\$130,322	0	No	No	0.51	No	0	1.2
013000019	China Creek	0	0	-	0	0	0	0	0	0	0	Not Available	Not Available	<50% annual	<50% annual	-	0	No	No	0.21	No	-	0
013000020	Wild Horse Creek	1	2	-	1	1	0	1	1	0	0	Not Available	Not Available	<50% annual	1% annual	\$1,705,452	0	No	No	0.50	No	1337	2.9
013000021	Buffalo Creek	24	3	-	3	36	0	0	0	0	0	Not Available	Not Available	50% annual	50% annual	\$228,819	0	No	No	0.33	No	-	0.3
013000022	Gilbert Creek	0	0	-	0	0	0	0	0	0	0	Not Available	Not Available	<10% annual	10% annual	-	0	No	No	0.48	No	6014	2.3
013000023	Site 01-Rockwell & Soncy	0	0	-	0	0	0	0	2	0	0	Not Available	Not Available	<50% annual	20% annual	-	0	No	No	0.07	No	-	0.1
013000024	Site 02-Happy West & Bell	0	0	-	0	0	0	0	2	0	0	Not Available	Not Available	<50% annual	20% annual	-	0	No	No	0.07	No	-	0
013000025	Site 03-Hix & FM 217	0	0	-	0	0	0	0	1	0	0	Not Available	Not Available	<50% annual	1% annual	-	0	No	No	0.07	No	-	0
013000026	Site 04-Country Club	0	0	-	0	0	0	0	1	0	0	Not Available	Not Available	<50% annual	1% annual	-	0	No	No	0.55	No	-	0
013000027	Site 08-Running Water & FM 1714	0	0	-	0	0	0	0	2	0	0	Not Available	Not Available	<50% annual	20% annual	-	0	No	No	0.07	No	-	0.5
013000028	Site 09-Hill & 46th	0	0	-	0	0	0	0	2	0	0	Not Available	Not Available	50% annual	20% annual	-	0	No	No	0.07	No	-	0
013000029	Site 11-Gordon-Cummings	0	0	-	0	0	0	0	2	0	0	Not Available	Not Available	<50% annual	20% annual	-	0	No	No	0.07	No	-	1.3
013000030	Site 12-Tradewinds & Farmers	0	0	-	0	0	0	0	1	1	0	Not Available	Not Available	<50% annual	1% annual	-	0	No	No	0.41	No	-	1.3

Appendix D-3 | D-3.3

Table 14 – Potentially Feasible Flood ManagementStrategies Identified by RFPG

														1					Flood	Risk				
FMS ID	FMS Name	Description	Associated Goals (ID)	Counties	HUC10s	Watersheds	Strategy Type	Strategy Area	Flood Risk Type (Riverine,	Sponsor	Entities with Oversight	Emergency Need	Estimated Total	Potential Funding		Area in 500yr (0.2%		Residential structures			Number of low wate			Estimated active farm
								(sqmi)	Coastal, Urban, Playa Other)		_	(Y/N)	Strategy Cost (\$)	Sources and Amount	annual chance) Floodplain	annual chance) Floodplain	structures at 100yr flood risk	at flood risk	at flood risk	flood risk (#)	crossings at flood risl (#)	road closures (#)	roads at flood risk (Miles)	& ranch land at flood risk (acres)
012000001	City of Canyon Create Floodplain Ordinances	Establish drainage criteria	01000003, 01000004	Randall	1112010106, 1112010203, 1112010301	Tierra Blanca, & Palo Duro, Upper Prairie Dog Town Fork Red	Regulatory and Guidance	7.1	Riverine and Playa	Randall, Canyon	Randall, Panhandle Regional Planning Commission, Red River Authority of Texas, Canyon	No	\$100,000	None	1.10	0.23	206	193	636	0	7	7	15	150.26
012000002	Quitaque NFIP Involvement	Application to join NFIP or adopt equivalent standards	01000009, 01000010	Briscoe	1113010302, 1113010303	North Pease	Regulatory and Guidance	0.7	Riverine and Playa	Quitaque	Briscoe, Panhandle Regional Planning Commission, Red River Authority of Texas, Quitaque	No	\$100,000	None	0.03	0.02	2	0	0	0	0	0	0	0.29
012000003	Dean NFIP Involvement	Application to join NFIP or adopt equivalent standards	01000009, 01000010	Clay	1113020605, 1113020905	Wichita, Little Wichita	Regulatory and Guidance	1.5	Riverine	Dean	Clay, Nortex Regional Planning Commission, Red River Authority of Texas, Dean	No	\$100,000	None	0.09	0.02	3	0	2	0	1	2	0	6.43
012000004	Jolly NFIP Involvement	Application to join NFIP or adopt equivalent standards	01000009, 01000010	Clay	1113020905	Little Wichita	Regulatory and Guidance	1.4	Riverine	yllot	Clay, Nortex Regional Planning Commission, Red River Authority of Texas, Dean, Jolly	No	\$100,000	None	0.06	0.01	3	0	10	0	2	3	1	10.22
012000005	Mobeetie NFIP Involvement	Application to join NFIP or adopt equivalent standards	01000009, 01000010	Wheeler	1112030202	Middle North Fork Red	Regulatory and Guidance	0.9	Riverine	Mobeetie	Wheeler, Panhandle Regional Planning Commission, Red River Authority of Texas, Wheeler County Water Supply District, Mobeetie	No	\$100,000	None	0.12	0.02	1	0	0	0	0	0	0	1.91
012000006	Hedley NFIP Involvement	Application to join NFIP or adopt equivalent standards	01000009, 01000010	Donley	1112010504, 1112020201	Lower Prairie Dog Town Fork Red, Lower Salt Fork Red	Regulatory and Guidance	0.7	Riverine	Hedley	Donley, Panhandle Regional Planning Commission, Red River Authority of Texas, Greenbelt Municipal & Industrial Water Authority, Hedley	No	\$100,000	None	0.03	0.01	2	0	137	0	0	0	0	2.44
012000007	Nazareth NFIP Involvement	Application to join NFIP or adopt equivalent standards	01000009, 01000010	Castro	1112010402	Tule	Regulatory and Guidance	0.3	Playa	Nazareth	Castro, Panhandle Regional Planning Commission, Red River Authority of Texas, Nazareth	No	\$100,000	None	0.00	0.00	0	0	0	0	0	0	0	0.00
012000008	Texhoma NFIP Involvement	Application to join NFIP or adopt equivalent standards	01000009, 01000010	Sherman	1110010108, 1110010304	Upper Beaver, Coldwater	Regulatory and Guidance	1.9	Riverine	Texhoma	Sherman, Panhandle Regional Planning Commission, Texhoma	No	\$100,000	None	0.09	0.07	0	0	0	0	0	0	0	1.78
012000009	Lakeview NFIP Involvement	Application to join NFIP or adopt equivalent standards	01000009, 01000010	Hall	1112010502	Lower Prairie Dog Town Fork Red	Regulatory and Guidance	0.2	Riverine	Lakeview	Hall, Panhandle Regional Planning Commission, Red River Authority of Texas, Greenbelt Municipal & Industrial Water Authority, Lakeview	No	\$100,000	None	0.04	0.02	10	3	4	0	0	0	1	2.48
012000010	Estelline NFIP Involvement	Application to join NFIP or adopt equivalent standards	01000009, 01000010	Hall	1112010503	Lower Prairie Dog Town Fork Red	Regulatory and Guidance	0.8	Riverine	Estelline	Hall, Panhandle Regional Planning Commission, Red River Authority of Texas, Greenbelt Municipal & Industrial Water Authority, Estelline	No	\$100,000	None	0.04	0.01	0	O	O	0	0	0	0	0.07
012000011	Stratford NFIP Involvement	Application to join NFIP or adopt equivalent standards	01000009, 01000010	Sherman	1110010302, 1110010304	Coldwater	Regulatory and Guidance	1.8	Riverine	Stratford	Sherman, Panhandle Regional Planning Commission, Stratford	No	\$100,000	None	0.00	0.01	0	0	0	0	0	0	0	0.00
012000012	Windthorst NFIP Involvement	Application to join NFIP or adopt equivalent standards	01000009, 01000010	Clay, Archer	1113020903	Little Wichita	Regulatory and Guidance	2.3	Riverine	Windthorst	Clay, Archer, Nortex Regional Planning Commission, Red River Authority of Texas,	No	\$100,000	None	0.05	0.02	0	o	0	0	o	o	0	0.59
012000013	Bellevue NFIP Involvement	Application to join NFIP or adopt equivalent standards	01000009, 01000010	Clay	1113020102, 1113020904	Farmers-Mud, Little Wichita	Regulatory and Guidance	0.9	Riverine	Bellevue	Windthorst Clay, Nortex Regional Planning Commission, Red River Authority of Texas, Bellevue	No	\$100,000	None	0.02	0.01	0	0	0	0	0	0	0	2.79
012000014	Adrian NFIP Involvement	Application to join NFIP or adopt equivalent standards	01000009, 01000010	Oldham	1109010107	Middle Canadian- Trujillo	Regulatory and Guidance	0.8	Riverine and Playa	Adrian	Oldham, Panhandle Regional Planning Commission, Red River Authority of Texas, Llano Estacado Water District, Adrian	No	\$100,000	None	0.01	0.00	0	0	0	0	0	0	0	0.89
012000015	Cashion NFIP Involvement	Application to join NFIP or adopt equivalent standards	01000009, 01000010	Wichita	1113010203, 1113020605	Blue-China, Wichita	Regulatory and Guidance	1.8	Riverine	Cashion Community	Wichita, Nortex Regional Planning Commission, Red River Authority of Texas, Burkburnett, Cashion	No	\$100,000	None	0.06	0.01	0	0	0	0	0	0	0	5.85
012000016	Dodson NFIP Involvement	Application to join NFIP or adopt equivalent standards	01000009, 01000010	Collingsworth	1113010103	Groesbeck-Sandy	Regulatory and Guidance	0.6	Riverine	Dodson	Community Collingsworth, Panhandle Regional Planning Commission, Red River Authority of Texas, Greenbelt Municipal & Industrial Water Authority, Dodson	No	\$100,000	None	0.06	0.02	10	5	8	0	0	0	2	0.23
012000017	Silverton NFIP Involvement	Application to join NFIP or adopt equivalent standards	01000009, 01000010	Briscoe	1113010301	North Pease	Regulatory and Guidance	1.0	Playa	Silverton	Briscoe, Panhandle Regional Planning Commission, Red River Authority of Texas, Silverton	No	\$100,000	None	0.00	0.00	0	o	0	0	0	0	0	0.00
012000018	Lockney NFIP Involvement	Application to join NFIP or adopt equivalent standards	01000009, 01000010	Floyd	1113010302	North Pease	Regulatory and Guidance	0.2	Playa	Lockney	Floyd, South Plains Association of Governments, Red River Authority of Texas, Brazos River Authority, Lockney	No	\$100,000	None	0.00	0.00	0	0	0	0	0	0	0	0.00
012000019	Chillicothe NFIP Involvement	Application to join NFIP or adopt equivalent standards	01000009, 01000010	Hardeman	1113010104	Groesbeck-Sandy	Regulatory and Guidance	1.0	Riverine	Chillicothe	Hardeman, Nortex Regional Planning Commission, Red River Authority of Texas, Greenbelt Municipal & Industrial Water Authority, Chillicothe	No	\$100,000	None	0.06	0.02	0	0	0	0	0	0	0	0.23

						n.d1	a in Flood Disk										
FMS ID	Number of structures with reduced 100yr (1% annual chance) Flood risk	Number of structures removed from 100yr (1% annual chance) Flood risk					n in Flood Risk Number of low water crossings removed from 100yr (1% annual chance) Flood risk (#)	Estimated reduction in road closure occurrences	Estimated length of roads removed from 100yr flood risk (Miles)	Estimated active farm & ranch land removed from 100yr flood risk (acres)	Estimated reduction in fatalities (i available)	f Estimated reduction in injuries (if available)	Cost/ Structure Removed	Consideration of Nature based Solution (Y/N)	a- Negative Impact (Y/N)	Negative Impact Mitigation (Y/N)	Water Supply Benefit (Y/N)
012000001	0	0	O	0	0	0	0	0	0	0	Not Available	Not Available	Not Applicable	No	No	No	No
012000002	0	0	0	0	0	0	0	0	0	0	Not Available	Not Available	Not Applicable	No	No	No	No
012000003	0	0	0	0	0	0	0	0	0	0	Not Available	Not Available	Not Applicable	No	No	No	No
012000004	0	0	0	0	0	0	0	0	0	0	Not Available	Not Available	Not Applicable	No	No	No	No
012000005	0	0	0	0	0	0	0	0	0	0	Not Available	Not Available	Not Applicable	No	No	No	No
012000006	0	0	0	0	0	0	0	0	0	0	Not Available	Not Available	Not Applicable	No	No	No	No
012000007	0	0	0	0	0	0	0	0	0	0	Not Available	Not Available	Not Applicable	No	No	No	No
012000008	0	0	0	0	0	0	0	0	0	0	Not Available	Not Available	Not Applicable	No	No	No	No
012000009	0	0	0	0	0	0	0	0	0	0	Not Available	Not Available	Not Applicable	No	No	No	No
012000010	0	0	0	0	0	0	0	0	0	0	Not Available	Not Available	Not Applicable	No	No	No	No
012000011	0	0	0	0	0	0	0	0	0	0	Not Available	Not Available	Not Applicable	No	No	No	No
012000012	0	0	0	0	0	0	0	0	0	0	Not Available	Not Available	Not Applicable	No	No	No	No
012000013	0	0	0	0	0	0	0	0	0	0	Not Available	Not Available	Not Applicable	No	No	No	No
012000014	0	0	0	0	0	0	0	0	0	0	Not Available	Not Available	Not Applicable	No	No	No	No
012000015	0	0	0	0	0	0	0	0	0	0	Not Available	Not Available	Not Applicable	No	No	No	No
012000016	0	0	0	0	0	0	0	0	0	0	Not Available	Not Available	Not Applicable	No	No	No	No
012000017	0	0	0	0	0	0	0	0	0	0	Not Available	Not Available	Not Applicable	No	No	No	No
012000018	0	0	0	0	0	0	0	0	0	0	Not Available	Not Available	Not Applicable	No	No	No	No
012000019	0	0	0	0	0	0	0	0	0	0	Not Available	Not Available	Not Applicable	No	No	No	No

																			Flood	d Risk				
FMS ID	FMS Name	Description	Associated Goals (ID)	Counties	HUC10s	Watersheds	Strategy Type	Strategy Area (sqmi)	Flood Risk Type (Riverine, Coastal, Urban, Playa Other)	Sponsor	Entities with Oversight	Emergency Need (Y/N)	Estimated Total Strategy Cost (\$)	Potential Funding Sources and Amount	Area in 100yr (1% annual chance) Floodplain		% Estimated number of structures at 100yr flood risk	Residential structures at flood risk	Estimated Population at flood risk	Critical facilities at flood risk (#)	Number of low water crossings at flood risk (#)			F Estimated active farm & ranch land at flood risk (acres)
012000020	Vega NFIP Involvement	Application to NFIP or adop equivalent stand	ot 01000009, 01000010	Oldham	1109010501, 1112010202	Lake Meredith, Palo Duro	Regulatory and Guidance	1.1	Riverine	Vega	Oldham, Panhandle Regional Planning Commission, Red River Authority of Texas, Llano Estacado Water District, Vega	No	\$100,000	None	0.00	0.00	0	0	0	0	0	0	0	0.28
012000021	McLean NFIP Involvement	Application to NFIP or adop equivalent stand	ot 01000009, 01000010	Gray	1112030102, 1112030401	Upper North Fork Red, Elm Fork Red	Regulatory and Guidance	1.2	Riverine	McLean	Gray, Panhandle Regional Planning Commission, Red River Authority of Texas, McLean	No	\$100,000	None	0.07	0.02	24	16	38	1	0	0	2	1.97
012000022	Stinnett NFIP Involvement	Application to NFIP or adop equivalent stand	ot 01000009, 01000010	Hutchinson	1109010601	Middle Canadian- Spring	Regulatory and Guidance	2.0	Riverine	Stinnett	Hutchinson, Panhandle Regional Planning Commission, Red River Authority of Texas, Stinnett	No	\$100,000	None	0.10	0.03	67	0	37	0	1	1	3	1.68
012000023	Sanford NFIP Involvement	Application to NFIP or adop equivalent stand	ot 01000009, 01000010	Hutchinson	1109010601	Middle Canadian- Spring	Regulatory and Guidance	0.2	Riverine	Sanford	Hutchinson, Panhandle Regional Planning Commission, Red River Authority of Texas, Sanford	No	\$100,000	None	0.00	0.00	0	o	o	0	o	0	0	2.71
012000024	Follett NFIP Involvement	Application to NFIP or adop equivalent stand	ot 01000009, 01000010	Lipscomb	1110020302, 1110020304	Lower Wolf	Regulatory and Guidance	1.0	Riverine	Follett	Lipscomb, Panhandle Regional Planning Commission, Red River Authority of Texas, Follett	No	\$100,000	None	0.05	0.01	1	0	1	0	0	0	0	1.49
012000025	Perryton NFIP Involvement	Application to NFIP or adop equivalent stand	ot 01000009, 01000010	Ochiltree	1110020102, 1110020103	Lower Beaver	Regulatory and Guidance	4.4	Riverine and Playa	Perryton	Ochiltree, Panhandle Regional Planning Commission, Perryton	No	\$100,000	None	0.43	0.40	304	145	193	0	0	0	7	18.13
012000026	Miami NFIP Involvement	Application to NFIP or adop equivalent stand	ot 01000009, 01000010	Roberts	1109010606	Middle Canadian- Spring	Regulatory and Guidance	1.8	Riverine	Miami	Roberts, Panhandle Regional Planning Commission, Red River Authority of Texas, Miami	No	\$100,000	None	0.55	0.08	35	0	12	0	0	0	2	138.99
012000027	Skellytown NFIP Involvement	Application to NFIP or adop equivalent stand	ot 01000009, 01000010	Carson	1109010603	Middle Canadian- Spring	Regulatory and Guidance	0.5	None	Skellytown	Carson, Panhandle Regional Planning Commission, Red River Authority of Texas, Skellytown	No	\$100,000	None	0.00	0.00	0	0	0	0	0	0	0	0.00
012000028	Claude NFIP Involvement	Application to NFIP or adop equivalent stand	ot 01000009, 01000010	Armstrong	1112010305	Upper Prairie Dog Town Fork Red	Regulatory and Guidance	1.7	Riverine and Playa	Claude	Armstrong, Panhandle Regional Planning Commission, Red River Authority of Texas, Claude	No	\$100,000	None	0.01	0.00	0	0	0	0	0	0	0	0.00
012000029	Matador NFIP Involvement	Application to NFIP or adop equivalent stand	ot 01000009, 01000010	Motley	1113010404	Middle Pease	Regulatory and Guidance	1.4	Riverine	Matador	Motley, South Plains Association of Governments, Red River Authority of Texas, Matador Water District, Matador	No	\$100,000	None	0.11	0.02	8	0	8	0	0	0	1	0.57
012000030	Cottle County NFIP Involvement	Application to NFIP or adop t equivalent stand	ot 01000009, 01000010	Cottle	1113010101, 1113010304, 1113010305, 1113010403, 1113010404, 1113010405, 1113010501, 1113020401, 1113020402	Groesbeck-Sandy, North Pease, Middle Pease, Pease, North Wichita	Regulatory and Guidance	899.7	Riverine and Playa	Cottle	Cottle, Nortex Regional Planning Commission, Panhandle Regional Planning Commission, Red River Authority of Texas, Greenbelt Municipal & Industrial Water Authority, Paducah	No	\$100,000	None	122.02	19.33	7	1	0	0	5	5	33	71,380.67
012000031	Hardeman Count NFIP Involvement		ot 01000009, 01000010	Hardeman	1112010505, 1113010101, 1113010102, 1113010104, 1113010106, 1113010501, 1113010502	Lower Prairie Dog Town Fork Red, Groesbeck- Sandy, Pease	Regulatory and Guidance	695.6	Riverine and Playa	Hardeman	Hardeman, Nortex Regional Planning Commission, Red River Authority of Texas, Greenbelt Municipal & Industrial Water Authority, Chillicothe, Quanah	No	\$100,000	None	97.32	19.06	43	3	64	0	6	6	54	59,006.80
012000032	Knox County NFIF Involvement	P Application to NFIP or adop equivalent stand	ot 01000009, 01000010	Knox	1113020402, 1113020403, 1113020502, 1113020601		Regulatory and Guidance	421.0	Riverine and Playa	Knox	Knox, Nortex Regional Planning Commission, South Plains Association of Governments, West Central Texas Council of Governments, Red River Authority of Texas, Brazos River Authority, Knox County WCID 1		\$100,000	None	70.63	12.98	7	0	1	0	0	0	5	42,191.00
012000033	Carson County NFIP Involvement		ot 01000009, 01000010	Carson	1109010504, 1109010507, 1109010601, 1109010602, 1109010603, 1109010606, 1112010305, 1112020101, 1112030101, 1112030102, 1112030103	Lake Meredith, Middle Canadian-Spring, Upper Prairie Dog Town Fork Red, Upper Salt Fork Red, Upper North Fork Red	Regulatory and Guidance	925.2	Riverine and Playa	Carson	Carson, Panhandle Regional Planning Commission, Red River Authority of Texas, Palo Duro River Authority, White Deer, Skellytown, Panhandle, Groom	No	\$100,000	None	85.96	19.45	87	43	190	4	10	12	36	43,317.90
012000034	Hemphill County NFIP Involvement		ot 01000009, 01000010	Hemphill	1109010606, 1109010607, 1109010608, 1109020101, 1110020301, 1112030202, 1113030101, 1113030102	Middle Canadian- Spring, Lower Canadian Deer, Lower Wolf, Middle North Fork Red, Washita Headwaters	Guidance	914.0	Riverine and Playa	Hemphill	Hemphill, Panhandle Regional Planning Commission, Red River Authority of Texas, Canadian	No	\$100,000	None	136.28	23.44	101	0	76	0	6	6	30	77,405.32
012000035	Roberts County NFIP Involvement		ot 01000009, 01000010	Roberts	1109010603, 1109010604, 1109010605, 1109010606, 1109010607, 1112030202, 1113030101	Middle Canadian- Spring, Middle North Fork Red, Washita Headwaters	Regulatory and Guidance	925.4	Riverine and Playa	Roberts	Roberts, Panhandle Regional Planning Commission, Red River Authority of Texas, Roberts County FWSD 1, Miami	No	\$100,000	None	150.53	21.83	90	1	15	2	5	5	21	91,030.60
012000036	Hutchinson County NFIP Involvement	Application to NFIP or adop equivalent stand	ot 01000009, 01000010	Hutchinson	1109010506, 1109010507, 1109010601, 1109010602, 1109010603, 1109010602, 1110010401, 1110010402, 1110010403, 1110020201			896.9	Riverine and Playa	Hutchinson	Hutchinson, Panhandle Regional Planning Commission, Red River Authority of Texas, Canadian River Municipal Water Authority, Palo Duro River Authority, Borger, Fritch, Sanford, Stinnett	No	\$100,000	None	121.44	27.93	428	0	552	2	10	10	30	70,011.99

1						Reductio	n in Flood Risk									
	100yr (1% annual chance) Flood	from 100yr (1% annual chance)	Number of structures removed from 500yr (0.2% annual chance)	from 100yr (1% annual chance)	from 100yr (1% annual chance)	from 100yr (1% annual	Number of low water crossings removed from 100yr (1% annual	Estimated reduction in road closure occurrences		Estimated active farm & ranch land removed from 100yr flood risk	Estimated reduction in fatalities (available)	if Estimated reduction in injuries (if available)	Cost/ Structure Removed	Consideration of Nature- based Solution (Y/N)	Y/N) Negative Impact Mitigation (Y/N)	Water Supply Benefit (Y/N)
012000020	risk 0	Flood risk	Flood risk 0	Flood risk	Flood risk 0	chance) Flood risk (#)	chance) Flood risk (#) 0	0	(Miles) 0	(acres) 0	Not Available	Not Available	Not Applicable	No No	No	No
012000021	0	0	0	0	0	0	0	0	0	0	Not Available	Not Available	Not Applicable	No No	No	No
012000022	0	0	0	0	0	0	0	0	0	0	Not Available	Not Available	Not Applicable	No No	No	No
012000023	0	0	0	0	0	0	0	0	0	0	Not Available	Not Available	Not Applicable	No No	No	No
012000024	0	0	0	0	0	0	0	0	0	0	Not Available	Not Available	Not Applicable	No No	No	No
012000025	0	0	0	0	0	0	0	0	0	0	Not Available	Not Available	Not Applicable	No No	No	No
012000026	0	0	0	0	0	0	0	0	0	0	Not Available	Not Available	Not Applicable	No No	No	No
012000027	0	0	0	0	0	0	0	0	0	0	Not Available	Not Available	Not Applicable	No No	No	No
012000028	0	0	0	0	0	0	0	0	0	O	Not Available	Not Available	Not Applicable	No No	No	No
012000029	0	0	0	0	0	0	0	0	0	0	Not Available	Not Available	Not Applicable	No No	No	No
012000030	0	0	0	٥	O	0	0	0	0	0	Not Available	Not Available	Not Applicable	No No	No	No
012000031	0	0	0	0	0	0	0	0	0	0	Not Available	Not Available	Not Applicable	No No	No	No
012000032	0	0	0	0	0	0	0	0	0	0	Not Available	Not Available	Not Applicable	No No	No	No
012000033	0	0	0	٥	٥	0	0	0	0	O	Not Available	Not Available	Not Applicable	No No	No	No
012000034	0	0	0	0	0	0	0	0	0	0	Not Available	Not Available	Not Applicable	No No	No	No
012000035	0	0	0	0	0	0	0	0	0	0	Not Available	Not Available	Not Applicable	No No	No	No
012000036	0	0	0	0	0	0	0	0	0	0	Not Available	Not Available	Not Applicable	No No	No	No

																			Flood	Risk	1	1		
FMS ID	FMS Name	Description	Associated Goals (ID)	Counties	HUC10s	Watersheds	Strategy Type	Strategy Area (sqmi)	Flood Risk Type (Riverine, Coastal, Urban, Playa Other)	Sponsor	Entities with Oversight	Emergency Need (Y/N)	Estimated Total Strategy Cost (\$)		annual chance)	Area in 500yr (0.2% annual chance)	structures at 100yr	Residential structures at flood risk	Estimated Population at flood risk	Critical facilities at flood risk (#)	Number of low water crossings at flood risk		roads at flood risk	Estimated active farm & ranch land at flood
012000037	Moore County NFIP Involvement	Application to join NFIP or adopt equivalent standards	01000009, 01000010	Moore	1109010502, 1109010503, 1109010505, 1109010506, 1109010507, 1110010401, 1110010402	Lake Meredith, Palo Duro	Regulatory and Guidance	911.5	Riverine and Playa	Moore	Moore, Panhandle Regional Planning Commission, Red River Authority of Texas, Palo Duro River Authority, Cactus, Dumas, Sunray, Fritch	No	\$100,000	None	Floodplain 75.04	Floodplain 19.64	flood risk 75	27	228	4	(#)	13	(Miles) 29	risk (acres) 38,661.18
012000038	Hartley County NFIP Involvement	Application to join NFIP or adopt equivalent standards	01000009, 01000010	Hartley	1109010101, 1109010102, 1109010106, 1109010107, 1109010203, 1109010204, 1109010205, 1109010206, 1109010305, 1109010304, 1109010305, 1109010402, 1109010505, 1110010303, 1110010401, 1110010402	Middle Canadian- Trujillo, Punta de Agua, Rita Blanca, Carrizo, Lake Meredith, Coldwater & Palo Duro	Regulatory and Guidance	1,466.1	Riverine and Playa	Hartley	Hartley, Panhandle Regional Planning Commission, Red River Authority of Texas, Channing, Dalhart	No	\$100,000	None	148.17	49.84	111	65	209	5	61	63	83	91,162.87
012000039	Briscoe County NFIP Involvement	Application to join NFIP or adopt equivalent standards	01000009, 01000010	Briscoe	1112010303, 1112010304, 1112010306, 1112010405, 1112010406, 1112010501, 1113010301, 1113010302, 1113010303	Upper Prairie Dog Town Fork Red, Tule, Lower Prairie Dog Town Fork Red, North Pease	Regulatory and	901.4	Riverine and Playa	Briscoe	Briscoe, Panhandle Regional Planning Commission, Red River Authority of Texas, Mackenzie Municipal Water Authority, Greenbelt Municipal & Industrial Water Authority, Quitaque, Silverton	No	\$100,000	None	119.86	23.44	36	0	11	0	2	2	45	64,354.15
012000040	Donley County NFIP Involvement	Application to join NFIP or adopt equivalent standards	01000009, 01000010	Donley	1112010304, 1112010306, 1112010502, 1112010503, 1112010504, 1112020101, 1112020102, 1112020201, 1112030102, 1112030401	Upper Prairie Dog Town Fork Red, Lower Prairie Dog Town Fork Red, Upper Salt Fork Red, Lower Salt Fork Red, Upper North Fork Red, Elm Fork Red	Regulatory and Guidance	933.0	Riverine and Playa	Donley	Donley, Panhandle Regional Planning Commission, Red River Authority of Texas, Greenbelt Municipal & Industrial Water Authority, Hedley, Clarendon, Howardwick	No	\$100,000	None	127.68	19.07	219	18	525	2	9	9	46	76,552.17
012000041	Armstrong County NFIP Involvement		01000009, 01000010	Armstrong	1112010301, 1112010302, 1112010303, 1112010304, 1112010305, 1112010306, 1112020101, 1112030102	Upper Prairie Dog Town Fork Red, Upper Salt Fork Red, Upper North Fork Red		912.0	Riverine and Playa	Armstrong	Armstrong, Panhandle Regional Planning Commission, Red River Authority of Texas, Claude	No	\$100,000	None	108.48	17.44	24	0	3	o	14	27	25	56,990.49
012000042	Deaf Smith County NFIP Involvement	Application to join NFIP or adopt equivalent standards	01000009, 01000010	Deaf Smith	1109010103, 1109010104, 1109010105, 1109010107, 1112010102, 1112010104, 1112010105, 1112010106, 1112010203, 1112010202, 1112010203, 1112010403	Middle Canadian- Trujillo, Tierra Blanca, Palo Duro, Tule	Regulatory and Guidance	1,497.9	Riverine and Playa	Deaf Smith	Deaf Smith, Panhandle Regional Planning Commission, Red River Authority of Texas, Llano Estacado Water District, Deaf Smith County FWSD 1, Hereford	No	\$100,000	None	100.65	30.09	120	45	271	0	18	25	76	54,135.30
012000043	Wheeler County NFIP Involvement		01000009, 01000010	Wheeler	1112020201, 1112030102, 1112030201, 1112030202, 1112030203, 1112030401, 1113030101, 1113030102	Lower Salt Fork Red, Upper North Fork Red, Middle North Fork Red, Elm Fork Red, Washita Headwaters	Regulatory and Guidance	916.0	Riverine and Playa	Wheeler	Wheeler, Panhandle Regional Planning Commission, Red River Authority of Texas, Wheeler County Water Supply District, Greenbelt Municipal Sindustrial Water Authority, Mobeetie, Shamrock, Wheeler	No	\$100,000	None	115.18	21.97	191	71	154	4	4	4	65	70,021.96
012000044	Sherman County NFIP Involvement		01000009, 01000010	Sherman	1110010108, 1110010302, 1110010303, 1110010304, 1110010305, 1110010401, 1110010402, 1110010403	Upper Beaver, Coldwater, Palo Duro	Regulatory and Guidance	926.1	Riverine and Playa	Sherman	Sherman, Panhandle Regional Planning Commission, Red River Authority of Texas, Palo Duro River Authority, Cactus, Stratford, Texhoma	No	\$100,000	None	71.99	29.51	21	0	13	3	9	10	57	44,312.85
012000045	Dallam County NFIP Involvement	Application to join NFIP or adopt equivalent standards	01000009, 01000010	Dallam	1109010205, 1109010301, 1109010302, 1109010303, 1109010304, 1109010305, 1109010403, 1109010404, 1110010106, 1110010108, 1110010301, 1110010302, 1110010303, 1110010304, 1110010401	Punta de Agua, Rita Blanca, Carrizo, Upper Beaver, Coldwater, Palo Duro		1,510.5	Riverine and Playa	Dallam	Dallam, Panhandle Regional Planning Commission, Red River Authority of Texas, Dalhart, Texline	No	\$100,000	None	147.88	64.63	890	656	871	2	22	22	178	91,033.79
012000046	Lipscomb County NFIP Involvement		01000009, 01000010	Lipscomb	1109010607, 1109010608, 1109020101, 1110020102, 1110020103, 1110020104, 1110020106, 1110020202, 1110020203, 1110020301, 1110020302, 1110020304	Middle Canadian- Spring, Lower Canadian- Deer, Lower Beaver, Upper Wolf, Lower Wolf	Regulatory and Guidance	936.3	Riverine and Playa	Lipscomb	Lipscomb, Panhandle Regional Planning Commission, Red River Authority of Texas, Follett, Darrouzett, Higgins, Booker	No	\$100,000	None	105.73	16.56	100	9	33	0	6	6	20	66,275.21
012000047	Ochiltree County NFIP Involvement		01000009, 01000010	Ochiltree	1100210304 1109010604, 1109010605, 1109010607, 1110010205, 1110010405, 1110020101, 1110020102, 1110020103, 1110020105, 1110020201, 1110020202, 1110020203	Middle Canadian- Spring, Middle Beaver, Palo Duro, Lower Beaver, Upper Wolf	Regulatory and Guidance	922.5	Riverine and Playa	Ochiltree	Ochiltree, Panhandle Regional Planning Commission, Red River Authority of Texas, Palo Duro River Authority, Booker, Perryton	No	\$100,000	None	89.45	29.76	369	161	244	1	1	1	31	48,149.86
012000048	Region-Wide Turn Around/Don't Drown	Educate public on Turn Around/Don't Drown program	01000005, 01000006	-	-	-	Education and Outreach	34,626.1	Riverine and Playa	Panhandle Regiona Planning Commission	Il Panhandle Regional Planning Commission	No	\$100,000	None	4305.26	929.55	11,544	6,885	26,657	160	803	1,250	2,299	2,425,093.47
012000049	Region-Wide Public Awareness	Educate public on flood safety	01000005, 01000006	-	-	-	Education and Outreach	34,626.1	Riverine and Playa	Panhandle Regiona Planning Commission	Panhandle Regional Planning Commission	No	\$100,000	None	4305.26	929.55	11,544	6,885	26,657	160	803	1,250	2,299	2,425,093.47
012000050	City of Amarillo Update Stormwater Criter ia	recommendations	01000003, 01000004	Potter, Randall	1109010503, 1109010504, 1112010301, 1112030101	Lake Meredith, Upper Prairie Dog Town Fork Red, Upper North Fork Red		101.6	Riverine and Playa	Randall, Amarillo	Potter, Randall, Panhandle Regional Planning Commission, Red River Authority of Texas, Canadian River Municipal Water Authority, Amarillo	No	\$100,000	None	10.47	4.68	1,703	1,382	8,883	7	6	6	103	212.76

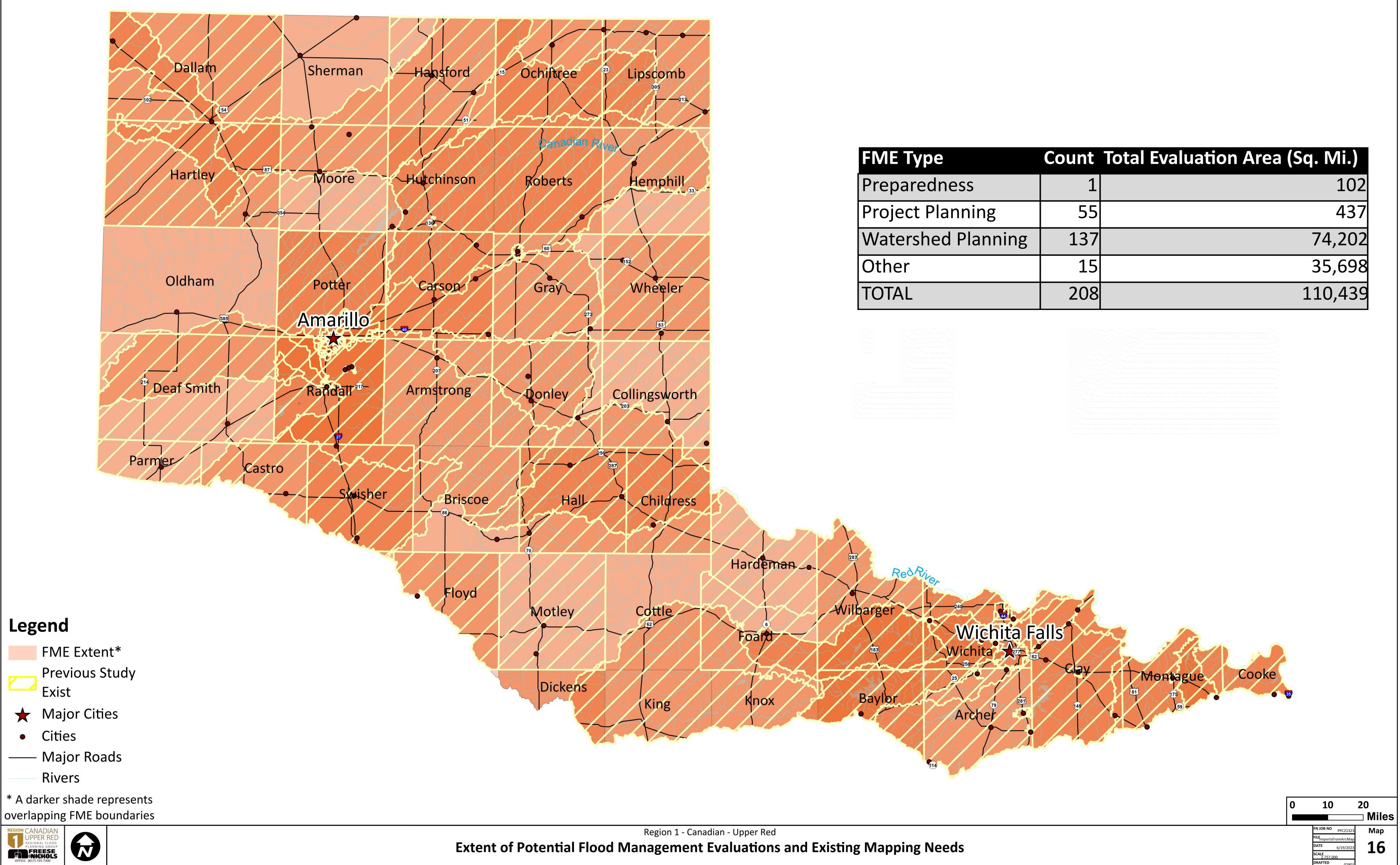
							on in Flood Risk							1			T
FMS ID	Number of structures with reduced 100yr (1% annual chance) Flood risk					Critical facilities removed		Estimated reduction in road closure occurrences	Estimated length of roads removed from 100yr flood risk (Miles)	Estimated active farm & ranch land removed from 100yr flood risk (acres)	Estimated reduction in fatalities (i available)	Estimated reduction in injuries (if available)	Cost/ Structure Removed	Consideration of Nature- based Solution (Y/N)	Negative Impact (Y/N)	legative Impact Mitigation (Y/N)	Water Supply Benefit (Y/N)
012000037	0	0	0	0	0	0	0	0	0	0	Not Available	Not Available	Not Applicable	No	No	No	No
012000038	0	0	0	0	0	0	0	0	0	O	Not Available	Not Available	Not Applicable	No	No	No	No
012000039	0	0	0	0	0	0	0	0	0	0	Not Available	Not Available	Not Applicable	No	No	No	No
012000040	0	0	0	0	0	0	0	0	0	0	Not Available	Not Available	Not Applicable	No	No	No	No
012000041	0	0	0	0	0	0	0	0	0	0	Not Available	Not Available	Not Applicable	No	No	No	No
012000042	0	0	0	0	0	0	0	0	0	0	Not Available	Not Available	Not Applicable	No	No	No	No
012000043	0	0	0	0	0	0	0	0	0	O	Not Available	Not Available	Not Applicable	No	No	No	No
012000044	0	0	0	0	0	0	0	0	0	O	Not Available	Not Available	Not Applicable	No	No	No	No
012000045	0	0	0	0	0	0	0	0	0	O	Not Available	Not Available	Not Applicable	No	No	No	No
012000046	0	0	0	0	0	0	0	0	0	0	Not Available	Not Available	Not Applicable	No	No	No	No
012000047	0	0	0	0	0	0	0	0	0	0	Not Available	Not Available	Not Applicable	No	No	No	No
012000048	0	0	0	0	0	0	0	0	0	0	Not Available	Not Available	Not Applicable	No	No	No	No
012000049	0	0	0	0	0	0	0	0	0	0	Not Available	Not Available	Not Applicable	No	No	No	No
012000050	0	0	0	0	0	0	0	0	0	0	Not Available	Not Available	Not Applicable	No	No	No	No

		1																	Flood	Risk				
FMS ID	FMS Name	Description	Associated Goals (ID)	Counties	HUC10s	Watersheds	Strategy Type	Strategy Area (sqmi)	Flood Risk Type (Riverine, Coastal, Urban, Playa Other)	Sponsor	Entities with Oversight	Emergency Need (Y/N)	Estimated Total Strategy Cost (\$)	Potential Funding Sources and Amount		Area in 500yr (0.2% annual chance)	Estimated number of structures at 100yr	Residential structures	Estimated Population		Number of low water crossings at flood risk	Estimated number of		f Estimated active farm & ranch land at flood
012000051	City of Amarillo Develop Criteria for Playa Development	Address sustainable playa development; establish modelling standard	01000003, 01000004	Potter, Randall	1109010503, 1109010504, 1112010301, 1112030101	Lake Meredith, Upper Prairie Dog Town Fork Red, Upper North Fork Red		101.6	Riverine and Playa	Randall, Amarillo	Potter, Randall, Panhandle Regional Planning Commission, Red River Authority of Texas, Canadian River Municipal Water Authority, Amarillo	No	\$100,000	None	Floodplain	Floodplain 4.68	flood risk 1,703	at flood risk	at flood risk 8,883	flood risk (#) 7	(#)	road closures (#)	(Miles) 103	risk (acres)
012000052	City of Amarillo Gages for Playas	Install gages on playa lakes	01000001, 01000002	Potter, Randall	1109010503, 1109010504, 1112010301, 1112030101	Lake Meredith, Upper Prairie Dog Town Fork Red, Upper North Fork Red	Flood Measurement and Warning	101.6	Riverine and Playa	Randall, Amarillo	Potter, Randall, Panhandle Regional Planning Commission, Red River Authority of Texas, Canadian River Municipal Water Authority, Amarillo	No	\$250,000	None	10.47	4.68	1,703	1,382	8,883	7	6	6	103	212.76
012000053	City of Amarillo Flood Warning System	Implement flood warning system in the north side of town	01000005, 01000006	Potter, Randall	1109010503, 1109010504, 1112010301, 1112030101	Lake Meredith, Upper Prairie Dog Town Fork Red, Upper North Fork Red	Flood Measurement and Warning	101.6	Riverine and Playa	Randall, Amarillo	Potter, Randall, Panhandle Regional Planning Commission, Red River Authority of Texas, Canadian River Municipal Water Authority, Amarillo	No	\$250,000	None	10.47	4.68	1,703	1,382	8,883	7	6	6	103	212.76
012000054	City of Canyon Establish Stormwater Utility Fee	Perform stormwater utility rate evaluation and implement a stormwater utility fee to create a dedicated funding source for stormwater projects and storm sewer maintenance	01000011, 01000012	Randall	1112010106, 1112010203, 1112010301	Tierra Blanca, Palo Duro, Upper Prairie Dog Town Fork Red	Regulatory and Guidance	7.1	Riverine and Playa	Randall, Canyon	Randall, Panhandle Regional Planning Commission, Red River Authority of Texas, Canyon	No	\$200,000	None	1.10	0.23	206	193	636	0	7	7	15	150.26
012000055	City of Canyon Acquire, Buyout, and Flood- Proofing Program		01000003, 01000004	Randall	1112010106, 1112010203, 1112010301	Tierra Blanca, Palo Duro, Upper Prairie Dog Town Fork Red	Property Acquisition and Structural Elevation	7.1	Riverine and Playa	Randall, Canyon	Randall, Panhandle Regional Planning Commission, Red River Authority of Texas, Canyon	No	\$6,000,000	None	1.10	0.23	206	193	636	0	7	7	15	150.26
012000056	City of Canyon Flood Warning Gages	Install flood warning gages to protect Canyon citizens and downstream communities	01000005, 01000006	Randall	1112010106, 1112010203, 1112010301	Tierra Blanca, Palo Duro, Upper Prairie Dog Town Fork Red	Flood Measurement and Warning	7.1	Riverine and Playa	Randall, Canyon	Randall, Panhandle Regional Planning Commission, Red River Authority of Texas, Canyon	No	\$250,000	None	1.10	0.23	206	193	636	0	7	7	15	150.26
012000057	City of Canyon Stream and Culvert Maintenance	Perform stream and culvert maintenance	01000005, 01000006	Randall	1112010106, 1112010203, 1112010301	Tierra Blanca, Palo Duro, Upper Prairie Dog Town Fork Red	Other	7.1	Riverine and Playa	Randall, Canyon	Randall, Panhandle Regional Planning Commission, Red River Authority of Texas, Canyon	No	\$100,000	None	1.10	0.23	206	193	636	0	7	7	15	150.26
012000058	City of Canyon Floodplain Regulation and Higher Standards (CRS)	Evaluate existing ordinances and development criteria and update as necessary to implement protective floodplain management standards and consider CRS participation	01000009, 01000010	Randall	1112010106, 1112010203, 1112010301	Tierra Blanca, Palo Duro, Upper Prairie Dog Town Fork Red	Regulatory and Guidance	7.1	Riverine and Playa	Randall, Canyon	Randall, Panhandle Regional Planning Commission, Red River Authority of Texas, Canyon	No	\$100,000	None	1.10	0.23	206	193	636	0	7	7	15	150.26
012000059	City of Canyon Installation of LWC Gates on Flood-Prone Roadways	Barrier installation keeps the public from entering high- water areas during flooding events.	01000005, 01000006	Randall	1112010106, 1112010203, 1112010301	Tierra Blanca, Palo Duro, Upper Prairie Dog Town Fork Red	Infrastructure Projects	7.1	Riverine and Playa	Randall, Canyon	Randall, Panhandle Regional Planning Commission, Red River Authority of Texas, Canyon	No	\$1,000,000	None	1.10	0.23	206	193	636	0	7	7	15	150.26
012000060	Wichita County Ordinance Development	Update subdivision	01000001, 01000002	Wichita	1113010201, 1113010202, 1113010203, 1113020602, 1113020603, 1113020604, 1113020605, 1113020704, 1113020905	Blue-China, Wichita, Southern Beaver & Little Wichita	Regulatory and Guidance	617.3	Riverine and Playa	Wichita	Clay, Wichita, Wilbarger, Baylor, Archer, Nortex Regional Planning Commission, Red River Authority of Texas, Archer County MuD J, Wichita County Water Improvement District 2, Burkburnett, Electra, Piesaant Valley, Iowa Park, Wichita Falls, Cashion Community, Lakeside City	No	\$100,000	None	116.16	30.19	3,986	2,926	10,515	72	174	267	193	49,700.41
012000062	Channing NFIP Involvement	Application to join NFIP or adopt equivalent standards	01000009, 01000010	Hartley	1109010501, 1109010207	Lake Meredith, Punta de Agua	Regulatory and Guidance	1.0	Riverine	Channing	Channing, Hartley, Panhandle Regional Planning Commission, Red River Authority of Texas	No	\$100,000	None	0.00	0.00	0	0	0	0	0	0	0	0.22
012000063	Region-Wide Initiative to Increase Communities with Dedicated Funding Sources for Operations & Maintenance of Storm Drainage System	communities looking to developing funding sources for drainage	01000011, 01000012	-	-	-	Regulatory and Guidance	34,626.1	Riverine and Playa	Panhandle Regiona Planning Commission	Panhandle Regional Planning Commission	No	\$100,000	None	4305.26	929.55	11,544	6,885	26,657	160	803	1,250	2,299	2,425,093.47

						Reductio	on in Flood Risk									
FMS ID	Number of structures with reduced 100yr (1% annual chance) Flood	from 100yr (1% annual chance)		from 100yr (1% annual chance)		Critical facilities removed from 100yr (1% annual	Number of low water crossings removed from 100yr (1% annual	Estimated reduction in road closure occurrences		Estimated active farm & ranch land removed from 100yr flood risk	Estimated reduction in fatalities (if available)	Estimated reduction in injuries (if available)	Cost/ Structure Removed	Consideration of Nature- based Solution (Y/N)	Impact (Y/N) Negative Impact Mitigation (Y/N)	Water Supply Benefit (Y/N)
	risk	Flood risk	Flood risk	Flood risk	Flood risk	chance) Flood risk (#)	chance) Flood risk (#)	closure occurrences	(Miles)	(acres)	available)	(if available)				
012000051	0	0	0	0	0	0	0	0	0	0	Not Available	Not Available	Not Applicable	No	No No	No
012000052	0	0	0	0	0	0	0	0	0	0	Not Available	Not Available	Not Applicable	No	No No	No
012000053	0	0	0	0	0	0	0	0	0	0	Not Available	Not Available	Not Applicable	No	No No	No
012000054	0	0	0	0	0	0	0	0	0	0	Not Available	Not Available	Not Applicable	No	No No	No
012000055	0	24	0	24	72	0	0	0	0	0	Not Available	Not Available	\$250,000	No	No No	No
012000056	0	0	0	0	0	0	0	0	0	0	Not Available	Not Available	Not Applicable	No	No No	No
012000057	0	0	0	0	0	0	0	0	0	0	Not Available	Not Available	Not Applicable	No	No No	No
012000058	0	0	O	o	O	O	O	o	0	0	Not Available	Not Available	Not Applicable	No	No No	No
012000059	0	0	0	0	0	0	0	0	0	0	Not Available	Not Available	Not Applicable	No	No No	No
012000060	0	0	0	0	0	0	0	0	0	٥	Not Available	Not Available	Not Applicable	No	No No	No
012000062	0	0	0	0	0	0	0	0	0	0	Not Available	Not Available	Not Applicable	No	No No	No
012000063	0	0	0	0	0	0	0	0	0	0	Not Available	Not Available	Not Applicable	No	No No	No

Appendix D-4 | D-4.1

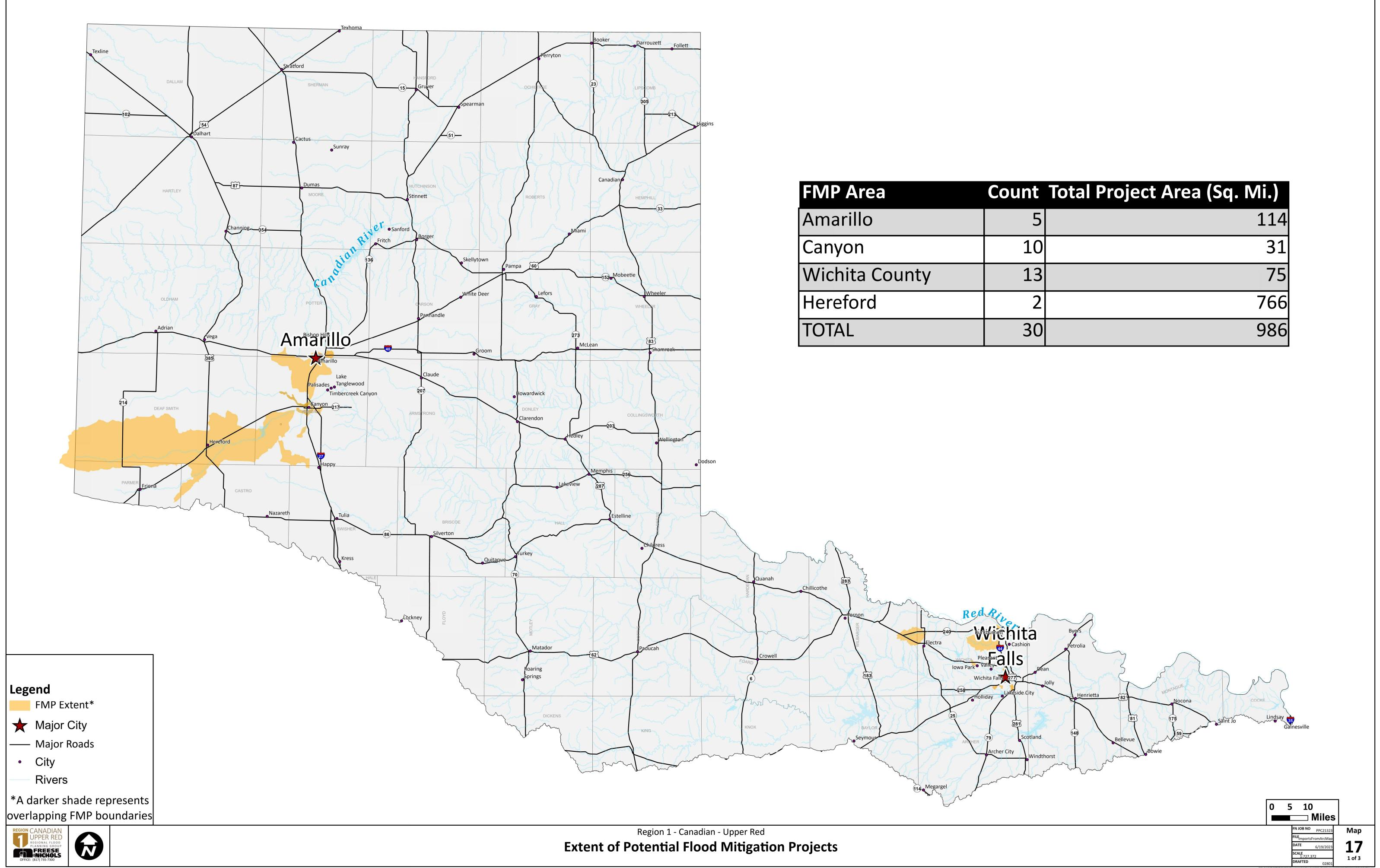
Map 16 – Extent of Potential Flood Management Evaluations and Existing Mapping Needs



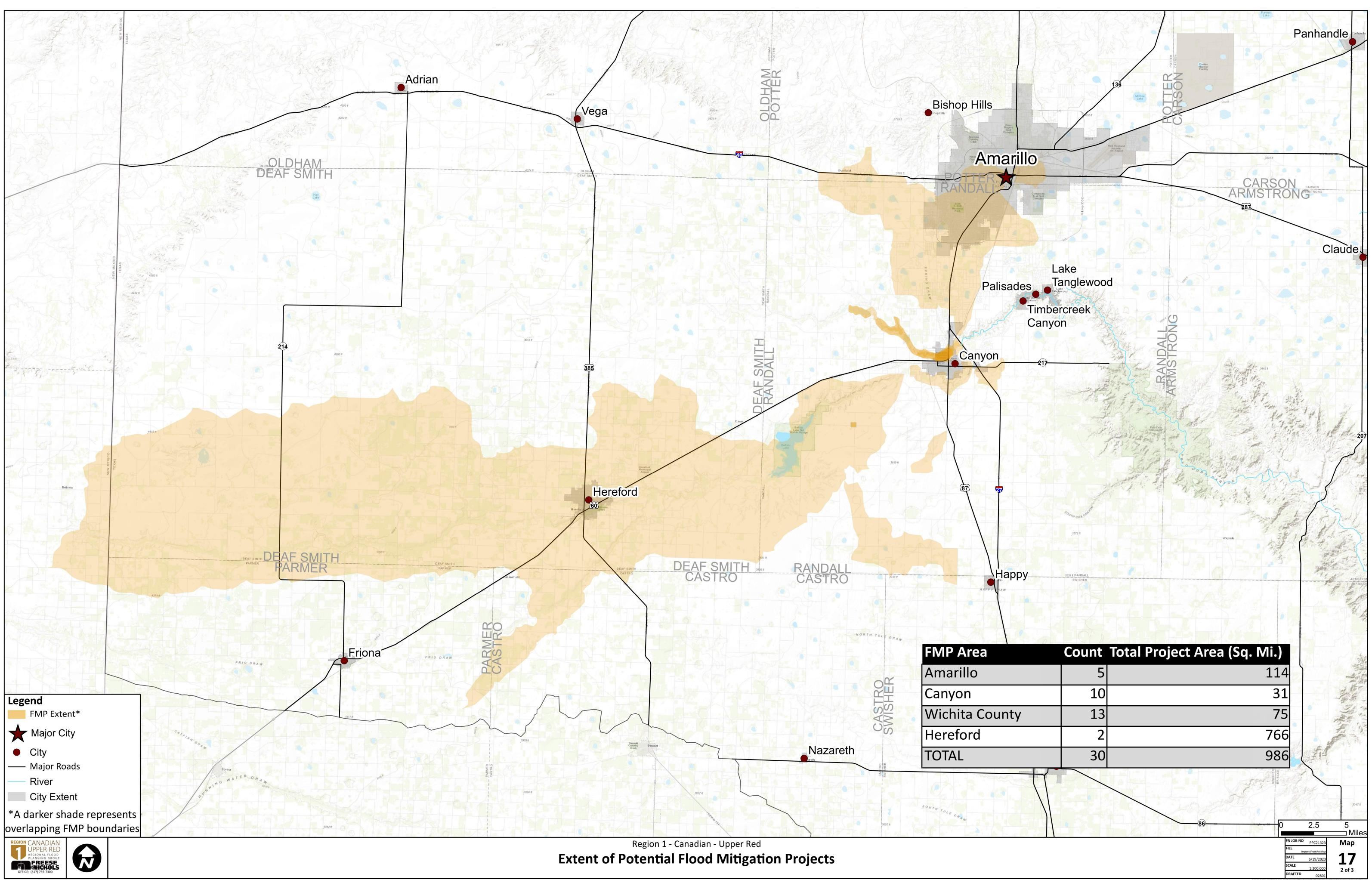
Count	Total Evaluation Area (Sq. Mi.)
1	102
55	437
137	74,202
15	35 <i>,</i> 698
208	110,439

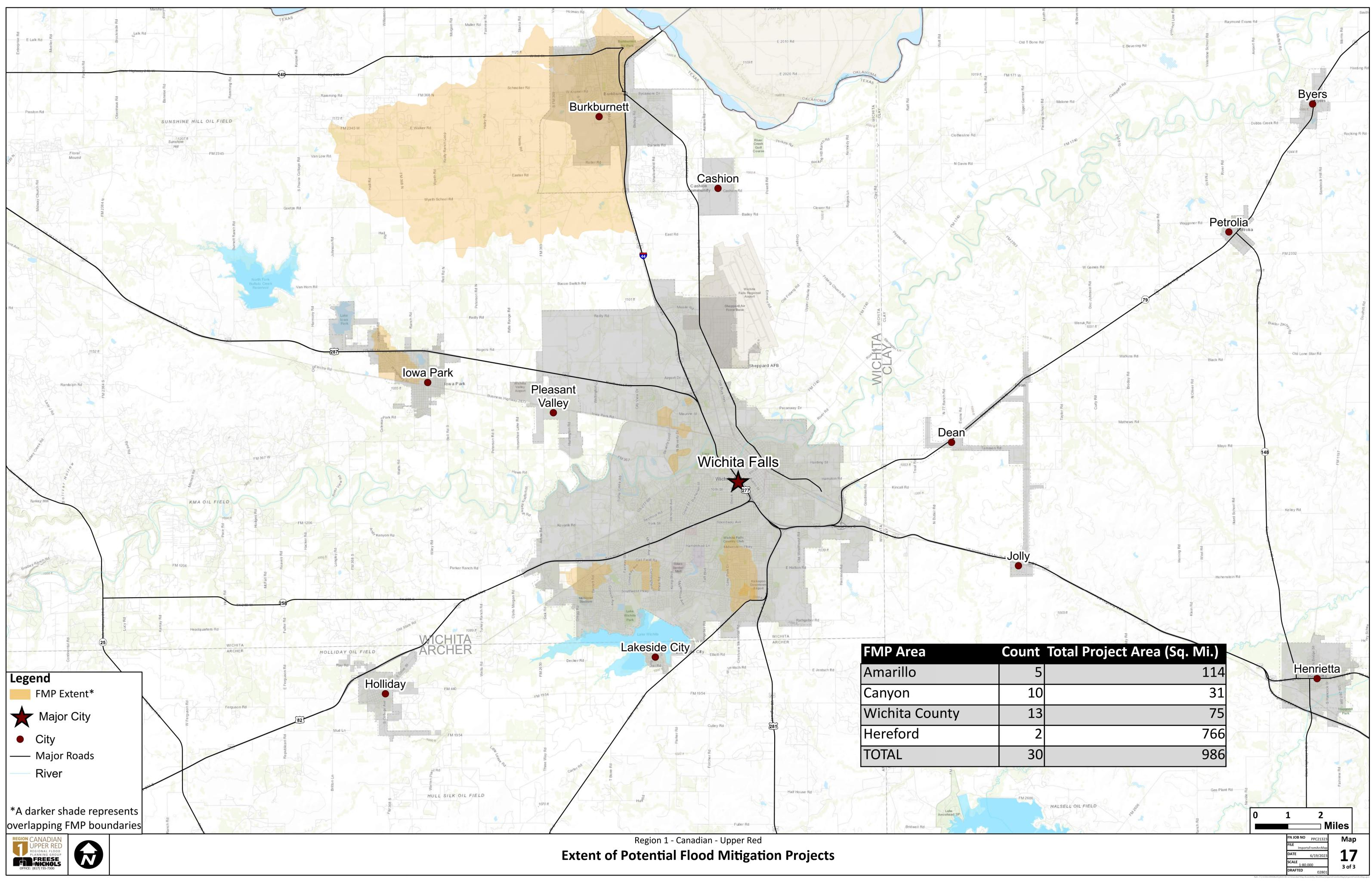
Appendix D-4 | D-4.2

Map 17 – Extent of Potential Flood Mitigation Projects



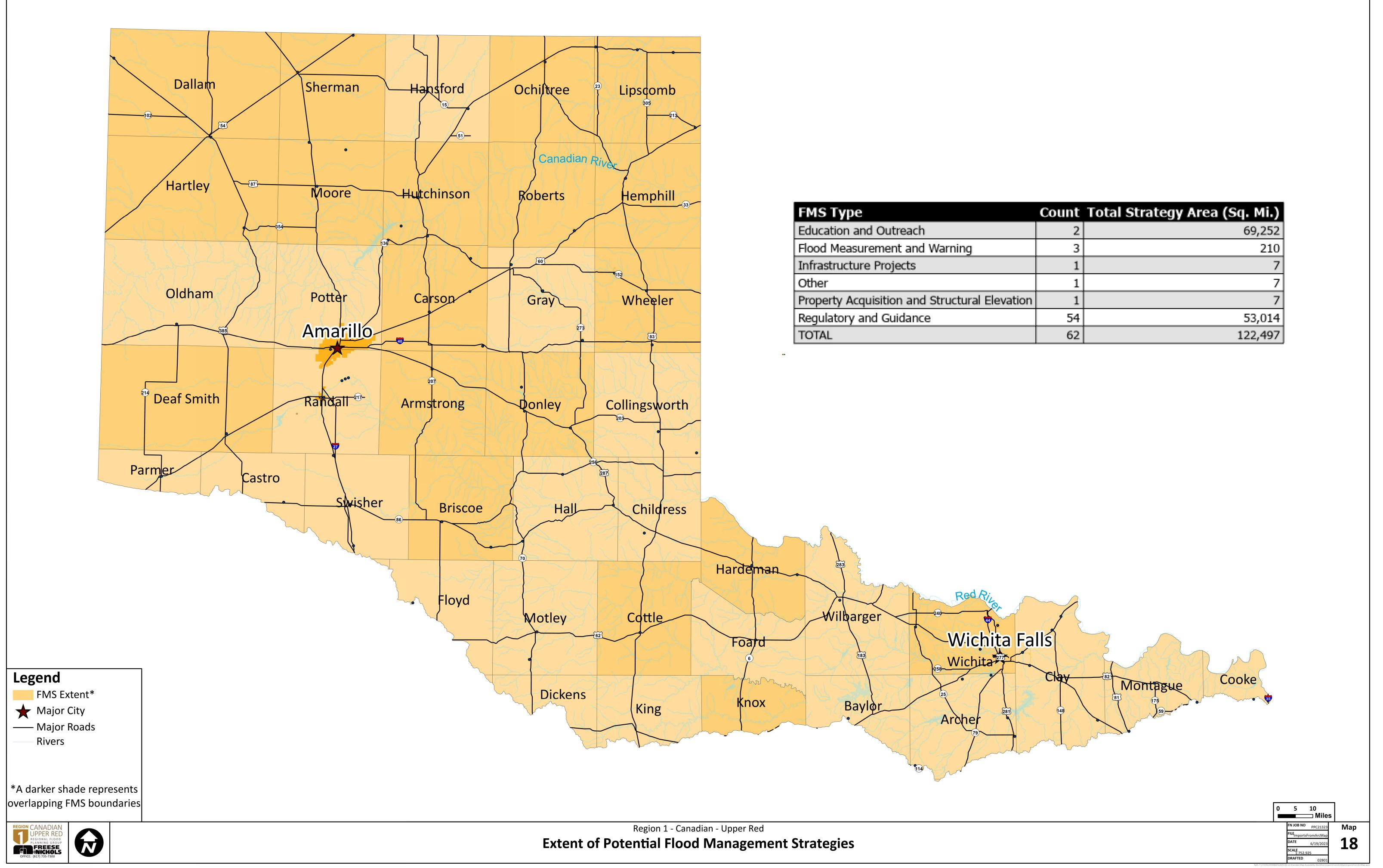
nt	Total Project Area (Sq. Mi.)
5	114
10	31
13	75
2	766
30	986





Appendix D-4 | D-4.3

Map 18 – Extent of Potential Flood Management Strategies



	Count	Total Strategy Area (Sq. Mi.)
	2	69,252
	3	210
	1	7
	1	7
ion	1	7
	54	53,014
	62	122,497